

DRAFT Stockyards Survey Forms

January 28, 2016





TARRANT COUNTY
HISTORICAL SOCIETY
AGGIE PATE & CAPPER FOUNDATION



Abstract: Historic Resource Survey for the Fort Worth Stock Yards

Historic preservation consultant Kip Wright began an intensive level architectural and historical survey of the Fort Worth Stock Yards area in August 2015. The project was initiated and contracted by Historic Fort Worth, Inc. Funding for the project has been provided by Historic Fort Worth, the National Trust for Historic Preservation, the Texas Historic Foundation, and the City of Fort Worth. Steps to complete the project include (1) identifying the project survey area, in coordination with Historic Fort Worth staff, (2) consulting previous survey work, including the 1975 nomination of the Fort Worth Stockyards to the National Register of Historic Places and the 1988 Tarrant County Historic Resources Survey, (3) photographing and completing a survey form for all properties within the survey area, (4) delineating a potential historic district boundary, (5) conducting archival research, and (6) publishing of survey report. Survey results will be useful in identifying existing historic properties in the vicinity of the Stock Yards, revising the boundaries of the existing National Register district, serving as a data source for the designation of a local historic district, and planning efforts for the future of Fort Worth's historic resources.

The survey was completed in November 2015 and documented 98 properties. The boundary of the proposed Fort Worth Stock Yards Historic District contains 88 of these properties. Of the buildings in the district, 69 are considered historic properties contributing to the district, and 19 buildings were identified as non-contributing. Included in the 69 contributing buildings are 47 historic properties that were previously documented in the Tarrant County Historic Resources Survey. Several additional buildings have been included in the new, proposed boundary because these buildings were not old enough to be included in the National Register Historic District in 1975. In 1975 only buildings built in 1925 or earlier were included. The new historic district includes buildings built after 1925.

It is important to note that extant buildings located in the industrial area of the Swift Plant are not included in this building count but are included in the proposed historic district boundary. Access to the Swift buildings for survey documentation has yet to be granted by the current property owners. It is essential that the Swift Plant, as well as extant pens, scale houses, loading ramps, and livestock runways, be included in the proposed historic district. These industrial facilities, for the processing of livestock, are the very reason for the existence of this historic district and are vital to the area's uniqueness as a potential National Historic Landmark. Without these industrial facilities, the Stock Yards commercial area loses its historic context and is comparable to any downtown commercial area in the United States: it is the stock yards district without the stock yards. The exclusion of the slaughter house and stock yard areas would be a detriment to the authenticity of the new Fort Worth Stock Yards Historic District.

The proposed boundary of the historic district was drawn, primarily, along property lines. The intent was to include all contributing buildings and features in the Stock Yards area while minimizing the number of non-contributing buildings included in the boundary. The survey area is bounded by 22nd Street on the south, 27th Street on the north, Clinton Street on the west, and the railroad on the east side of the Stock Yards. The proposed district, which contains N. Main Street and Exchange Street as its

main axes, is smaller than the National Register Historic District designated in 1975 due to the extensive loss of stock yards pens over the last 40 years. The property types in the district are primarily commercial, but agricultural, institutional, organizational, and residential properties are also included.

The new district is eligible locally because of its significance to the history of Fort Worth, but it is also eligible on a state and national level. In his book *Imperial Texas: An Interpretive Essay in Cultural Geography* (Austin: University of Texas Press, 1969), D. W. Meinig identifies the Stock Yard's statewide significance as "the Swift and Armour packing plants in Fort Worth marked the direct entry of major national firms lured by local Texas raw materials" (p. 81). He writes that the Stock Yards was an important addition to the Texas economy and "indicative of the general direction of Texas development in the twentieth century" (p. 79). The area is significant on the national level as a major meat producer for the United State through the 1950s. It was a vital shipping point for mules during the First World War and the site of important scientific research for the U.S. livestock industry. Because of its uniqueness, the Stock Yards historic district is potentially eligible for National Register of Historic Places as a National Historic Landmark.

This project will not be finished until July 2016, although the survey phase of the project is complete, historic properties have been identified, and a historic district boundary has been proposed. The project will also include a survey report. The survey report will contain project objectives, research design, a description of the project area, definition of survey methodology, a building inventory with property types, the historic context of the proposed district, a map of the proposed district, and bibliography. The survey, assessment, and recommendations will be completed and finalized following the coordination of all findings with City of Fort Worth historic preservation staff and the Texas Historical Commission.

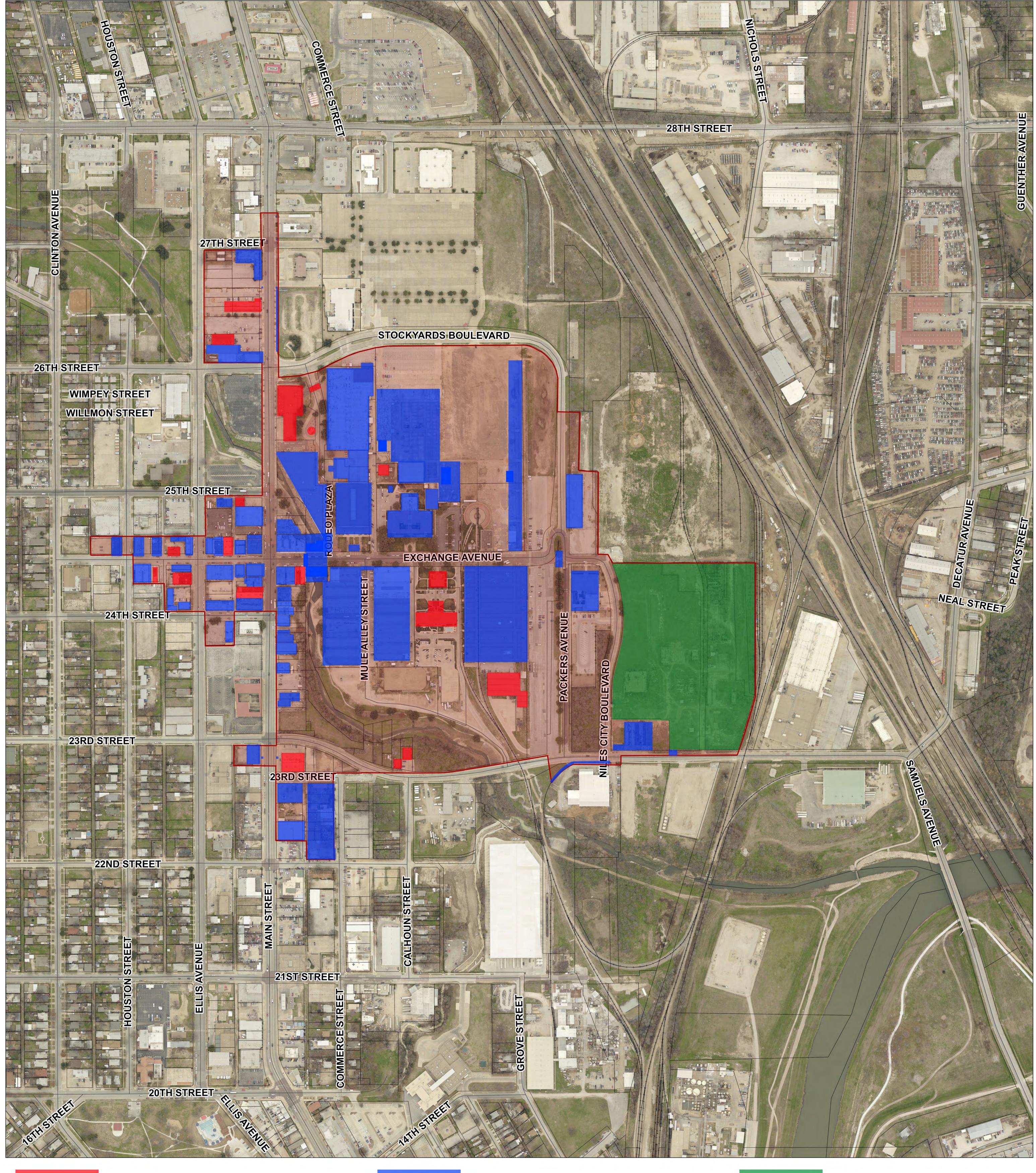
Fort Worth Stockyards Local Historic District









TARRANT COUNTY
HISTORICAL SOCIETY
AGGIE PATE & CAPPER FOUNDATION



Indicates Non-Contributing properties within the Stockyards Local Historic District



Indicates Contributing properties within the Stockyards Local Historic District



Indicates properties where evaluation was not possible. However, it is likely contributing structures can be found in this location.

COPYRIGHT 2015 CITY OF FORT WORTH UNAUTHORIZED REPRODUCTION IS A VIOLATION OF APPLICABLE LAWS. THIS DATA IS TO BE USED FOR A GRAPHICAL REPRESENTATION ONLY. THE ACCURACY IS NOT TO BE TAKEN / USED AS DATA PRODUCED FOR ENGINEERING PURPOSES OR BY A REGISTERED PROFESSIONAL LAND SURVEYOR. THE CITY OF FORT WORTH ASSUMES NO RESPONSIBILITY FOR THE ACCURACY OF SAID DATA.


0	450	900	1,800 Fee
1	1 1 1		

- 1. 500 NE 23RD Street
- 2. 111 NW 24TH Street
- 3. 208 NW 24TH Street
- 4. 115-117-121 NW 25TH Street
- 5. Armor Plant Building
- 6. Armour-Swift Staircase
- 7. 2100 Block N. Commerce Street
- 8. 2201 N. Commerce Street
- 9. 2445 N. Commerce Street
- 10. 2500 Block N. Commerce Street
- 11. 2501 N. Commerce Street
- 12. 2520 N. Commerce Street
- 13. Scales, N. Commerce Street
- 14. 100 E. Exchange Avenue
- 15. 101-109 E. Exchange Avenue
- 16. 104-106 E. Exchange Avenue
- 17. 110 E. Exchange Avenue
- 18. 112 E. Exchange Avenue
- 19. 115-119 E. Exchange Avenue
- 20. 118-120 E. Exchange Avenue
- 21. 122-124 E. Exchange Avenue
- 22. 123 E. Exchange Avenue
- 23. 123A E. Exchange Avenue
- 24. 130 E. Exchange Avenue
- 25. 131 E. Exchange Avenue
- 26. 131A E. Exchange Avenue
- 27. 131B E. Exchange Avenue
- 28. 132 E. Exchange Avenue
- 29. 200 Block E. Exchange Avenue (N)
- 30. 200 Block E. Exchange Avenue (S)
- 31. 201 E. Exchange Avenue
- 32. 600 E. Exchange Avenue
- 33. 101-117 W. Exchange Avenue
- 34. 108-112 W. Exchange Avenue
- 35. 109-111 W. Exchange Avenue
- 36. 114 W. Exchange Avenue
- 37. 115-125 W. Exchange Avenue
- 38. 120 W. Exchange Avenue
- 39. 124 W. Exchange Avenue
- 40. 200 W. Exchange Avenue
- 41. 204 W. Exchange Avenue
- 42. 204A W. Exchange Avenue

- 43. 204B W. Exchange Avenue
- 44. 212 W. Exchange Avenue
- 45. 213 W. Exchange Avenue
- 46. 221 W. Exchange Avenue
- 47. 222 W. Exchange Avenue
- 48. 300 W. Exchange Avenue
- 49. 301 W. Exchange Avenue
- 50. 307 W. Exchange Avenue
- 51. 2400 Ellis Street
- 52. 2401 Ellis Street
- 53. 2413 Ellis Street
- 54. 2415 Ellis Street
- 55. 2200 Block-W N. Main Street
- 56. 2200 Block-E N. Main Street
- 57. 2204-2210 N. Main Street
- 58. 2224-2228 N. Main Street
- 59. 2225 N. Main Street
- 60. 2229-2237 N. Main Street
- 61. 2239 N. Main Street
- 62. 2239A N. Main Street
- 63. 2243-2251 N. Main Street
- 64. 2300 N. Main Street
- 65. 2322 N. Main Street
- 66. 2326 N. Main Street
- 67. 2340 N. Main Street
- 68. 2350 N. Main Street
- 69. 2356 N. Main Street
- 70. 2358 N. Main Street
- 71. 2400 N. Main Street
- 72. 2401-2403 N. Main Street
- 73. 2402 N. Main Street
- 74. 2404-2406 N. Main Street
- 75. 2405 N. Main Street
- 76. 2408-2414 N. Main Street
- 77. 2409 N. Main Street
- 78. N. Main Street
- 79. 2411-2413 N. Main Street
- 80. 2453-2455 N. Main Street
- 81. 2457 N. Main Street
- 82. 2458 N. Main Street
- 83. 2465 N. Main Street
- 84. 2521 N. Main Street

- 85. 2600 Block-A N. Main Street
- 86. 2600 Block-B N. Main Street
- 87. 2600 Block-C N. Main Street
- 88. 2600 Block-D N. Main Street
- 89. 2600 Block-E N. Main Street
- 90. 2601 N. Main Street
- 91. 2609 N. Main Street
- 92. 2625 N. Main Street
- 93. 2629 N. Main Street
- 94. Rodeo Plaza
- 95. Swift Auto Garages
- 96. Swift Fertilizer House
- 97. Swift Killing Tank & Beef Cooler
- 98. Swift Lard Making Warehouse
- 99. Swift Staircase & Walls

TEXAS HISTORICAL	COMMISSION
HISTORIC RESOURCES	S SURVEY FORM
PROJECT # _35T	Local ID _ 35T
County TARRANT Address 100 Block, E. Exchange Avenue (Fort Worth Stock Yards Sign)	City FORT WORTH
Address Too Block, E. Exchange Avenue (Fort Worth Stock Falus Sign)	
SECTION 1	
Basic Inventory	
Current Name Fort Worth Stock Yards Sign	
Historic Name Fort Worth Stock Yards Sign	
Owner Information: Name City of Fort Worth St	atus 35T
Address 1000 Throckmorton Street Ci	
State Texas Zip	
Geographic Location: Latitude: 32.788894	Longitude: -97.348561
Legal Description (Lot/Block) Public right-of-way	
Addition/Subdivision 35T	Year 35T
, , , ,	District
Current Designations:	
\square NR District (Is property contributing? \square Yes \square No)	
	Local □Other35T
	ilder: Topeka Bridge & Land Company
Construction Date: 1910 ⊠Actual □Estimated Worth, Near North Side and West Side, Westover Hills (1988)	Source: Tarrant County Historic Resources Survey: Fort
Function	
9	Pefense □Domestic □Educational
□Government □Healthcare □Industry/Processing □R	tecreation/Culture □Religious □Social
□Vacant □Other: Transportation	
Historic Use: □ Agriculture □ Commerce/trade □ D	Pefense □ Domestic □ Educational
□Government □Healthcare □Industry/Processing □R	ecreation/Culture □Religious □Social
□Vacant □Other: Transportation	
Image Information	
Recorded by: KIP WRIGHT	Date Recorded: AUGUST 2015
Photo Data: ID# 35T To: 35T	Primary Image ID: 35T
FORT WORTH STO	OCK YARDS X



TEXAS HISTORICAL COMMISSION HISTORIC RESOURCES SURVEY FORM Local ID 35T PROJECT# 35T County TARRANT City FORT WORTH 100 Block, E. Exchange Avenue (Fort Worth Stock Yards Sign) Address **SECTION 2 Architectural Description** General Architectural Description: Two thick concrete columns with ball finials support a metal frame sign, emblazoned with "Fort Worth Stock Yards," across East Exchange Avenue. Iconic entrance to stock yards area. ☐ Additions, modifications, specify dates: 35T □ Relocated, specify date, former location 35T and information of interest: Stylistic Influence(s) □Log traditional ☐Gothic Revival ☐ Pueblo Revival □ Shingle □International ☐Greek Revival ☐Romanesque Revival □Tudor Revival ☐ Spanish Colonial ☐ Post-war Modern ☐ Folk Victorian □ Neo-Classical □Prairie □Ranch □Italianate ☐ Second Empire □ Craftsman □ Commercial Style □ Colonial Revival □ Beaux Arts □Eastlake ☐ Renaissance Revival ☐Mission ☐ Art Deco ☐ No Style □Queen Anne ☐ Exotic Revival □Monterey □Moderne □Other **Structural Details Roof Form** □Gable □Hipped □Gambrel □Shed ☐ Flat w/ parapet □Mansard □ Pyramidal Other: 35T **Roof Materials** □Wood shingles □Tile □Composition Shingles □Metal □Other: 35T **Wall Materials** □Brick □ Stucco □Stone ☐Wood shingles □Log ☐Terra Cotta **⊠** Concrete ☐ Siding: Other 35T ☐Metal: □Wood Siding □Glass □Asbestos □Vinyl □Other: 35T **Windows** □Fixed □ Double Hung ☐Wood Sash ☐Metal Sash □ Casement □ Sliding ☐ Decorative Screenwork Other: 35T **Doors (Primary Entrance)** ☐Single door ☐ Double door □With transom □With sidelights □Other: 35T Plan □L-plan □T-plan ☐ Modified L-plan \square 2-room □ Open ☐ Center Passage □Bungalow □Shotgun ☐ Four Square □Rectangular □Irregular □Other35T __ Partial # of Stories: □Full 35T Basement: □None Chimneys Specify #35T □Interior □ Exterior □Brick □Stone □Stucco ☐ Corbelled Caps □Other: 35T **PORCHES/CANOPIES** ☐Shed Roof ☐Flat Roof ☐ Hipped Roof ☐Gable Roof □Other: 35T Form: □Inset □Wood posts (turned) Support: ☐Wood posts (plain) ☐ Masonry pier ☐ Fabricated metal ☐Box columns ☐ Classical columns ☐ Tapered box supports ☐ Suspension cables □Spindlework □ Jigsawn trim □Other: 35T ☐ Suspension rods □Other35T □Metal □Wood □Fabric Materials: **Ancillary Buildings (specify # and type)**

Garage 35T Barn 35T Shed 35T Other: 35T

Landscape/Site Features

⊠Sidewalks □Well/cistern □Gardens □Other: 35T □ Terracing □Drives

□Stone \square Wood □Other materials: 35T □ Concrete □Brick

TEXAS HISTORICAL COMMISSION HISTORIC RESOURCES SURVEY FORM PROJECT# Local ID 35T City FORT WORTH TARRANT County 100 Block, E. Exchange Avenue (Fort Worth Stock Yards Sign) Address **SECTION 3 Historical Information Associated Historical Context:** □Agriculture ⊠Architecture □Arts □ Commerce □ Communication □ Education □ Exploration □Health ☐ Immigration/Settlement ☐ Planning/Development □Law/Government □Military □ Natural Resources ☐ Religion/Spirituality ☐ Social/Cultural ☐ Science/Technology □Transportation ☐Other: 35T Applicable National Register (NR) Criteria: Associated with events that have made a significant contribution to the broad pattern of our history $\Box B$ Associated with the lives of persons significant in our past Embodies the distinctive characteristics of a type, period or method of construction or represents the work of a master, or possesses high artistic value, or represents a significant and distinguishable entity whose components $\boxtimes C$ lack individual distinctions $\Box D$ Has yielded, or is likely to yield, information important in prehistory of history Areas of Significance: Architecture Period(s) of Significance: 1910-1962 Level of Significance: **⊠**National □State □Local Integrity: ⊠Location ⊠Design **⊠**Materials **⊠Workmanship Excellent integrity** Integrity notes: Individually Eliqible? ⊠Yes □No □Undetermined Within Potential NR District? ⊠Yes □No □Undetermined Is Property Contributing? ⊠Yes □No □Undetermined Priority: □Medium □Low Explain: Iconic in public consciousness. \boxtimes High (see manual for definitions) Other Information Is prior documentation available ⊠Yes □No □Unknown □HABS ⊠Other Type: ⊠Survey for this resource? Tarrant County Historic Resources Survey: Fort Worth, Near North Side and West Side, Documentation details Westover Hills (1988), Site #216A, State Archeological Landmark (1984), Recorded Texas

Questions?

Contact Survey Coordinator
History Programs Division, Texas Historical Commission
512/463-5853
history@thc.state.tx.us
version 3/2013

Historic Landmark.




TEXAS HISTORICAL COMMISSION

HISTORIC RESOURCES SURVEY FORM

	IIISTORIC RESOUR	CESSORVETTORM	
PROJECT#	35T	Local ID	35T
County	TARRANT	City	FORT WORTH
Address	100 Block, E. Exchange Avenue (Marine Creek Bridge)		

SECTION 1						
Basic Inventory						
Current Name Marine Creek Bridge						
Historic Name Marine Creek Bridge						
Owner Information:						
Name City of Fort Worth Status 35T						
Address 1000 Throckmorton Street City Fort Worth						
State Texas Zip 76102						
Geographic Location: Latitude: 32.788857 Longitude: -97.348356						
Legal Description (Lot/Block) Public right-of-way						
Addition/Subdivision 35T Year 35T						
Property Type: □Building ☑Structure □Object □Site □District						
Current Designations:						
⊠NR District (Is property contributing? ⊠Yes □No)						
□NHL □NR □RTHL □OTHM □HTC □SAL □Local □Other35T						
Architect: 35T Builder: Topeka Bridge & Land Company						
Construction Date: 1910 ⊠Actual □Estimated Source: Tarrant County Historic Resources Survey: Fort						
Worth, Near North Side and West Side, Westover Hills (1988)						
Function Control of the Control of t						
Current Use: ☐ Agriculture ☐ Commerce/trade ☐ Defense ☐ Domestic ☐ Educational						
□Government □Healthcare □Industry/Processing □Recreation/Culture □Religious □Social						
□Vacant □Other: Transportation						
Historic Use: ☐ Agriculture ☐ Commerce/trade ☐ Defense ☐ Domestic ☐ Educational						
□Government □Healthcare □Industry/Processing □Recreation/Culture □Religious □Social						
□Vacant ⊠Other: Transportation						
mage Information						
Recorded by: KIP WRIGHT Date Recorded: AUGUST 2015						
Photo Data: ID# 35T To: 35T Primary Image ID: 35T						



TEXAS HISTORICAL COMMISSION HISTORIC RESOURCES SURVEY FORM Local ID 35T PROJECT# 35T TARRANT City FORT WORTH County 100 Block, E. Exchange Avenue (Marine Creek Bridge) Address **SECTION 2 Architectural Description** General Architectural Description: Arched, two-span, reinforced-concrete bridge ☐ Additions, modifications, specify dates: 35T □ Relocated, specify date, former location 35T and information of interest: Stylistic Influence(s) □Log traditional ☐Gothic Revival ☐ Pueblo Revival □ Shingle □International ☐Greek Revival ☐Romanesque Revival □Tudor Revival ☐ Spanish Colonial ☐ Post-war Modern ☐ Folk Victorian □Prairie □Ranch □Italianate □ Neo-Classical ☐ Second Empire □ Craftsman □ Commercial Style □ Colonial Revival □ Beaux Arts □Eastlake ☐ Renaissance Revival ☐Mission ☐ Art Deco ☐ No Style □Queen Anne ☐ Exotic Revival □Monterey □Moderne □Other **Structural Details Roof Form** □Gable □Hipped □Gambrel □Shed ☐ Flat w/ parapet □Mansard □ Pyramidal Other: 35T **Roof Materials** □Wood shingles □Tile □Composition Shingles □Metal □Other: 35T **Wall Materials** □Brick □ Stucco □Stone ☐Wood shingles □Log ☐Terra Cotta **⊠** Concrete ☐Metal: □Wood Siding ☐ Siding: Other 35T □Glass □Asbestos □Vinyl □Other: 35T **Windows** □Fixed □ Double Hung ☐Wood Sash ☐Metal Sash □ Casement □ Sliding ☐ Decorative Screenwork Other: 35T **Doors (Primary Entrance)** ☐Single door ☐ Double door □With transom □With sidelights □Other: 35T Plan □L-plan □T-plan ☐ Modified L-plan \square 2-room □ Open ☐ Center Passage □Bungalow □Shotgun ☐ Four Square □Rectangular □Irregular □Other35T __ Partial # of Stories: □Full 35T Basement: □None Chimneys Specify #35T □Interior □ Exterior □Brick □Stone □Stucco ☐ Corbelled Caps □Other: 35T **PORCHES/CANOPIES** ☐Shed Roof ☐Flat Roof ☐ Hipped Roof ☐Gable Roof □Other: 35T Form: □Inset □Wood posts (plain) □Wood posts (turned) Support: ☐ Masonry pier ☐ Fabricated metal ☐Box columns ☐ Classical columns ☐ Tapered box supports ☐ Suspension cables □Spindlework □ Jigsawn trim □Other: 35T ☐ Suspension rods □Other35T □Metal □Wood □Fabric Materials: **Ancillary Buildings (specify # and type)** Garage 35T Barn 35T Shed 35T Other: 35T Landscape/Site Features

□Well/cistern

□Brick

□Gardens

□Other materials: 35T

□Other: 35T

□ Sidewalks

Landscape Notes: 35T

□Stone

□ Terracing

 \square Wood

□Drives

□ Concrete

TEXAS HISTORICAL COMMISSION HISTORIC RESOURCES SURVEY FORM PROJECT# Local ID 35T City FORT WORTH TARRANT County 100 Block, E. Exchange Avenue (Marine Creek Bridge) Address **SECTION 3 Historical Information Associated Historical Context:** □Agriculture ⊠Architecture □Arts ⊠ Commerce □ Communication □ Education □ Exploration □Health ☐ Immigration/Settlement ☐ Planning/Development □Law/Government □Military □ Natural Resources ☐ Religion/Spirituality ☐ Social/Cultural ☐ Science/Technology ☐Other: 35T Applicable National Register (NR) Criteria: Associated with events that have made a significant contribution to the broad pattern of our history $\Box B$ Associated with the lives of persons significant in our past Embodies the distinctive characteristics of a type, period or method of construction or represents the work of a master, or possesses high artistic value, or represents a significant and distinguishable entity whose components $\boxtimes C$ lack individual distinctions $\Box D$ Has yielded, or is likely to yield, information important in prehistory of history Areas of Significance: Architecture, Commerce, Transportation Period(s) of Significance: 1910-1962 Level of Significance: **⊠**National □State □Local Integrity: ⊠Location ⊠Design **⊠**Materials **⊠Workmanship ⊠** Association High integrity Integrity notes: Individually Eliqible? ⊠Yes □No □Undetermined Within Potential NR District? ⊠Yes \square No □Undetermined Is Property Contributing? ⊠Yes □No □Undetermined Priority: □Medium □Low Highly significant, excellent condition \boxtimes High Explain: (see manual for definitions) Other Information Is prior documentation available ⊠Yes \square No □Unknown □HABS Type: ⊠Survey □ Other for this resource?

Tarrant County Historic Resources Survey: Fort Worth, Near North Side and West Side,

Questions?

Documentation details

Contact Survey Coordinator History Programs Division, Texas Historical Commission 512/463-5853 history@thc.state.tx.us version 3/2013

Westover Hills (1988), Site #216B



TEXAS HISTORICAL COMMISSION HISTORIC RESOURCES SURVEY FORM PROJECT # 35T Local ID 701078232 County Address TARRANT City FORT WORTH 100 E. Exchange Avenue SECTION 1 Basic Inventory Current Name Maverick Western Wear

SECTION 1						
Basic Inventory						
Current Name	Maverick Wes	stern Wear				
Historic Name Maverick Hotel						
Owner Information:						
Name Step	hen Murrin, Jr.		Status	•		
Address 100 E. Exchange Avenue City Fo				Fort Worth		
State Texa	State Texas Zip 76164					
Geographic Lo	cation: Latitude:	32.788854		Longitude:	-97.3489	30
Legal Description		ts 5 & 6, Block 217				
Addition/Subdiv	ision Googins Su	bdivision			Year	35T
Property Type:	: ⊠Building □Stru	ucture □Object □Site	□Distr	ict		
Current Design	nations:					
⊠NR District (Is property contribu	ting? ⊠Yes □No)				
\square NHL \square NR	□NHL □NR □RTHL □OTHM □HTC □SAL □Local □Other35T					
Architect: Hern	Architect: Herman G. Cox Builder: Thomas Williams					
Construction E	Date: 1906	□Actual ⊠Estimat	ted So	urce: Tarrant Co	ounty Historic R	Resources Survey: Fort
Worth, Near No	rth Side and West S	Side, Westover Hills (1988))		-	•
Function						
Current Use:	□Agriculture	⊠Commerce/trade	□Defe	nse	□ Domestic	□ Educational
□Government	□Healthcare	☐Industry/Processing	□Recr	eation/Culture	□Religious	□Social
□Vacant	□Other: 35T					
Historic Use:	☐Agriculture	⊠Commerce/trade	□Defe	nse	□Domestic	□ Educational
□Government	□Healthcare	☐Industry/Processing	□Recr	eation/Culture	Religious	□Social
□Vacant	☐Other: 35T					
Image Information						
Recorded by:	Recorded by: KIP WRIGHT Date Recorded: AUGUST 2015					
Photo Data:	ID# 35T	To: 35T	P	rimary Image IC): 35T	



TEXAS HISTORICAL COMMISSION HISTORIC RESOURCES SURVEY FORM PROJECT# Local ID 01078232 35T TARRANT County City FORT WORTH Address 100 E. Exchange Avenue **SECTION 2 Architectural Description** General Architectural Description: 3-story, 5-bay brick building with large, 1-story classical entry portico of pressed metal. Segmental arch windows on side and rear of building. Brick pilasters on facade. Front elevation has windows with brick lintels/jack arches and concrete sills. 3-part commercial storefront intact with transom lights. Buff brick façade with cast-stone trim added in 1931 as part of renovation by Herman G. Cox, architect, and Thomas Williams, builder. ☐ Relocated, specify date, former location 35T and information of interest: Stylistic Influence(s) □Log traditional □ Shingle ☐Gothic Revival ☐ Pueblo Revival □International ☐Greek Revival ☐ Romanesque Revival □Tudor Revival ☐ Spanish Colonial ☐ Post-war Modern □Italianate ☐ Folk Victorian ☐ Neo-Classical □ Prairie □Ranch ☐ Second Empire ☐Beaux Arts □ Craftsman ☐ Colonial Revival □Eastlake ☐ Renaissance Revival ☐Mission ☐ Art Deco ☐ No Style □Moderne \square Other □Queen Anne ☐ Exotic Revival □Monterey **Structural Details Roof Form** □Gable □Shed □Hipped □Gambrel □Mansard □ Pyramidal Other: 35T **Roof Materials** □Wood shingles □Tile □ Composition Shingles □Metal □Other: 35T **Wall Materials** ⊠Brick □ Stucco □Stone ☐Wood shingles □Loa ☐Terra Cotta □ Concrete ☐Metal: □Wood Siding ☐ Siding: Other 35T □Glass □Asbestos □Vinyl □Other: 35T Windows ⊠Fixed ⊠Wood Sash ☐Metal Sash □ Casement □ Sliding □ Decorative Screenwork Other: 35T **Doors (Primary Entrance)** ☐ Double door ⊠With transom Single door □Other: 35T Plan □L-plan □T-plan ☐ Modified L-plan □2-room □ Open ☐ Center Passage □Bungalow □Shotgun □Irregular ☐ Four Square ⊠Rectangular □Other35T # of Stories: Basement: □None □ Partial □Full Chimneys Specify # 0 □Interior □ Exterior □Other: 35T □Brick □Stone □Stucco ☐ Corbelled Caps **PORCHES/CANOPIES** ☐ Hipped Roof ☐ Gable Roof Form: ☐ Shed Roof □Inset ☐Other: 35T Support: □Wood posts (plain) □Wood posts (turned) ☐ Masonry pier ☐ Fabricated metal ☐Box columns ☐ Tapered box supports ☐ Suspension cables ☐Suspension rods □ Spindlework □ Jigsawn trim □Other: Materials: ⊠Metal □Wood □Fabric □Other35T Ancillary Buildings (specify # and type) Garage 35T Barn 35T Shed 35T Other: 35T Landscape/Site Features Sidewalks □ Terracing □Drives □Well/cistern □Gardens □Other: 35T □Other materials: 35T □Stone \square Wood □ Concrete □Brick Landscape Notes: 35T

TEXAS HISTORICAL COMMISSION HISTORIC RESOURCES SURVEY FORM PROJECT# Local ID 01078232 TARRANT City FORT WORTH County Address 100 E. Exchange Avenue **SECTION 3 Historical Information Associated Historical Context:** □Agriculture □Arts ⊠ Commerce □ Communication □ Education □ Exploration □Health ☐ Immigration/Settlement ☐ Planning/Development □Law/Government □Military □ Natural Resources ☐ Religion/Spirituality ☐ Social/Cultural ☐ Science/Technology □Transportation ☐Other: 35T Applicable National Register (NR) Criteria: Associated with events that have made a significant contribution to the broad pattern of our history $\Box B$ Associated with the lives of persons significant in our past Embodies the distinctive characteristics of a type, period or method of construction or represents the work of a master, or possesses high artistic value, or represents a significant and distinguishable entity whose components $\boxtimes C$ lack individual distinctions $\Box D$ Has yielded, or is likely to yield, information important in prehistory of history Areas of Significance: Architecture, Commerce Period(s) of Significance: 1906-1962 Level of Significance: **⊠**National □State □Local Integrity: ⊠Location ⊠Design **⊠**Materials **⊠Workmanship ⊠**Setting High level of integrity Integrity notes: Individually Eliqible? ⊠Yes □No □Undetermined Within Potential NR District? ⊠Yes □No □Undetermined Is Property Contributing? ⊠Yes □No □Undetermined Priority: \square Medium □Low Explain: Significant resource \boxtimes High (see manual for definitions) Other Information Is prior documentation available ⊠Yes \square No □Unknown □HABS Type: ⊠Survey □ Other for this resource? Tarrant County Historic Resources Survey: Fort Worth, Near North Side and West Side,

Questions?

Documentation details

Contact Survey Coordinator History Programs Division, Texas Historical Commission 512/463-5853 history@thc.state.tx.us version 3/2013

Westover Hills (1988), Site #78



TEXAS HISTORICAL COMMISSION							
			HISTORIC RESOUR	CES SURV	VEV FORM		
PROJECT#	35T		HISTORIC RESOUR	CLOSOR	Loca	I ID 01078445	
County	TARRA					City FORT WOR	TH
Address	101 E. E	Exchange Avenue					
SECTION 1							
SECTION 1 Basic Inventory							
Current Nam		Stockyards Ho	otol				
Historic Nam		Thannisch Blo					
Owner Infor		THAIIIIISCH DIO	, contract of the contract of				
		rds Hotel LLC		Status	35T		
		ey Avenue #106	3	City	Fort Worth		
	Гехаѕ	•		Zip	76107		
Geographic	: Locati	on: Latitude:	32.788940		_ Longitude:	97.348763	3
Legal Descr	iption (L		s 45 thru 47, Block 218				
Addition/Sub						Year	35T
			cture □Object □Site	□District			
Current Des	•						
		roperty contribut	_ ·				
		□RTHL □OT		Local	□Other35T	_	
Architect: E. Stanley Field & Wiley G. Clarkson Builder: C. E. Brown							
Construction						urce: Tarrant C	ounty Historic
	Survey:	Fort Worth, Nea	r North Side and West Side	le, Westov	er Hills (1988)		
Function		7 A - 2 - 11					
Current Use		Agriculture	⊠Commerce/trade	Defense		□Domestic	□Educational
□Governme		Healthcare	☐ Industry/Processing	⊔Recreat	tion/Culture	□Religious	□Social
□Vacant		Other: 35T					
Historic Use		Agriculture	⊠Commerce/trade	Defense		□Domestic	□Educational
□Governme		Healthcare	☐ Industry/Processing	⊔Recreat	tion/Culture	□Religious	□Social
□Vacant		Other: 35T					
Image Infor		WDIOLIT		1.0.4	. D l . l . /	LIQUOT 0045	
Recorded by		WRIGHT	To: 25T			AUGUST 2015	
Photo Data:	IU#	<u>35T</u>	To: 35T	Pilli	nary Image ID	. 331	



TEXAS HISTORICAL COMMISSION HISTORIC RESOURCES SURVEY FORM PROJECT# Local ID 01078445 35T TARRANT County City FORT WORTH Address 101 E. Exchange Avenue **SECTION 2 Architectural Description** General Architectural Description: 3-story 7-bay brick hotel and commercial building clad in ochre brick with a diaperpattern frieze, stuccoed frieze and corbelled cornice. Stepped parapet has cast-stone details. 3-part commercial storefront intact with transom lights. Field & Clarkson addition in 1913 to 1906. Restored in 1984. Metal shed awnings. □ Relocated, specify date, former location 35T and information of interest: Stylistic Influence(s) □Log traditional □ Shingle ☐Gothic Revival ☐ Pueblo Revival □International ☐Greek Revival ☐ Romanesque Revival ☐Tudor Revival ☐ Spanish Colonial ☐ Post-war Modern □Italianate ☐ Folk Victorian ☐ Neo-Classical □ Prairie □Ranch ☐ Second Empire ☐Beaux Arts □ Craftsman ☐ Colonial Revival □Eastlake ☐ Renaissance Revival ☐Mission ☐ Art Deco ☐ No Style $\square \, Other$ □Queen Anne ☐ Exotic Revival □Monterey □Moderne **Structural Details Roof Form** □Gable □Shed □Hipped □Gambrel □Mansard □ Pyramidal Other: 35T **Roof Materials** ☐Wood shingles □Tile □ Composition Shingles □Metal □Other: 35T **Wall Materials** ⊠Brick ⊠Stucco □Stone ☐Wood shingles □Loa ☐Terra Cotta □ Concrete ☐Metal: □Wood Siding ☐ Siding: Other 35T □Glass □Asbestos □Vinyl □Other: 35T Windows ⊠Fixed ⊠Wood Sash ☐Metal Sash □ Casement □ Sliding □ Decorative Screenwork Other: 35T Doors (Primary Entrance) □ Double door \square With transom Single door □With sidelights □Other: 35T Plan □L-plan □T-plan ☐ Modified L-plan □2-room □ Open ☐ Center Passage □Bungalow □Shotgun □Irregular ☐ Four Square ⊠Rectangular □Other35T # of Stories: Basement: □None □ Partial □Full Chimneys Specify #35T □Interior □ Exterior □Other: 35T □Brick □Stone □Stucco ☐ Corbelled Caps **PORCHES/CANOPIES** ☐ Hipped Roof ☐ Gable Roof Form: □Inset ☐Other: 35T Support: □Wood posts (plain) □Wood posts (turned) ☐ Masonry pier ☐ Fabricated metal ☐Box columns ☐ Tapered box supports ☐ Suspension cables Suspension rods □ Spindlework □ Jigsawn trim □Other: 35T Materials: ⊠Metal \boxtimes Wood □Fabric □Other35T Ancillary Buildings (specify # and type) Garage 35T Barn 35T Shed 35T Other: 35T Landscape/Site Features ⊠ Sidewalks □ Terracing □Drives □Well/cistern □Gardens □Other: 35T □Other materials: 35T □Stone \square Wood □ Concrete □Brick Landscape Notes: 35T

TEXAS HISTORICAL COMMISSION HISTORIC RESOURCES SURVEY FORM PROJECT# Local ID 01078445 TARRANT City FORT WORTH County Address 101 E. Exchange Avenue **SECTION 3 Historical Information Associated Historical Context:** □Agriculture ⊠Architecture □Arts ⊠ Commerce □ Education □ Communication □ Exploration □Health ☐ Immigration/Settlement ☐ Planning/Development □Law/Government □Military □ Natural Resources ☐ Religion/Spirituality ☐ Social/Cultural □Other: 35T ☐ Science/Technology □Transportation Applicable National Register (NR) Criteria: Associated with events that have made a significant contribution to the broad pattern of our history $\Box B$ Associated with the lives of persons significant in our past Embodies the distinctive characteristics of a type, period or method of construction or represents the work of a master, or possesses high artistic value, or represents a significant and distinguishable entity whose components $\boxtimes C$ lack individual distinctions Has yielded, or is likely to yield, information important in prehistory of history $\Box D$ Areas of Significance: Architecture, Commerce Period(s) of Significance: 1906-1962 Level of Significance: **⊠**National □State □Local ⊠Location Integrity: ⊠Design **⊠**Materials **⊠Workmanship ⊠**Setting High level of integrity Integrity notes: Individually Eliqible? ⊠Yes □No □Undetermined Within Potential NR District? ⊠Yes □No □Undetermined Is Property Contributing? ⊠Yes □No □Undetermined Priority: Excellent workmanship, significant □Medium □Low Explain: \boxtimes High (see manual for definitions) resource Other Information Is prior documentation available ⊠Yes □No □Unknown □HABS ⊠Other Type: ⊠Survey for this resource? Tarrant County Historic Resources Survey: Fort Worth, Near North Side and West Side,

Westover Hills (1988), Site #79; Recorded Texas Historic Landmark (1984)

Questions?

Documentation details

Contact Survey Coordinator
History Programs Division, Texas Historical Commission
512/463-5853
history@thc.state.tx.us
version 3/2013



ı	
ı	
2	
Э	
ч	
Δ	
ς	
ı	
н	
ľ	
•	
ш	
O	
1	
₹	
I	
О	
7	
٩	
(
н	
ı	
)]	
V	
/1	
۱	
Л	
ľ	
`	
٧.	
u	
(
)]	
١	
н	

TTOTOTTO	DECOTE	ODG GEIDEZDEZ	DODA
HISTORIC	RESOUR	CES SURVEY	FORM

	III	ONIC RESOURCES SURVEI FORM	
PROJECT#	_ 35T	Local ID	01078224
County	TARRANT	City	FORT WORTH
Address	104 E. Exchange Avenue		
Address	104 E. Exchange Avenue		

SECTION 1	SECTION 1						
Basic Inventory							
Current Name White Elephant Saloon							
Historic Name Woodhouse Building							
Owner Information:							
Name Murrin Brothers 1885 LTD	Status 01078224						
Address 500 NE 23rd Street	City Fort Worth						
State Texas	Zip 76164						
Geographic Location: Latitude: 32.788781	Longitude: -97.348761						
Legal Description (Lot/Block) Lots 3 & 4, Block 217							
Addition/Subdivision Googins Subdivision	Year 35T						
Property Type: ⊠Building □Structure □Object □Site	□District						
Current Designations:							
□NHL □NR □RTHL □OTHM □HTC □SAL □Local □Other35T							
Architect: L.B. Weinman Builder: Quisle & Andrews							
Construction Date: 1931 ⊠Actual □Estimate	ed Source: Tarrant County Tax Records, Tarrant County						
Historic Resources Survey: Fort Worth, Near North Side and V	Vest Side, Westover Hills (1988)						
Function	, ,						
Current Use: ☐ Agriculture ☐ Commerce/trade	□ Defense □ Domestic □ Educational						
□Government □Healthcare □Industry/Processing	□ Recreation/Culture □ Religious □ Social						
□Vacant □Other: 35T							
Historic Use: ☐ Agriculture ☐ Commerce/trade	□ Defense □ Domestic □ Educational						
□Government □Healthcare □Industry/Processing	□ Recreation/Culture □ Religious □ Social						
□Vacant □Other: 35T	Č						
Image Information							
Recorded by: KIP WRIGHT Date Recorded: AUGUST 2015							
Photo Data: ID# 35T To: 35T	Primary Image ID: 35T						



TEXAS HISTORICAL COMMISSION HISTORIC RESOURCES SURVEY FORM Local ID 01078224 PROJECT# 35T TARRANT County City FORT WORTH Address 104 E. Exchange Avenue **SECTION 2 Architectural Description** General Architectural Description: 2-story 3-bay buff brick building with yellow brick corbelling. Cast-stone trim with black structural glass. Elements of 3-part commercial storefront visible w/cast stone lintels & transom lights partially visible above Faux Frontier façade. Rustic, Faux Frontier storefront and porch added in 1958. □ Relocated, specify date, former location 35T and information of interest: Stylistic Influence(s) □Log traditional ☐Gothic Revival □ Pueblo Revival □International □ Shinale ☐ Greek Revival ☐ Romanesque Revival □Tudor Revival ☐ Spanish Colonial ☐ Post-war Modern □Italianate ☐ Folk Victorian □ Neo-Classical □ Prairie □Ranch ☐ Second Empire □ Craftsman □ Commercial Style □ Colonial Revival ☐Beaux Arts □Eastlake ☐ Renaissance Revival ☐Mission ⊠Art Deco ☐ No Style ☐ Exotic Revival □Moderne □Other □Queen Anne □Monterey **Structural Details Roof Form** □Gable □Hipped □Gambrel □Shed □Mansard □ Pyramidal Other: 35T **Roof Materials** ☐Wood shingles □Tile ☐ Composition Shingles □Metal □Other: 35T **Wall Materials** ☐Terra Cotta □ Concrete ⊠Brick ☐ Stucco □Stone ☐Wood shingles Log ⊠Glass ☐Metal: □Wood Siding ☐ Siding: Other 35T □Asbestos □Vinyl □Other: 35T **Windows** ⊠Fixed ⊠Wood Sash ☐Metal Sash □ Casement □Sliding □ Decorative Screenwork Other: 35T **Doors (Primary Entrance)** ☐ Double door ☐With transom ☐With sidelights ⊠Single door □Other: 35T Plan □L-plan □T-plan ☐ Modified L-plan \square 2-room □ Open ☐ Center Passage □Bungalow □ Shotgun □Four Square □Irregular ⊠Rectangular □Other35T # of Stories: 2 □None □Partial □Full Basement: Chimneys Specify # 0 □Interior □ Exterior ☐ Corbelled Caps □Other: 35T □Brick □Stone □Stucco **PORCHES/CANOPIES** Form: ☐ Shed Roof ☐ Hipped Roof ☐ Gable Roof □Inset ☐Other: 35T Support: ⊠Wood posts (plain) □Wood posts (turned) ☐ Masonry pier ☐ Fabricated metal ☐Box columns □Classical columns ☐ Tapered box supports ☐ Suspension cables □Other: 35T ☐ Suspension rods □ Spindlework □ Jigsawn trim Materials: □Metal $\boxtimes \mathsf{Wood}$ □Fabric □Other35T Ancillary Buildings (specify # and type) Shed 35T Garage 35T Barn 35T Other: 35T Landscape/Site Features ⊠Sidewalks □ Terracing □Drives □Well/cistern □Other: 35T □Gardens □Stone \square Wood □ Concrete □Brick □Other materials: 35T

TEXAS HISTORICAL COMMISSION HISTORIC RESOURCES SURVEY FORM PROJECT# Local ID 01078224 TARRANT City FORT WORTH County Address 104 E. Exchange Avenue **SECTION 3 Historical Information Associated Historical Context:** □Agriculture □Arts ⊠ Commerce □ Communication □ Education □ Exploration □Health ☐ Immigration/Settlement ☐ Planning/Development □Law/Government □Military □ Natural Resources ☐ Religion/Spirituality ☐ Social/Cultural ☐ Science/Technology □Transportation ☐Other: 35T Applicable National Register (NR) Criteria: Associated with events that have made a significant contribution to the broad pattern of our history $\Box B$ Associated with the lives of persons significant in our past Embodies the distinctive characteristics of a type, period or method of construction or represents the work of a master, or possesses high artistic value, or represents a significant and distinguishable entity whose components $\boxtimes C$ lack individual distinctions Has yielded, or is likely to yield, information important in prehistory of history $\Box D$ Areas of Significance: Architecture, Commerce Period(s) of Significance: 1931-1962 Level of Significance: ⊠National □State □Local ⊠Location Integrity: ⊠Design **⊠Workmanship** □ Setting High level of integrity Integrity notes: Individually Eliqible? ⊠Yes □No □Undetermined Within Potential NR District? ⊠Yes \square No □Undetermined Is Property Contributing? ⊠Yes □No □Undetermined High integrity, located in core of historic **Priority:** □Medium □Low Explain: \boxtimes High (see manual for definitions) district Other Information Is prior documentation available ⊠Yes □No □Unknown □HABS □Other Type: ⊠Survey for this resource?

Side and West Side, Westover Hills (1988), Site #80

Tarrant County Tax Records, Tarrant County Historic Resources Survey: Fort Worth, Near North

Ouestions?

Documentation details


Contact Survey Coordinator History Programs Division, Texas Historical Commission 512/463-5853 history@thc.state.tx.us version 3/2013



HISTORIC	RESOUR	CES SUI	\mathbf{RVEY}	FORM

	11151	ORIC RESOURCES SURVET FORM	
PROJECT#	_ 35T	Local ID	01078216
County	TARRANT	City	FORT WORTH
Address	110 E. Exchange Avenue		

SECTION 1	
Basic Inventory	
Current Name Love Shack	
Historic Name 35T	
Owner Information:	
Name Murrin Brother 1885 LTD Stat	us 01078216
Address 500 NE 23rd Street City	Fort Worth
State Texas Zip	76164
Geographic Location: Latitude: 32.788777	Longitude:97.348650
Legal Description (Lot/Block) Lot 2, Block 217	
Addition/Subdivision Googins Subdivision	Year 35T
Property Type: ⊠Building □Structure □Object □Site □Dis	strict
Current Designations:	
□NHL □NR □RTHL □OTHM □HTC □SAL □Lc	ocal □Other35T
Architect: 35T Build	ler: 35T
Construction Date: 1981 □ Actual □ Estimated S	ource: Tarrant County Tax Records
Function	
Current Use: ☐ Agriculture ☐ Commerce/trade ☐ Def	ense □Domestic □Educational
□Government □Healthcare □Industry/Processing □Red	creation/Culture □Religious □Social
□Vacant □Other: 35T	
Historic Use: ☐ Agriculture ☐ Commerce/trade ☐ Def	ense
□Government □Healthcare □Industry/Processing □Red	creation/Culture □Religious □Social
□Vacant □Other: 35T	
Image Information	
Recorded by: KIP WRIGHT	Date Recorded: AUGUST 2015
Photo Data: ID# 35T To: 35T	Primary Image ID: 35T



TEXAS HISTORICAL COMMISSION HISTORIC RESOURCES SURVEY FORM PROJECT# Local ID 01078216 35T TARRANT County City FORT WORTH Address 110 E. Exchange Avenue **SECTION 2 Architectural Description** General Architectural Description: Open-air wood-frame structure restaurant with decks. ☐ Additions, modifications, specify dates: 35T □ Relocated, specify date, former location 35T and information of interest: Stylistic Influence(s) □Log traditional ☐Gothic Revival ☐ Pueblo Revival □ Shingle □International ☐Greek Revival ☐Romanesque Revival □Tudor Revival ☐ Spanish Colonial □ Post-war Modern ☐ Folk Victorian □Prairie □Ranch □Italianate □ Neo-Classical ☐ Second Empire □Colonial Revival □ Craftsman □ Commercial Style □ Beaux Arts □Eastlake ☐ Renaissance Revival ☐Mission ☐ Art Deco □Queen Anne ☐ Exotic Revival □Monterey □Moderne □Other **Structural Details Roof Form** □Gable □Hipped □Gambrel □Shed ☐ Flat w/ parapet □Mansard □ Pyramidal Other: Flat **Roof Materials** □Wood shingles □Tile □Composition Shingles ⊠Metal □Other: 35T **Wall Materials** □Brick □Stucco □Stone ☐Wood shingles □Log ☐Terra Cotta □ Concrete ☐ Siding: Other 35T ☐Metal: ☐Wood Siding □Glass □Asbestos □Vinyl ⊠Other: Wood frame Windows □Fixed □ Double Hung ☐Wood Sash ☐ Metal Sash □ Casement □ Sliding ☐ Decorative Screenwork Other: None **Doors (Primary Entrance)** Single door ☐ Double door □With transom □With sidelights □Other: 35T Plan □L-plan □T-plan ☐ Modified L-plan \square 2-room □ Open ☐ Center Passage □Bungalow □Shotgun ☐ Four Square ⊠Rectangular □Irregular □Other35T __ Partial # of Stories: □Full Basement: □None 2 Chimneys Specify # 0 □Interior □ Exterior □Brick □Stone □Stucco ☐ Corbelled Caps □Other: 35T **PORCHES/CANOPIES** ☐Shed Roof ☐Flat Roof ☐ Hipped Roof ☐Gable Roof ⊠Other: NONE Form: □Inset □Wood posts (plain) □Wood posts (turned) Support: ☐ Masonry pier ☐ Fabricated metal ☐Box columns ☐ Classical columns ☐ Tapered box supports ☐ Suspension cables □Spindlework □ Jigsawn trim □Other: 35T ☐ Suspension rods □Other35T □Metal □Wood □Fabric Materials: **Ancillary Buildings (specify # and type)** Garage 35T Barn 35T Shed 35T Other: 35T Landscape/Site Features **⊠**Sidewalks □Well/cistern □Gardens □Other: 35T □ Terracing □Drives □Stone \square Wood □Other materials: 35T □ Concrete □Brick

TEXAS HISTORICAL COMMISSION HISTORIC RESOURCES SURVEY FORM PROJECT# Local ID 01078216 TARRANT City FORT WORTH County Address 110 E. Exchange Avenue **SECTION 3 Historical Information Associated Historical Context:** □Agriculture □Arts ⊠ Commerce □ Communication □ Education □ Exploration □Health ☐ Immigration/Settlement ☐ Planning/Development □Law/Government □Military □ Natural Resources ☐ Religion/Spirituality ☐ Social/Cultural ☐ Science/Technology □Transportation ☐Other: 35T Applicable National Register (NR) Criteria: Associated with events that have made a significant contribution to the broad pattern of our history $\Box B$ Associated with the lives of persons significant in our past Embodies the distinctive characteristics of a type, period or method of construction or represents the work of a $\boxtimes C$ master, or possesses high artistic value, or represents a significant and distinguishable entity whose components lack individual distinctions Has yielded, or is likely to yield, information important in prehistory of history $\Box D$ Areas of Significance: Architecture, Commerce Period(s) of Significance: N/A Level of Significance: □National □State □Local Integrity: ⊠Location ⊠Design **⊠Workmanship ⊠**Setting High integrity Integrity notes: Individually Eliqible? □Yes $\boxtimes No$ □Undetermined Within Potential NR District? ⊠Yes \square No □Undetermined Is Property Contributing? □Yes $\boxtimes No$ □Undetermined **Priority:** Located in historic district, but non-□Medium $\boxtimes Low$ Explain: □High (see manual for definitions) historic, non-contributing Other Information Is prior documentation available □Other □Yes $\boxtimes No$ □Unknown Type: □HABS □Survey for this resource?

Questions?

Documentation details

Contact Survey Coordinator History Programs Division, Texas Historical Commission 512/463-5853 history@thc.state.tx.us version 3/2013

35T



		TEXAS HISTORI	ICAL COMMI	SSION		
		HISTORIC RESOU	RCES SUR	VEY FORM		
PROJECT#	35T				al ID <u>01078208</u>	
County	TARRANT				City FORT WORTH	1
Address _	112 E. Exchange Avenue					
SECTION 1						
Basic Inven	torv					
Current Nam	·					
Historic Nam						
Owner Inforr						
	Diane Cook		Status	35T		
Address F	O Box 137082		City	Fort Worth		
State T	exas		Zip	76136		
Geographic	Location: Latitude	: 32.788776	•	Longitude	: -97.348559	
Legal Descri	ption (Lot/Block) Lo	ot 1, Block 217		_		
Addition/Sub		ubdivision			Year 3	35T
Property Ty	pe: ⊠Building □Str	ucture Object Site	□District			
Current Des		,				
	t (Is property contribu	uting? □Yes ⊠No)				
		THM □HTC □SAL	□Local	□Other35	т	
Architect: 3			Builder:		•	
Construction		⊠Actual □Estima			ounty Tax Record	ds.
Function					Touring Tax Treesers	
Current Use	:: □Agriculture	⊠Commerce/trade	□Defense	e.	□Domestic	□Educational
□Governme	3	☐ Industry/Processing		tion/Culture	□Religious	□Social
□Vacant	☐Other: 35T	□ industry/r rocessing	_ I (CCICA)	tion/Outtare	□1\cligiou3	
Historic Use		⊠Commerce/trade	□Defense	е	□Domestic	□Educational
□Governme	ent	□Industry/Processing	□Recreat	tion/Culture	□Religious	□Social
□Vacant	□Other: 35T	, ,			J	
Image Infor						
Recorded by			Date	e Recorded:	AUGUST 2015	
Photo Data:	ID# 35T	To: 35T		nary Image II		
		TEXAS OLDEST GAM	IRLING PAN			

STATE OF THE PARTY OF THE PARTY

TEXAS HISTORICAL COMMISSION HISTORIC RESOURCES SURVEY FORM PROJECT# Local ID 01078208 35T TARRANT County City FORT WORTH Address 112 E. Exchange Avenue **SECTION 2 Architectural Description** General Architectural Description: 1-story, 3-bay building with brick and stone veneer. Stone round-arch windows in clerestory. Concrete longhorn-head panels below frieze. ☐ Additions, modifications, specify dates: No historic material is visible from original 1910 construction ☐ Relocated, specify date, former location 35T and information of interest: Stylistic Influence(s) □Log traditional ☐Gothic Revival □ Shinale ☐ Pueblo Revival □International ☐Greek Revival ☐ Romanesque Revival ☐ Spanish Colonial ☐ Post-war Modern □Tudor Revival □Italianate ☐ Folk Victorian □ Neo-Classical □ Prairie □Ranch $\square \mathsf{Craftsman}$ ☐ Second Empire ☐ Colonial Revival ☐ Beaux Arts ☐ Commercial Style □Eastlake ☐ Renaissance Revival ☐Mission ☐ Art Deco ⊠No Style □Queen Anne ☐ Exotic Revival □Monterey □Moderne □Other **Structural Details** Roof Form □Gable □Hipped □Gambrel □Shed □Mansard □ Pyramidal Other: 35T **Roof Materials** □Wood shingles □Tile □Composition Shingles □Metal □Other: 35T **Wall Materials** ⊠Brick □Stucco ⊠Stone ☐Wood shingles Log □Terra Cotta □ Concrete ☐ Siding: Other 35T ☐Metal: □Wood Siding □ Glass □Asbestos □Vinyl □Other: 35T **Windows** ⊠Fixed □ Double Hung ☐Wood Sash □ Casement □ Decorative Screenwork □ Sliding Other: 35T **Doors (Primary Entrance)** ☐With sidelights ⊠Single door ☐ Double door ☐With transom □Other: 35T Plan □L-plan □T-plan ☐ Modified L-plan \square 2-room ☐ Center Passage □ Open □Bungalow □Shotgun □Irregular ☐ Four Square ⊠ Rectangular □Other35T # of Stories: Basement: □None □ Partial □Full Chimneys 0 Specify #35T □Interior □ Exterior □Brick □Stone □Stucco ☐ Corbelled Caps □Other: 35T PORCHES/CANOPIES Form: ☐ Shed Roof ☐ Hipped Roof ☐ Gable Roof □Inset □Other: 35T Support: □Wood posts (plain) □Wood posts (turned) ☐ Fabricated metal ☐ Masonry pier ☐Box columns □Classical columns ☐ Tapered box supports ☐ Suspension cables Suspension rods □ Spindlework □ Jigsawn trim □Other: 35T Other35T Materials: ⊠Metal \boxtimes Wood □Fabric Ancillary Buildings (specify # and type) Garage 35T Barn 35T Other: 35T Shed 35T Landscape/Site Features ⊠ Sidewalks □Drives □Well/cistern □Gardens □Other: 35T □ Terracing □Stone \square Wood □ Concrete □Brick □Other materials: 35T

TEXAS HISTORICAL COMMISSION HISTORIC RESOURCES SURVEY FORM PROJECT# Local ID 01078208 TARRANT City FORT WORTH County Address 112 E. Exchange Avenue **SECTION 3 Historical Information Associated Historical Context:** □Agriculture ⊠Architecture □Arts ⊠ Commerce □ Education □ Communication □ Exploration □Health ☐ Immigration/Settlement ☐ Planning/Development □Law/Government □Military □ Natural Resources ☐ Religion/Spirituality ☐ Social/Cultural □Other: 35T ☐ Science/Technology □Transportation Applicable National Register (NR) Criteria: Associated with events that have made a significant contribution to the broad pattern of our history $\Box B$ Associated with the lives of persons significant in our past Embodies the distinctive characteristics of a type, period or method of construction or represents the work of a $\boxtimes C$ master, or possesses high artistic value, or represents a significant and distinguishable entity whose components lack individual distinctions Has yielded, or is likely to yield, information important in prehistory of history $\Box D$ Areas of Significance: Architecture, Commerce Period(s) of Significance: 1910-1962 Level of Significance: □National □State □Local ⊠Location Integrity: □ Design □Materials □Workmanship **⊠**Setting □Association □ Feeling Historic elements of 1910 building have been either covered or removed Integrity notes: Individually Eliqible? □Yes $\boxtimes No$ □Undetermined Within Potential NR District? ⊠Yes \square No □Undetermined Is Property Contributing? □Yes $\boxtimes No$ □Undetermined **Priority:** □Medium $\boxtimes Low$ Explain: No historic material is visible □High (see manual for definitions) Other Information Is prior documentation available □Unknown □Other □Yes $\boxtimes No$ Type: □HABS □Survey

Ouestions?

for this resource?

Documentation details

Contact Survey Coordinator History Programs Division, Texas Historical Commission 512/463-5853 history@thc.state.tx.us version 3/2013

35T



TEXAS HISTORICAL COMMISSION	ı	
EXAS HISTORICAL COMMISSION	Т	
XAS HISTORICAL COMMISSION	F	
(AS HISTORICAL COMMISSION	٥	
AS HISTORICAL COMMISSION	(
S HISTORICAL COMMISSION	Δ	
HISTORICAL COMMISSION	ς	
HISTORICAL COMMISSION	ŀ	
ISTORICAL COMMISSION	!	
TORICAL COMMISSION	ß	
ORICAL COMMISSION	ì	
DRICAL COMMISSION	ſ	
RICAL COMMISSION)	
ICAL COMMISSION	R	
CAL COMMISSION	1	
CAL COMMISSION	r	
AL COMMISSION	'n	
I COMMISSION	Δ	
COMMISSION		
AOI22IMMO:	(
AOIPPIMMO	N	
AOIPPIMM	С	
AOI22IMN	N	
MISSIM	V	
AOI22IN	IN	
IOI22I	V	
NOI22	П	
JOIS	S	
NOI:	ĸ	
OV	ч	
М	ľ	
١	N	
	N	

JICTODI.	C RESOUR	CEC CIII	OVEV FOD

	HISTO	ORIC RESOURCES SURVEY FORM	
PROJECT#	35T	Local ID	04705998
County	TARRANT	City	FORT WORTH
Address	115 E. Exchange Avenue		

SECTION 1	
Basic Inventory	
Current Name Fincher's White Front Western Wear	
Historic Name Fort Worth Stock Yards Co. Commercial B	uilding/Stock Yards National Bank
Owner Information:	
	Status 04705998
Address 115 E. Exchange Avenue	City Fort Worth
	Zip 76164
Geographic Location: Latitude: 32.788954	Longitude: <u>-97.348152</u>
Legal Description (Lot/Block) Lot 10A	
Addition/Subdivision Fort Worth Stockyards Co. Subdivision	Year 35T
Property Type: □Building □Structure □Object □Site □	District
Current Designations:	
⊠NR District (Is property contributing? ⊠Yes □No)	
□NHL □NR □RTHL □OTHM □HTC □SAL [□Local □Other35T
Architect: 35T	uilder: Topeka Bridge & Land Co.
Construction Date: 1910 ⊠Actual □Estimated	Source: Tarrant County Tax Records, Tarrant County
Historic Resources Survey: Fort Worth, Near North Side and We	est Side, Westover Hills (1988)
Function	
Current Use: ☐ Agriculture ☐ Commerce/trade ☐	Defense □Domestic □Educational
□Government □Healthcare □Industry/Processing □	Recreation/Culture Religious Social
□Vacant □Other: 35T	· ·
Historic Use: □ Agriculture □ Commerce/trade □	Defense □Domestic □Educational
□Government □Healthcare □Industry/Processing □	Recreation/Culture
□Vacant □ Other: 35T	
Image Information	
Recorded by: KIP WRIGHT	Date Recorded: AUGUST 2015
Photo Data: ID# 35T To: 35T	Primary Image ID: 35T



TEXAS HISTORICAL COMMISSION HISTORIC RESOURCES SURVEY FORM Local ID 04705998 PROJECT# 35T TARRANT County City FORT WORTH Address 115 E. Exchange Avenue **SECTION 2 Architectural Description** General Architectural Description: Two-story stucco commercial building constructed on Marine Creek Bridge. Cast-iron balcony above corner entrance. 3-part commercial storefront with arched transom lights (covered). Roof features Missionstyle parapets and shed roof overhangs with modillions. Rustic, Faux Frontier porch with wood-shingle roof added in 1950s. ⊠ Additions, modifications, specify dates: □ Relocated, specify date, former location 35T and information of interest: Stylistic Influence(s) □Log traditional ☐Gothic Revival ☐ Pueblo Revival □International □ Shinale ☐ Greek Revival ☐ Romanesque Revival □Tudor Revival ☐ Spanish Colonial □ Post-war Modern □Italianate ☐ Folk Victorian □ Neo-Classical □ Prairie Ranch ☐ Second Empire □ Craftsman □ Commercial Style □ Colonial Revival ☐Beaux Arts □Eastlake ☐ Renaissance Revival ⊠Mission ☐ Art Deco ☐ No Style ☐ Exotic Revival □Moderne □Other □Queen Anne □Monterey Structural Details **Roof Form** □Gable □Hipped □Gambrel ⊠Shed □Mansard □ Pyramidal Other: 35T **Roof Materials** ☐Wood shingles □Tile ⊠Composition Shingles □Metal □Other: 35T **Wall Materials** ☐Terra Cotta □ Concrete □Brick ⊠ Stucco □Stone ☐Wood shingles Log □Glass ☐Metal: □Wood Siding ☐ Siding: Other 35T □Asbestos □Vinyl □Other: 35T **Windows** ⊠Fixed ⊠Wood Sash ☐Metal Sash □ Casement □Sliding □ Decorative Screenwork Other: 35T **Doors (Primary Entrance)** ☐Single door □ Double door ☐With transom ☐With sidelights □Other: 35T Plan □L-plan □T-plan ☐ Modified L-plan \square 2-room □ Open ☐ Center Passage □Bungalow □ Shotgun □Four Square □Irregular ⊠Rectangular □Other35T # of Stories: 2 □None □Partial □Full Basement: Chimneys Specify # 0 □Interior □ Exterior ☐ Corbelled Caps □Other: 35T □Brick □Stone □Stucco **PORCHES/CANOPIES** Form: ☐Flat Roof ☐ Hipped Roof ☐ Gable Roof □Inset ☐Other: 35T Support: ⊠Wood posts (plain) □Wood posts (turned) ☐ Masonry pier ☐ Fabricated metal ☐Box columns □Classical columns ☐ Tapered box supports ☐ Suspension cables □Other: 35T ☐ Suspension rods □ Spindlework □ Jigsawn trim Materials: □Metal $\boxtimes \mathsf{Wood}$ □Fabric □Other35T Ancillary Buildings (specify # and type) Shed 35T Garage 35T Barn 35T Other: 35T Landscape/Site Features ⊠Sidewalks □ Terracing □Drives □Well/cistern □Other: 35T □Gardens □Stone \square Wood □ Concrete □Brick □Other materials: 35T

TEXAS HISTORICAL COMMISSION HISTORIC RESOURCES SURVEY FORM PROJECT# Local ID 04705998 **TARRANT** City FORT WORTH County Address 115 E. Exchange Avenue **SECTION 3 Historical Information Associated Historical Context:** □Agriculture □Arts ⊠ Commerce □ Communication □ Education □ Exploration □Health ☐ Immigration/Settlement ☐ Planning/Development □Law/Government □Military □ Natural Resources ☐ Religion/Spirituality ☐ Social/Cultural ☐ Science/Technology □Transportation ☐Other: 35T Applicable National Register (NR) Criteria: Associated with events that have made a significant contribution to the broad pattern of our history □В Associated with the lives of persons significant in our past Embodies the distinctive characteristics of a type, period or method of construction or represents the work of a $\boxtimes C$ master, or possesses high artistic value, or represents a significant and distinguishable entity whose components lack individual distinctions Has yielded, or is likely to yield, information important in prehistory of history $\Box D$ Areas of Significance: Architecture, Commerce Period(s) of Significance: 1910-1962 Level of Significance: ⊠National □State □Local ⊠Location Integrity: ⊠Design **⊠Workmanship ⊠**Setting Most original features remain Integrity notes: Individually Eliqible? ⊠Yes □No □Undetermined Within Potential NR District? ⊠Yes \square No □Undetermined Is Property Contributing? ⊠Yes □No □Undetermined **Priority:** High level of integrity, located in core of □Medium □Low Explain: \boxtimes High (see manual for definitions) historic district Other Information Is prior documentation available ⊠Yes □No □Unknown □HABS □Other Type: ⊠Survey for this resource? Tarrant County Historic Resources Survey: Fort Worth, Near North Side and West Side,

Ouestions?

Documentation details

Contact Survey Coordinator History Programs Division, Texas Historical Commission 512/463-5853 history@thc.state.tx.us version 3/2013

Westover Hills (1988), Site #81



1	
ı	
F	
١	
ľ	
Δ	
۲	
ς	
ı	
H	
II	
Ç	
3	
Т	
r	
١	
Ę	
9	
ľ	
٥	
7	
Δ	
I	
۲	
ĭ	
۲	
1	
١.	
Л	
١	
u	
II	
L	
3	
ς	
I	
ſ	
N	
١	
ı	

HTS	W 1	റ	m	7	$\boldsymbol{\alpha}$	n	1	10	7	7	ГΤ	П	7	\sim	M/S	•	Ø.	TI	ĦĐ	77	71	nλ	7	m	n	7	ונ	۸
- I b	•		ш	411	4	к			\ .	,		к	4		Marie .		•		ш	•	V		Y	•		л	м	м

	HIST	JRIC RESOURCES SURVEY FORM	
PROJECT#	35T	Local ID	04705971
County	TARRANT	City	FORT WORTH
Address	118 E. Exchange Avenue		

SECTION 1	
Basic Inventory	
Current Name Riscky's Steakhouse	
Historic Name Fort Worth Stock Yards Commercial Buildin	ng/Saddle & Sirloin Club
Owner Information:	ig, sadalis a silisili sias
	Status 04705971
Address 113 Crestwood Drive (City Fort Worth
	Zip 76107
Geographic Location: Latitude: 32.788759	Longitude: -97.348171
Legal Description (Lot/Block) Lot 10B	
Addition/Subdivision Fort Worth Stockyards Co. Subdivision	Year 35T
Property Type: ⊠Building □Structure □Object □Site □	District
Current Designations:	
, , , , , , , , , , , , , , , , , , , ,	□Local □Other35T
Architect: 35T B	uilder: Topeka Bridge & Land Company
Construction Date: 1910 ⊠Actual □Estimated	Source: Tarrant County Tax Records, Tarrant County
Historic Resources Survey: Fort Worth, Near North Side and We	st Side, Westover Hills (1988)
Function	. , ,
Current Use: ☐ Agriculture ☐ Commerce/trade ☐	Defense □ Domestic □ Educational
	Recreation/Culture □Religious □Social
□Vacant □Other: 35T	· ·
Historic Use: ☐ Agriculture ☐ Commerce/trade ☐	Defense □Domestic □Educational
□Government □Healthcare □Industry/Processing □	Recreation/Culture □Religious □Social
□Vacant □Other: 35T	-
Image Information	
Recorded by: KIP WRIGHT	Date Recorded: AUGUST 2015
Photo Data: ID# 35T To: 35T	Primary Image ID: 35T



TEXAS HISTORICAL COMMISSION HISTORIC RESOURCES SURVEY FORM Local ID 04705971 PROJECT# 35T TARRANT City FORT WORTH County Address 118 E. Exchange Avenue **SECTION 2 Architectural Description** General Architectural Description: 2-story stucco commercial building constructed on Marine Creek Bridge. Roof features Mission-style parapets. Shed roof overhangs have modillions. Faux Frontier treatment added in 1950s. Hipped-roof porch w/wood-shingle roof. Corner entrance covered with wood-shingle siding. Board-and-batten siding. Wood-frame balconies. Gunfighter mannequin in balcony. ☐ Relocated, specify date, former location 35T and information of interest: Stylistic Influence(s) □Log traditional □ Shingle ☐Gothic Revival □ Pueblo Revival □International ☐Greek Revival ☐Romanesque Revival ☐Tudor Revival ☐ Spanish Colonial ☐ Post-war Modern ☐ Folk Victorian □ Prairie □Italianate □ Neo-Classical Ranch ☐ Second Empire □Colonial Revival ☐Beaux Arts □ Craftsman □Commercial Style \square No Style ☐ Art Deco □Eastlake ☐ Renaissance Revival **⊠** Mission □Queen Anne ☐ Exotic Revival □Monterey □Moderne □Other **Structural Details Roof Form** □Gable □Hipped □Gambrel ⊠Shed □Mansard □ Pyramidal Other: 35T **Roof Materials** ☐Wood shingles □Tile □Composition Shingles □Metal □Other: 35T **Wall Materials** □Brick ⊠Stucco □Stone ⊠Wood shingles □Log □Terra Cotta □ Concrete ☐Metal: ⊠Wood Sidina ☐ Siding: Other 35T □Glass □Asbestos □VinvI □Other: 35T Windows ⊠Fixed ⊠Wood Sash ☐ Metal Sash □ Casement □ Sliding □ Decorative Screenwork Other: 35T **Doors (Primary Entrance)** □ Double door ⊠Single door ☐With transom ☐With sidelights □Other: 35T Plan □L-plan □T-plan ☐ Modified L-plan □2-room ☐ Center Passage □ Open □Bungalow □Shotgun ☐Four Square □Irregular ⊠Rectangular □Other35T # of Stories: □None □Partial □Full 2 Basement: Chimneys Specify # 0 □Interior □ Exterior □Brick □Stone □Stucco ☐ Corbelled Caps □Other: 35T **PORCHES/CANOPIES** ☐Flat Roof ⊠Hipped Roof ☐Gable Roof □Other: 35T Form: ☐ Shed Roof □Inset ⊠Wood posts (plain) Support: □Wood posts (turned) ☐ Masonry pier ☐ Fabricated metal ☐Box columns ☐Classical columns ☐ Tapered box supports ☐ Suspension cables ☐Suspension rods □Spindlework □Jigsawn trim □Other: 35T □Other35T Materials: □Metal \boxtimes Wood □Fabric **Ancillary Buildings (specify # and type)** Garage 35T Barn 35T Shed 35T Other: 35T Landscape/Site Features **⊠**Sidewalks □ Terracing □Drives □Well/cistern □Gardens □Other: 35T □Stone \square Wood □ Concrete □Brick □Other materials: 35T

TEXAS HISTORICAL COMMISSION HISTORIC RESOURCES SURVEY FORM PROJECT# Local ID 04705971 TARRANT City FORT WORTH County Address 118 E. Exchange Avenue **SECTION 3 Historical Information Associated Historical Context:** □Agriculture □Arts ⊠ Commerce □ Communication □ Education □ Exploration □Health ☐ Immigration/Settlement ☐ Planning/Development □Law/Government □Military □ Natural Resources ☐ Religion/Spirituality ☐ Social/Cultural ☐ Science/Technology □Transportation ☐Other: 35T Applicable National Register (NR) Criteria: Associated with events that have made a significant contribution to the broad pattern of our history $\Box B$ Associated with the lives of persons significant in our past Embodies the distinctive characteristics of a type, period or method of construction or represents the work of a master, or possesses high artistic value, or represents a significant and distinguishable entity whose components $\boxtimes C$ lack individual distinctions $\Box D$ Has yielded, or is likely to yield, information important in prehistory of history Areas of Significance: Architecture, Commerce Period(s) of Significance: 1910-1962 Level of Significance: **⊠**National □State □Local Integrity: ⊠Location ⊠Design **⊠Workmanship** 2/3 of original features are visible - 1950s Faux Frontier elements now "historic" Integrity notes: Individually Eliqible? ⊠Yes □No □Undetermined Within Potential NR District? ⊠Yes \square No □Undetermined Is Property Contributing? ⊠Yes □No □Undetermined Priority: High integrity, located in core of historic □Medium □Low Explain: \boxtimes High (see manual for definitions) district Other Information Is prior documentation available ⊠Yes \square No □Unknown □HABS □Other Type: ⊠Survey for this resource? Tarrant County Historic Resources Survey: Fort Worth, Near North Side and West Side,

Questions?

Documentation details

Contact Survey Coordinator History Programs Division, Texas Historical Commission 512/463-5853 history@thc.state.tx.us version 3/2013

Westover Hills (1988), Site #82

TEXAS HISTORICAL COMMISSION real places telling real stories

www.thc.state.tx.us

Т
F
X
Δ
S
Н
41
S
Т
O
١.
1
ľ
И
١
C
C
۱
И
Λ
Λ
IS
З
Я
ľ
)
١
1

HISTORIC RESOURCES SURVEY FORM

HISTORIC RESOURCES SURVEIT FORM				
PROJECT#	35T	Local ID	03182479	
County	TARRANT	City	FORT WORTH	
Address	121 E. Exchange Avenue			

SECTION 1				
Basic Inventory				
Current Name Coliseum				
Historic Name Coliseum				
Owner Information:				
	Status 03182479			
	City Texas			
	Zip 76102			
Geographic Location: Latitude: 32.789247	Longitude: <u>-97.347681</u>			
Legal Description (Lot/Block) Lot 3				
Addition/Subdivision Truckers Subdivision	Year 35T			
Property Type: ⊠Building □Structure □Object □Site □District				
Current Designations:				
⊠NR District (Is property contributing? ⊠Yes □No)				
□NHL □NR □RTHL □OTHM □HTC □SAL □Local □Other35T				
Architects Berkley Brendt Builder: Texas Building Co. (Fort Worth) and Moravian				
	Construction Co. (Chicago)			
Construction Date: 1908 ⊠Actual □Estimated Source: Tarrant County Historic Resources Survey: Fort				
Worth, Near North Side and West Side, Westover Hills (1988)				
Function				
Current Use: ☐ Agriculture ☐ Commerce/trade ☐	Defense □Domestic □Educational			
□Government □Healthcare □Industry/Processing ⊠	Recreation/Culture □Religious □Social			
□Vacant □ Other: 35T	ů .			
Historic Use: ⊠Agriculture ⊠Commerce/trade □	Defense □Domestic □Educational			
□Government □Healthcare □Industry/Processing ⊠	Recreation/Culture □Religious ⊠Social			
□Vacant □ Other: 35T	•			
Image Information				
Recorded by: KIP WRIGHT	Date Recorded: AUGUST 2015			
Photo Data: ID# 35T To: 35T	Primary Image ID: 35T			



TEXAS HISTORICAL COMMISSION HISTORIC RESOURCES SURVEY FORM PROJECT# Local ID 03182479 35T TARRANT City FORT WORTH County Address 121 E. Exchange Avenue **SECTION 2 Architectural Description** General Architectural Description: Mission-style red-brick building with gray concrete cladding and concrete foundation. The façade has a one-story arcade across the front flanked on both sides by two-story office blocks. A large, segmental-arch window dominates the front gable. Side elevations have buttresses and rectangular windows topped by segmental-arch windows. A steel-truss roof structure is over 14,000 square feet of interior space. A glazed monitor roof provides interior light. ☐ Additions, modifications, specify dates: 35T ☐ Relocated, specify date, former location 35T and information of interest: Stylistic Influence(s) □Log traditional ☐Gothic Revival ☐ Pueblo Revival □International □ Shinale ☐ Greek Revival ☐ Romanesque Revival ☐Tudor Revival ☐ Spanish Colonial □ Post-war Modern □Italianate ☐ Folk Victorian □ Neo-Classical □ Prairie □Ranch ☐ Second Empire □ Craftsman □ Commercial Style □ Colonial Revival ☐Beaux Arts □Eastlake ☐ Renaissance Revival ⊠Mission ☐ Art Deco ☐ No Style □Queen Anne ☐ Exotic Revival □Monterey □Moderne □Other Structural Details **Roof Form** ⊠Gable □Hipped □Gambrel □Shed ☐ Flat w/ parapet □Mansard □ Pyramidal Other: 35T **Roof Materials** ☐Wood shingles ⊠Tile ☐ Composition Shingles □Metal □Other: 35T **Wall Materials** ☐Terra Cotta □ Concrete □Brick ⊠ Stucco □Stone ☐Wood shingles Log ☐ Siding: Other 35T □Glass □Vinyl ☐Metal: □Wood Siding □Asbestos □Other: 35T Windows ⊠Fixed ⊠Wood Sash ☐Metal Sash □ Casement □Sliding □ Decorative Screenwork Other: 35T **Doors (Primary Entrance)** ☐Single door □ Double door ☐With transom ☐With sidelights ☐Other: 35T Plan □L-plan □T-plan ☐ Modified L-plan \square 2-room □ Open ☐ Center Passage □Bungalow □ Shotgun ☐Four Square □Irregular ⊠Rectangular □Other35T Basement: # of Stories: 2 □None □Full Chimneys Specify # 0 □Interior □ Exterior ☐ Corbelled Caps □Other: 35T □Brick □Stone □Stucco **PORCHES/CANOPIES** Form: ☐Flat Roof ☐ Hipped Roof ☐ Gable Roof □Inset □Other: 35T Support: ☐Wood posts (plain) □Wood posts (turned) ☐ Fabricated metal ☐Box columns □Classical columns ☐ Tapered box supports ☐ Suspension cables ☐ Suspension rods □ Spindlework □ Jigsawn trim □Other: Arcade with round arches Materials: □Metal $\boxtimes \mathsf{Wood}$ □Fabric Ancillary Buildings (specify # and type) Shed 35T Garage 35T Barn 35T Other: Covered corral attached to rear Landscape/Site Features ⊠Sidewalks □ Terracing □Drives □Well/cistern □Other: 35T □Gardens □Stone \square Wood □ Concrete □Brick □Other materials: 35T

TEXAS HISTORICAL COMMISSION HISTORIC RESOURCES SURVEY FORM PROJECT# Local ID 03182479 TARRANT City FORT WORTH County Address 121 E. Exchange Avenue **SECTION 3 Historical Information Associated Historical Context:** ⊠Agriculture □Arts ⊠ Commerce □ Communication □ Education □ Exploration □Health ☐ Immigration/Settlement ☐ Planning/Development □Law/Government □Military □ Natural Resources ☐ Religion/Spirituality Social/Cultural ☐ Science/Technology □Transportation ☐Other: 35T Applicable National Register (NR) Criteria: Associated with events that have made a significant contribution to the broad pattern of our history $\Box B$ Associated with the lives of persons significant in our past Embodies the distinctive characteristics of a type, period or method of construction or represents the work of a master, or possesses high artistic value, or represents a significant and distinguishable entity whose components $\boxtimes C$ lack individual distinctions $\Box D$ Has yielded, or is likely to yield, information important in prehistory of history Areas of Significance: Agriculture, Architecture, Commerce, Entertainment/Recreation Period(s) of Significance: 1908-1962 Level of Significance: ⊠National □State □Local ⊠Location Integrity: ⊠Design **⊠**Materials **⊠Workmanship** High level of integrity, both interior and exterior Integrity notes: Individually Eliqible? ⊠Yes □No □Undetermined Within Potential NR District? ⊠Yes \square No □Undetermined Is Property Contributing? ⊠Yes □No □Undetermined **Priority:** □Medium □Low Explain: Landmark building in historic district \boxtimes High (see manual for definitions) Other Information Is prior documentation available ⊠Yes □No □Unknown □HABS Type: ⊠Survey ⊠Other for this resource?

Tarrant County Historic Resources Survey: Fort Worth, Near North Side and West Side,

Westover Hills (1988), Site #83; State Archeological Landmark; State Historical Marker

Ouestions?

Documentation details

Contact Survey Coordinator History Programs Division, Texas Historical Commission 512/463-5853 history@thc.state.tx.us version 3/2013



ī	
ı	
П	
Х	
1	
١	
ς	
ŀ	
9	
K	
۱	
Г	
n	
١	
Ö	
ı	
ſ	
ì	
Δ	
П	
C	
ĭ	
î	
۱	
V	
I	
V	
1	
ľ	
?	
ς	
П	
۲	
١	
١	
ı	

	пізі	ORIC RESOURCES SURVET FORM	
PROJECT#	35T	Local ID	06570348/06570356
County	TARRANT	City	FORT WORTH
Address	122-124 E. Exchange Avenue		

SECTION 1	
Basic Inventory	
Current Name Horse & Mule Barns	
Historic Name Horse & Mule Barns	
Owner Information:	
Name Stockyards Station Partnership	Status 06570348/06570356
Address PO Box 168	City Fort Worth
State Texas	Zip 76101
Geographic Location: Latitude: 32.788757	Longitude:97.347467
Legal Description (Lot/Block) Lots 1 & 2/Block 10A	
Addition/Subdivision Fort Worth Stockyards Co.	Year 35T
Property Type: ⊠Building □Structure □Object □Site □	□District
Current Designations:	
⊠NR District (Is property contributing? ⊠Yes □No)	
□NHL □NR □RTHL □OTHM □HTC □SAL	□Local □Other35T
Architect: Klipstein & Rathmann	Builder: James Stewart & Co.
Construction Date: 1911 ⊠Actual □Estimate	Source: Tarrant County Historic Resources Survey: Fort
Worth, Near North Side and West Side, Westover Hills (1988)	
Function	
Current Use: ☐ Agriculture ☐ Commerce/trade ☐	□Defense □Domestic □Educational
□Government □Healthcare □Industry/Processing □	☐Recreation/Culture ☐Religious ☐Social
□Vacant □Other: 35T	Ç
Historic Use: ⊠Agriculture ⊠Commerce/trade [□Defense □Domestic □Educational
☐Government ☐Healthcare ☐Industry/Processing ☐	□Recreation/Culture □Religious □Social
□Vacant □Other: 35T	
Image Information	
Recorded by: KIP WRIGHT	Date Recorded: AUGUST 2015
Photo Data: ID# 35T To: 35T	Primary Image ID: 35T



TEXAS HISTORICAL COMMISSION HISTORIC RESOURCES SURVEY FORM Local ID 06570348/06570356 PROJECT# 35T TARRANT County City FORT WORTH Address 122-124 E. Exchange Avenue **SECTION 2 Architectural Description** General Architectural Description: Horse & Mule Barns complex is two rectangular buildings perpendicular to E. Exchange Avenue. The gateway entrance to Mule Alley, located between the two buildings, is flanked by pyramidal roofed towers. Constructed of brick with front facades, facing E. Exchange Avenue, adorned with roughcast tan stucco. Brick facades facing Mule Alley have Mission-style parapets. ☐ Additions, modifications, specify dates: 35T ☐ Relocated, specify date, former location 35T and information of interest: Stylistic Influence(s) □Log traditional ☐Gothic Revival ☐ Pueblo Revival □International □ Shinale ☐ Greek Revival ☐ Romanesque Revival □Tudor Revival ☐ Spanish Colonial ☐ Post-war Modern □Italianate ☐ Folk Victorian □ Neo-Classical □ Prairie Ranch ☐ Second Empire □ Craftsman □ Commercial Style □ Colonial Revival ☐Beaux Arts □Eastlake ☐ Renaissance Revival ⊠Mission ☐ Art Deco ☐ No Style ☐ Exotic Revival □Moderne □Other □Queen Anne □Monterey Structural Details **Roof Form** □Gable □Hipped □Gambrel □Shed □Mansard □ Pyramidal Other: 35T **Roof Materials** ☐Wood shingles ⊠Tile ☐ Composition Shingles □Metal □Other: 35T **Wall Materials** ☐Terra Cotta □ Concrete ⊠Brick ⊠ Stucco □Stone ☐Wood shingles Log ☐ Siding: Other 35T □Glass □Vinyl ☐Metal: □Wood Siding □Asbestos □Other: 35T Windows □Fixed ⊠Wood Sash ⊠Metal Sash □ Casement □Sliding □ Decorative Screenwork Other: 35T **Doors (Primary Entrance)** ⊠Single door □ Double door ☐With transom ☐With sidelights □Other: 35T Plan □L-plan □T-plan ☐ Modified L-plan \square 2-room □ Open ☐ Center Passage □Bungalow □ Shotgun □Four Square □Irregular ⊠Rectangular □Other35T # of Stories: □None □Partial □Full 1 Basement: Chimneys Specify # 0 □Interior □ Exterior ☐ Corbelled Caps □Other: 35T □Brick □Stone □Stucco **PORCHES/CANOPIES** ⊠Other: NONE Form: ☐Shed Roof ☐ Hipped Roof ☐ Gable Roof □Inset Support: □Wood posts (plain) □Wood posts (turned) ☐ Masonry pier ☐ Fabricated metal ☐Box columns □Classical columns ☐ Tapered box supports ☐ Suspension cables ☐ Suspension rods □ Spindlework □ Jigsawn trim □Other: 35T Materials: □Metal \square Wood □Fabric □Other35T Ancillary Buildings (specify # and type) Shed 35T Garage 35T Barn 35T Other: 35T Landscape/Site Features ⊠Sidewalks □ Terracing □Drives □Well/cistern □Other: 35T □Gardens □Stone \square Wood □ Concrete □Brick □Other materials: 35T

Landscape Notes: 35T

TEXAS HISTORICAL COMMISSION HISTORIC RESOURCES SURVEY FORM PROJECT# Local ID 06570348/06570356 TARRANT City FORT WORTH County 122-124 E. Exchange Avenue Address **SECTION 3 Historical Information Associated Historical Context:** ⊠Agriculture □Arts ⊠ Commerce □ Communication □ Education □ Exploration □Health ☐ Immigration/Settlement ☐ Planning/Development □Law/Government □Military □ Natural Resources ☐ Religion/Spirituality ☐ Social/Cultural ☐ Science/Technology □Transportation ☐Other: 35T Applicable National Register (NR) Criteria: Associated with events that have made a significant contribution to the broad pattern of our history $\Box B$ Associated with the lives of persons significant in our past Embodies the distinctive characteristics of a type, period or method of construction or represents the work of a master, or possesses high artistic value, or represents a significant and distinguishable entity whose components $\boxtimes C$ lack individual distinctions $\Box D$ Has yielded, or is likely to yield, information important in prehistory of history Areas of Significance: Agriculture, Architecture, Commerce Period(s) of Significance: 1911-1962 Level of Significance: **⊠**National □State □Local Integrity: ⊠Location ⊠Design **⊠Workmanship ⊠** Association High level of historic integrity with features almost entirely intact Integrity notes: Individually Eliqible? ⊠Yes □No □Undetermined Within Potential NR District? ⊠Yes \square No □Undetermined Is Property Contributing? ⊠Yes □No □Undetermined Priority: □Medium □Low Landmark building in historic district \boxtimes High Explain: (see manual for definitions) Other Information Is prior documentation available ⊠Yes \square No □Unknown □HABS Type: ⊠Survey □ Other for this resource?

Tarrant County Historic Resources Survey: Fort Worth, Near North Side and West Side,

Questions?

Documentation details

Contact Survey Coordinator History Programs Division, Texas Historical Commission 512/463-5853 history@thc.state.tx.us version 3/2013

Westover Hills (1988), Site #85



1	
ı	
F	
١	
ľ	
Δ	
۲	
ς	
ı	
H	
II	
Ç	
3	
Т	
r	
١	
Ę	
9	
ľ	
۲	
7	
Δ	
I	
۲	
ĭ	
۲	
1	
١.	
Λ	
١	
u	
II	
L	
3	
ς	
I	
ſ	
N	
١	
П	

À	П	QI.	T.	റ	۱Т	T	C	Т) 1	\mathbf{n}	Q	C	•	П	ľ	7	•	וי	n	c		a	T	П	n	•	71	nh	17	W	റ	T	ונ	Α,	/
	пв	•			11 5	ч				M.	•		,			•			п.	Ν.	1	•		ш	ĸ	·		n.,	T .			л		·V	

	11151	ORIC RESOURCES SURVET FORM		
PROJECT#	35T	Local ID	03182479	
County	TARRANT	City	FORT WORTH	
Address	123 E. Exchange Avenue			

SECTION 1	
Basic Inventory	
Current Name Coliseum Ticket Office	
Historic Name Coliseum Ticket Office	
Owner Information:	
Name City of Fort Worth	Status 03182479
Address 1000 Throckmorton Street	City Texas
State Fort Worth	Zip 76102
Geographic Location: Latitude: 32.788998	Longitude:97.347693
Legal Description (Lot/Block) Lot 3	
Addition/Subdivision Truckers Subdivision	Year 35T
Property Type: ⊠Building □Structure □Object □Site □	District
Current Designations:	
⊠NR District (Is property contributing? ⊠Yes □No)	
□NHL □NR □RTHL □OTHM □HTC □SAL [□Local □Other35T
Architect: 35T	uilder: Harry B. Friedman
Construction Date: 1941 ⊠Actual □Estimated	Source: Tarrant County Historic Resources Survey: Fort
Worth, Near North Side and West Side, Westover Hills (1988)	
Function	
Current Use: ☐ Agriculture ☐ Commerce/trade ☐	Defense □Domestic □Educational
□Government □Healthcare □Industry/Processing □	Recreation/Culture □Religious □Social
□Vacant □Other: 35T	, and the second
Historic Use: ☐ Agriculture ☐ Commerce/trade ☐	Defense □Domestic □Educational
□Government □Healthcare □Industry/Processing □	Recreation/Culture □Religious □Social
□Vacant □ Other: 35T	
Image Information	
Recorded by: KIP WRIGHT	Date Recorded: AUGUST 2015
Photo Data: ID# 35T To: 35T	Primary Image ID: 35T



TEXAS HISTORICAL COMMISSION HISTORIC RESOURCES SURVEY FORM PROJECT# Local ID 03182479 35T County TARRANT City FORT WORTH Address 123 E. Exchange Avenue **SECTION 2 Architectural Description** General Architectural Description: Small, 1-story, 5-bay rectangular building with gable ends on first story; three-bay second-story center block with Mission parapet ends. Eaves have modillions. Brick and stucco cladding. Arcaded, inset porches on north and south elevations. Tile roofs restored some time after 1988; signage obscures second story ⊠ Additions, modifications, specify dates: windows ☐ Relocated, specify date, former location 35T and information of interest: Stylistic Influence(s) □Log traditional □ Shingle ☐Gothic Revival ☐ Pueblo Revival □International ☐Greek Revival ☐Romanesque Revival ☐Tudor Revival ☐ Spanish Colonial ☐ Post-war Modern ☐ Folk Victorian □ Prairie □Italianate □ Neo-Classical Ranch ☐ Second Empire □Colonial Revival ☐Beaux Arts □ Craftsman □Commercial Style \square No Style ☐ Art Deco □Eastlake ☐ Renaissance Revival **⊠** Mission □ Queen Anne ☐ Exotic Revival □Monterey □Moderne □Other **Structural Details Roof Form** ⊠Gable □Hipped □Gambrel □Shed ☐ Flat w/ parapet □Mansard □ Pyramidal Other: Second story has parapeted gables **Roof Materials** ☐Wood shingles ⊠Tile □Composition Shingles □Metal □Other: 35T **Wall Materials** ⊠Brick ☐Wood shingles ⊠Stucco □Stone □Log □Terra Cotta □ Concrete ☐Metal: ☐Wood Siding ☐ Siding: Other 35T □Glass □Asbestos □VinvI □Other: 35T Windows □Fixed ☐Wood Sash ⊠Metal Sash **⊠** Casement □ Sliding □ Decorative Screenwork Other: 35T **Doors (Primary Entrance)** □ Double door ☐Single door ☐With transom ☐With sidelights □Other: 35T Plan □L-plan □T-plan ☐ Modified L-plan \square 2-room ☐ Center Passage □ Open □Bungalow □Shotgun ☐Four Square □Irregular ⊠Rectangular □Other35T # of Stories: □None □Partial □Full 2 Basement: Chimneys Specify #35T □Interior □ Exterior □Brick □Stone □Stucco ☐ Corbelled Caps □Other: 35T **PORCHES/CANOPIES** ☐Flat Roof ☐ Hipped Roof ☐Gable Roof ⊠Other: Arcade Form: ☐ Shed Roof ⊠Inset Support: □Wood posts (plain) □Wood posts (turned) ☐ Fabricated metal ☐Box columns ☐Classical columns ☐ Tapered box supports ☐ Suspension cables ☐Suspension rods □Spindlework □Jigsawn trim □Other: Arcaded with round arches Materials: □Metal \square Wood □Fabric **Ancillary Buildings (specify # and type)** Garage 35T Barn 35T Shed 35T Other: 35T Landscape/Site Features **⊠**Sidewalks □ Terracing □Drives □Well/cistern □Gardens □Other: 35T □Stone \square Wood □ Concrete □Brick □Other materials: 35T

Landscape Notes: 35T

TEXAS HISTORICAL COMMISSION HISTORIC RESOURCES SURVEY FORM PROJECT# Local ID 03182479 TARRANT City FORT WORTH County Address 123 E. Exchange Avenue **SECTION 3 Historical Information Associated Historical Context:** □Agriculture □Arts ⊠ Commerce □ Communication □ Education □ Exploration □Health ☐ Immigration/Settlement ☐ Planning/Development □Law/Government □Military □ Natural Resources ☐ Religion/Spirituality ☐ Social/Cultural ☐ Science/Technology □Transportation ☐Other: 35T Applicable National Register (NR) Criteria: Associated with events that have made a significant contribution to the broad pattern of our history $\Box B$ Associated with the lives of persons significant in our past Embodies the distinctive characteristics of a type, period or method of construction or represents the work of a master, or possesses high artistic value, or represents a significant and distinguishable entity whose components $\boxtimes C$ lack individual distinctions $\Box D$ Has yielded, or is likely to yield, information important in prehistory of history Areas of Significance: Architecture, Commerce Period(s) of Significance: 1941-1962 Level of Significance: **⊠**National □State □Local Integrity: ⊠Location ⊠Design **⊠**Materials **⊠Workmanship ⊠**Setting **⊠** Association Building exhibits high level of historic integrity Integrity notes: Individually Eliqible? ⊠Yes □No □Undetermined Within Potential NR District? ⊠Yes \square No □Undetermined Is Property Contributing? ⊠Yes □No □Undetermined Priority: □Medium □Low Explain: Part of landmark Coliseum complex \boxtimes High (see manual for definitions) Other Information Is prior documentation available ⊠Yes \square No □Unknown □HABS Type: ⊠Survey □ Other for this resource?

Tarrant County Historic Resources Survey: Fort Worth, Near North Side and West Side,

Questions?

Documentation details

Contact Survey Coordinator History Programs Division, Texas Historical Commission 512/463-5853 history@thc.state.tx.us version 3/2013

Westover Hills (1988), Site #84



ī	13	VΔ	2	Н	IST	١D	Γ	Δ	cc	М	M	M	ΙIS	Ţ	П	U	١

HISTORIC	RESOUR	CEC CH	RVFV FOR

	HIS	STORIC RESOURCES SURVEY FORM	
PROJECT #	35T	Local ID	40617823
County	TARRANT	<u> </u>	FORT WORTH
Address	126 E. Exchange Avenue		

SECTION 1	
Basic Inventory	
Current Name Hyatt Place Historic Fort Worth Stockyards	
Historic Name Hyatt Place Historic Fort Worth Stockyards	
Owner Information:	
Name Stockyards Station Hotel Status 35T	
Address 10000N. Central Expressway #400 City Dallas	
State Texas Zip 75231	
Geographic Location: Latitude: 32.788115 Longitude: -97.346283	
Legal Description (Lot/Block) Lot 4/Block 10A	
Addition/Subdivision Fort Worth Stockyards Co. Subdivision Year 35T	
Property Type: ⊠Building □Structure □Object □Site □District	
Current Designations:	
⊠NR District (Is property contributing? □Yes ⊠No)	
□NHL □NR □RTHL □OTHM □HTC □SAL □Local □Other35T	
Architect: 35T Builder: 35T	
Construction Date: 2004 ⊠Actual □Estimated Source: Tarrant County Tax Records	
Function	
Current Use: □ Agriculture □ Commerce/trade □ Defense □ Domestic □ Educational	
□Government □Healthcare □Industry/Processing □Recreation/Culture □Religious □Social	
□Vacant □Other: 35T	
Historic Use: ☐ Agriculture ☐ Commerce/trade ☐ Defense ☐ Domestic ☐ Educational	
□Government □Healthcare □Industry/Processing □Recreation/Culture □Religious □Social	
□Vacant □Other: 35T	
Image Information	
Recorded by: KIP WRIGHT Date Recorded: AUGUST 2015	
Photo Data: ID# 35T To: 35T Primary Image ID: 35T	



TEXAS HISTORICAL COMMISSION HISTORIC RESOURCES SURVEY FORM PROJECT# Local ID 40617823 35T TARRANT County City FORT WORTH Address 126 E. Exchange Avenue **SECTION 2 Architectural Description** General Architectural Description: 5-story, 13-bay hotel with brick and stucco siding. Hipped roof features Mission-style parapets. Large 1-story Mission-style porte cochere in center bay of façade with round arches. ☐ Additions, modifications, specify dates: 35T ☐ Relocated, specify date, former location 35T and information of interest: Stylistic Influence(s) □Log traditional ☐Gothic Revival ☐ Pueblo Revival □ Shinale □International ☐Greek Revival ☐ Romanesque Revival ☐ Spanish Colonial ☐ Post-war Modern □Tudor Revival □Italianate ☐ Folk Victorian □ Neo-Classical □ Prairie □Ranch ☐ Second Empire ☐ Colonial Revival ☐Beaux Arts □ Craftsman ☐ Commercial Style □Eastlake ☐ Renaissance Revival ⊠Mission ☐ Art Deco ☐ No Style □Queen Anne ☐ Exotic Revival □Monterey □Moderne □Other **Structural Details** Roof Form ☐ Flat w/ parapet □Gable ⊠Hipped □Gambrel □Shed □Mansard □ Pyramidal Other: 35T **Roof Materials** □Wood shingles ⊠Tile □Composition Shingles □Metal ⊠Other: Metal tile Wall Materials ⊠Brick ⊠Stucco □Stone ☐Wood shingles Log □Terra Cotta □ Concrete ☐ Siding: Other 35T ☐Metal: □Wood Siding □ Glass □Asbestos □Vinyl □Other: 35T **Windows** \boxtimes Fixed □ Double Hung □Wood Sash □ Casement □ Decorative Screenwork □ Sliding Other: 35T **Doors (Primary Entrance)** ☐With sidelights ☐Single door □ Double door □With transom □Other: 35T Plan □L-plan □T-plan ☐ Modified L-plan \square 2-room ☐ Center Passage □ Open □Bungalow □Shotgun □Irregular ☐ Four Square ⊠ Rectangular □Other35T # of Stories: Basement: □None □ Partial □Full Chimneys Specify # 0 □Interior □ Exterior □Brick □Stone □Stucco ☐ Corbelled Caps □Other: 35T PORCHES/CANOPIES Form: ☐ Shed Roof ☐ Hipped Roof ☐ Gable Roof □Inset □Other: 35T Support: □Wood posts (plain) □Wood posts (turned) ☐ Fabricated metal ⊠Masonry pier ☐Box columns ⊠Classical columns ☐ Tapered box supports ☐ Suspension cables □Other: 35T ☐Suspension rods □ Spindlework □ Jigsawn trim Materials: □Metal \square Wood □Fabric Ancillary Buildings (specify # and type) Garage 35T Barn 35T Shed 35T Other: 35T Landscape/Site Features ⊠ Sidewalks □Drives □Well/cistern ⊠Gardens □Other: 35T □ Terracing □Stone \square Wood □ Concrete □Brick □Other materials: 35T

Landscape Notes: 35T

TEXAS HISTORICAL COMMISSION HISTORIC RESOURCES SURVEY FORM PROJECT# Local ID 40617823 City FORT WORTH TARRANT County Address 126 E. Exchange Avenue **SECTION 3 Historical Information Associated Historical Context:** □Agriculture □Arts ⊠ Commerce □ Communication □ Education □ Exploration □Health ☐ Immigration/Settlement ☐ Planning/Development □Law/Government □Military □ Natural Resources ☐ Religion/Spirituality ☐ Social/Cultural ☐ Science/Technology □Transportation ☐Other: 35T Applicable National Register (NR) Criteria: Associated with events that have made a significant contribution to the broad pattern of our history $\Box B$ Associated with the lives of persons significant in our past Embodies the distinctive characteristics of a type, period or method of construction or represents the work of a $\boxtimes C$ master, or possesses high artistic value, or represents a significant and distinguishable entity whose components lack individual distinctions Has yielded, or is likely to yield, information important in prehistory of history $\Box D$ Areas of Significance: Architecture/Commerce Period(s) of Significance: N/A Level of Significance: □National □State □Local Integrity: ⊠Location ⊠Design **⊠Workmanship ⊠**Setting Integrity notes: 35T Individually Eliqible? □Yes $\boxtimes No$ □Undetermined Within Potential NR District? ⊠Yes \square No □Undetermined Is Property Contributing? □Yes $\boxtimes No$ □Undetermined **Priority:** □Medium $\boxtimes Low$ Non-historic building □High Explain: (see manual for definitions) Other Information Is prior documentation available □Yes $\boxtimes No$ □Unknown Type: □HABS □Survey □ Other for this resource?

Ouestions?

Documentation details

Contact Survey Coordinator History Programs Division, Texas Historical Commission 512/463-5853 history@thc.state.tx.us version 3/2013

35T



ı	
Τ	
F	
٥	
ľ	
Δ	
ß	
٠	
H	
1	
¢	
١	
Т	
r	
١	
R	
1	
ľ	
٦	
٨	
۱	
(
٦	
ſ	
١	
٨	
Л	
١	
Λ	
П	
ς	
ı	
:	
1	
٥	
۱	
N	

À	П	QI.	T.	റ	۱Т	T	C	Т) 1	\mathbf{n}	Q	C	•	П	ľ	7	•	וי	n	c		a	T	П	n	•	71	nh	17	W	റ	T	ונ	Α,	/
	пв	•			11 5	ч				M.	•		,			•			п.	Ν.	1	•		ш	ĸ	·		n.,	T .			л		·V	

	11151	ORIC RESOURCES SURVET FORM		
PROJECT#	35T	Local ID	06570364	
County	TARRANT	City	FORT WORTH	
Address	130 E. Exchange Avenue			

SECTION 1	
Basic Inventory	
Current Name Stockyards Visitors Center	
Historic Name Stockyards Visitors Center	
Owner Information:	
· · · · · · · · · · · · · · · · · · ·	atus 35T
Address 13191 Crossroads Pkwy N #6th Cit	
State California Zip	
Geographic Location: Latitude: 32.788647	Longitude:97.346249
Legal Description (Lot/Block) Lot 3A/Block 10A	
Addition/Subdivision Fort Worth Stockyards Co	Year 35T
Property Type: ⊠Building □Structure □Object □Site □D	District
Current Designations:	
⊠NR District (Is property contributing? ☐Yes ☒No)	
□NHL □NR □RTHL □OTHM □HTC □SAL □I	Local □Other35T
Architect: 35T Bui	ilder: 35T
Construction Date: 1992 ⊠Actual □Estimated	Source: Date indicated on parapet of front façade
Function	
Current Use: ☐ Agriculture ☐ Commerce/trade ☐ D	efense
□Government □Healthcare □Industry/Processing ⊠R	ecreation/Culture □Religious □Social
□Vacant □Other: 35T	•
Historic Use: □ Agriculture □ Commerce/trade □ D	efense
□Government □Healthcare □Industry/Processing ⊠R	ecreation/Culture □Religious □Social
□Vacant □Other: 35T	•
Image Information	
Recorded by: KIP WRIGHT	Date Recorded: AUGUST 2015
Photo Data: ID# 35T To: 35T	Primary Image ID: 35T



TEXAS HISTORICAL COMMISSION HISTORIC RESOURCES SURVEY FORM Local ID 06570364 PROJECT# 35T TARRANT County City FORT WORTH Address 130 E. Exchange Avenue **SECTION 2 Architectural Description** General Architectural Description: Building has 1-story, 5-bay front block with 1-story hipped roof round-arch arcaded porch. 2-story hipped-roof rear block. Façade features twin hipped roof towers with Mission style pediment in between. Building is modern caricature of historic Fort Worth Livestock Exchange (1902) building located across the street. ☐ Additions, modifications, specify dates: 35T ☐ Relocated, specify date, former location 35T and information of interest: Stylistic Influence(s) □Log traditional ☐Gothic Revival □ Pueblo Revival □International □ Shinale ☐ Greek Revival ☐ Romanesque Revival □Tudor Revival ☐ Spanish Colonial ☐ Post-war Modern □Italianate ☐ Folk Victorian □ Neo-Classical □ Prairie Ranch ☐ Second Empire □ Craftsman □ Commercial Style □ Colonial Revival ☐Beaux Arts □Eastlake ☐ Renaissance Revival ⊠Mission ☐ Art Deco ☐ No Style ☐ Exotic Revival □Moderne □Other □Queen Anne □Monterey Structural Details **Roof Form** □Gable ⊠Hipped □Gambrel □Shed ☐ Flat w/ parapet □Mansard □ Pyramidal Other: 35T **Roof Materials** ☐Wood shingles ⊠Tile ☐ Composition Shingles □Metal □Other: 35T **Wall Materials** ☐Terra Cotta □ Concrete □Brick ⊠ Stucco □Stone ☐Wood shingles Log □Glass ☐Metal: □Wood Siding ☐ Siding: Other 35T □Asbestos □Vinyl □Other: 35T **Windows** ⊠Fixed ☐Wood Sash ⊠Metal Sash □ Casement □Sliding □ Decorative Screenwork Other: 35T **Doors (Primary Entrance)** ☐ Double door ☐With transom ☐With sidelights ⊠Single door ☐Other: 35T Plan □L-plan □T-plan ☐ Modified L-plan □2-room □ Open ☐ Center Passage □Bungalow □ Shotgun ☐Four Square □Irregular ⊠Rectangular □ Other # of Stories: 1 and 2 □None □Partial □Full Basement: Chimneys Specify # 0 □Interior □ Exterior ☐ Corbelled Caps □Other: 35T □Brick □Stone □ Stucco **PORCHES/CANOPIES** Form: ☐ Shed Roof ☐Flat Roof ⊠Hipped Roof ☐ Gable Roof □Inset ☐Other: 35T Support: □Wood posts (plain) □Wood posts (turned) ☐ Fabricated metal ☐Box columns □Classical columns ☐ Tapered box supports ☐ Suspension cables ⊠Other: Round-arch arcade ☐ Suspension rods □ Spindlework □ Jigsawn trim Materials: □Metal \square Wood □Fabric ⊠Other Stucco Ancillary Buildings (specify # and type) Shed 35T Garage 35T Barn 35T Other: 35T Landscape/Site Features ⊠Sidewalks □ Terracing □Drives □Well/cistern □Other: 35T ⊠Gardens □Stone \square Wood □ Concrete □Brick ⊠Other materials: brick walls

Landscape Notes: 35T

TEXAS HISTORICAL COMMISSION HISTORIC RESOURCES SURVEY FORM PROJECT# Local ID 06570364 TARRANT City FORT WORTH County Address 130 E. Exchange Avenue **SECTION 3 Historical Information Associated Historical Context:** □Agriculture ⊠Architecture □Arts ⊠ Commerce □ Communication □ Education □ Exploration □Health ☐ Immigration/Settlement ☐ Planning/Development □Law/Government □Military □ Natural Resources ☐ Religion/Spirituality Social/Cultural ☐ Science/Technology □Transportation ☐Other: 35T Applicable National Register (NR) Criteria: Associated with events that have made a significant contribution to the broad pattern of our history $\Box B$ Associated with the lives of persons significant in our past Embodies the distinctive characteristics of a type, period or method of construction or represents the work of a $\boxtimes C$ master, or possesses high artistic value, or represents a significant and distinguishable entity whose components lack individual distinctions $\Box D$ Has yielded, or is likely to yield, information important in prehistory of history Areas of Significance: Architecture, Commerce, Entertainment/Recreation 35T Period(s) of Significance: N/A Level of Significance: □National □State □Local Integrity: ⊠Location ⊠Design **⊠Workmanship ⊠**Setting Integrity notes: 35T Individually Eliqible? □Yes $\boxtimes No$ □Undetermined Within Potential NR District? ⊠Yes □No □Undetermined Is Property Contributing? □Yes $\boxtimes No$ □Undetermined **Priority:** □Medium $\boxtimes Low$ Not NRHP-eligible until 2042. □High Explain: (see manual for definitions) Other Information Is prior documentation available ⊠No □Unknown □Other □Yes Type: □HABS □Survey for this resource?

Ouestions?

Documentation details

Contact Survey Coordinator History Programs Division, Texas Historical Commission 512/463-5853 history@thc.state.tx.us version 3/2013

35T



			TEXAS HISTOR	RICAL COMMI	ISSION		
HISTORIC RESOURCES SURVEY FORM							
PROJECT#	35T				Local	ID 00973807	
County	TARRAN'				C	City FORT WOR	RTH
Address	131 E. Ex	change Avenue					
SECTION 1							
Basic Inven	torv						
Current Nam	•	Fort Worth Li	ve Stock Exchange				
Historic Nam			ve Stock Exchange				
Owner Infor			<u> </u>				
Name F	lickman	Investments L	TD	Status	00973807		
		np Bowie Blvd	#600	City	Fort Worth		
	exas			Zip	76116		
Geographic			32.789221		Longitude:	-97.3467	14
Legal Descr	• `		t 1/Block 10R				0.77
Addition/Sub			Stockyards Co. Subdivision			Year	35T
	•	•	ucture □Object □Site	□District	•		
Current Des	_		Caro Myra DNA				
		perty contribu	•				
		RTHL DO	THM □HTC □SAL	Local	□Other35T		
Architect: 3					William Brice(,	
Construction		1902	⊠Actual □Estima		ce: Tarrant Co	unty Historic F	Resources Survey: Fort
	North Si	de and West	Side, Westover Hills (1988	3)			
Function		A	NO				
Current Use		Agriculture	⊠Commerce/trade	□Defens	-	□Domestic	□Educational
□Governme		Healthcare	☐ Industry/Processing	⊔Recrea	tion/Culture	□Religious	□Social
□Vacant		Other: 35T					
Historic Use		Agriculture	⊠Commerce/trade	□Defens		□Domestic	□Educational
□Governme		Healthcare	□ Industry/Processing	□Recrea	tion/Culture	□Religious	□Social
□Vacant		Other: 35T					
Image Infor				1			
Recorded by		WRIGHT			e Recorded: A		
Photo Data:	ID# 3	5T	To: 35T	Prir	nary Image ID	: 35T	74
				Market J.		1	
				100			
				Salar.			Si di Si
					76		
		The state of the s	and the second	The water			
			The House of the State of the S				
			STACK EXC	uge?			

TEXAS HISTORICAL COMMISSION HISTORIC RESOURCES SURVEY FORM PROJECT# Local ID 00973807 35T TARRANT County City FORT WORTH Address 131 E. Exchange Avenue **SECTION 2 Architectural Description** General Architectural Description: Large, U-plan, two-story Mission Revival style building. Brick building with stucco exterior. Mission style parapets and octagonal cupolas adorn the red tile roof. One-story round-arch arcade connects two front wings and creates inner courtyard for center of façade. ⊠ Additions, modifications, specify dates: Renovated 1977-78 □ Relocated, specify date, former location 35T and information of interest: Stylistic Influence(s) □Log traditional ☐Gothic Revival □ Pueblo Revival □International □ Shinale ☐ Greek Revival ☐ Romanesque Revival □Tudor Revival ☐ Spanish Colonial ☐ Post-war Modern □Italianate ☐ Folk Victorian □ Neo-Classical □ Prairie Ranch ☐ Second Empire □ Craftsman □ Commercial Style □ Colonial Revival ☐Beaux Arts □Eastlake ☐ Renaissance Revival ⊠Mission ☐ Art Deco ☐ No Style ☐ Exotic Revival □Moderne □Other □Queen Anne □Monterey Structural Details **Roof Form** □Gable ⊠Hipped □Gambrel □Shed ☐ Flat w/ parapet □Mansard □ Pyramidal Other: 35T **Roof Materials** ☐Wood shingles ⊠Tile ☐ Composition Shingles □Metal □Other: 35T **Wall Materials** ☐Terra Cotta □ Concrete ⊠Brick ⊠ Stucco □Stone ☐Wood shingles Log ☐ Siding: Other 35T □Glass □Vinyl ☐Metal: □Wood Siding □Asbestos □Other: 35T **Windows** □Fixed ⊠Wood Sash ⊠Metal Sash **⊠**Casement □Sliding □ Decorative Screenwork Other: 35T **Doors (Primary Entrance)** ☐ Double door ☐With transom ☐Single door ☐With sidelights ☐Other: 35T Plan □L-plan □T-plan ☐ Modified L-plan \square 2-room □ Open ☐ Center Passage □Bungalow □ Shotgun ☐Four Square □Irregular Rectangular ⊠Other U plan # of Stories: 2 □None □Partial □Full Basement: Chimneys Specify # 0 □Interior □ Exterior ☐ Corbelled Caps □Other: 35T □Brick □Stone □ Stucco **PORCHES/CANOPIES** Form: ☐ Shed Roof ☐Flat Roof ☐ Hipped Roof ☐ Gable Roof ⊠Inset Support: □Wood posts (plain) □Wood posts (turned) ☐ Fabricated metal ☐Box columns ⊠Classical columns ☐ Tapered box supports ☐ Suspension cables □Other: 35T ☐ Suspension rods □ Spindlework □ Jigsawn trim □Other35T Materials: □Metal \square Wood □Fabric Ancillary Buildings (specify # and type) Other: Concrete block auction bldg. & 2 Garage 35T Barn 35T Shed 35T small office/storage bldgs. on rear NE corner Landscape/Site Features ⊠Sidewalks □ Terracing □Drives □Well/cistern □Gardens □Other: 35T □Stone \square Wood □Other materials: 35T □ Concrete □Brick Landscape Notes: 35T

TEXAS HISTORICAL COMMISSION HISTORIC RESOURCES SURVEY FORM PROJECT# Local ID 00973807 TARRANT City FORT WORTH County Address 131 E. Exchange Avenue **SECTION 3 Historical Information Associated Historical Context:** ⊠Agriculture □Arts ⊠ Commerce □ Communication □ Education □ Exploration □Health ☐ Immigration/Settlement ☐ Planning/Development □Law/Government □Military □ Natural Resources ☐ Religion/Spirituality ☐ Social/Cultural ☐ Science/Technology □Transportation ☐Other: 35T Applicable National Register (NR) Criteria: Associated with events that have made a significant contribution to the broad pattern of our history $\Box B$ Associated with the lives of persons significant in our past Embodies the distinctive characteristics of a type, period or method of construction or represents the work of a master, or possesses high artistic value, or represents a significant and distinguishable entity whose components $\boxtimes C$ lack individual distinctions $\Box D$ Has yielded, or is likely to yield, information important in prehistory of history Areas of Significance: Agriculture, Architecture, Commerce Period(s) of Significance: 1902-1962 Level of Significance: **⊠**National □State □Local Integrity: ⊠Location ⊠Design **⊠**Materials **⊠Workmanship ⊠** Association High level of historical and architectural integrity Integrity notes: Individually Eliqible? ⊠Yes □No □Undetermined Within Potential NR District? ⊠Yes \square No □Undetermined Is Property Contributing? ⊠Yes □No □Undetermined Priority: □Medium □Low Explain: Landmark building \boxtimes High (see manual for definitions) Other Information Is prior documentation available ⊠Yes □No □Unknown □HABS Type: ⊠Survey □ Other for this resource?

Tarrant County Historic Resources Survey: Fort Worth, Near North Side and West Side,

Westover Hills (1988), Site #86; Recorded Texas Historic Landmark (1968)

Questions?

Documentation details

Contact Survey Coordinator History Programs Division, Texas Historical Commission 512/463-5853 history@thc.state.tx.us version 3/2013



		TEXAS HISTORI	CAL COMMI	SSION				
HISTORIC RESOURCES SURVEY FORM								
PROJECT#	35T			Loca				
County Address	TARRANT 131-A E. Exchange Avenue				City FORT WORTH			
-	TOT A E. Exonange Avenue							
SECTION 1								
Basic Inven								
Current Nam								
Historic Nam								
Owner Inforr Name F	nation: lickman Investments L	TD	Status	35T				
	777 Camp Bowie Blvd		City	Fort Worth				
	exas		Zip	76116				
Geographic		32.789840	•	Longitude:	-97.347045			
0		t 1/Block 10R						
Addition/Sub		Stockyards Co. Subdivision			Year 3	5T		
	pe: ⊠Building □Stru	ıcture □Object □Site	□District					
Current Des		ting No. DNo.						
	t (Is property contribu	_		□ O4l =053	-			
□NHL □ Architect: 3	NR RTHL 01	THM □HTC □SAL	□Local Builder:	☐Other35	<u> </u>			
Construction								
Function	ii Date. 551		.eu Souit	. c .				
Current Use	:: □Agriculture	□Commerce/trade	□Defense	 e	□Domestic	□Educational		
□Governme	•	☐ Industry/Processing	□Recrea	tion/Culture	□Religious	□Social		
⊠Vacant	□Other: 35T	,			Ü			
Historic Use	e: □Agriculture	⊠Commerce/trade	□Defense	e	□Domestic	□Educational		
□Governme	-	☐ Industry/Processing	□Recrea	tion/Culture	□Religious	□Social		
□Vacant	□Other: 35T				_			
Image Infor								
Recorded by					AUGUST 2015			
Photo Data:	ID# 35T	To: 35T	Prin	nary Image ID): 35T 			
			+					



TEXAS HISTORICAL COMMISSION HISTORIC RESOURCES SURVEY FORM PROJECT# Local ID 00973807-A 35T TARRANT County City FORT WORTH Address 131-A E. Exchange Avenue **SECTION 2 Architectural Description** General Architectural Description: 1-story, 2-bay hipped roof building with exposed rafter ends and stucco cladding. Front window has marble sill/table. ☐ Additions, modifications, specify dates: 35T ☐ Relocated, specify date, former location 35T and information of interest: Stylistic Influence(s) □Log traditional ☐Gothic Revival ☐ Pueblo Revival □ Shinale □International ☐Greek Revival ☐ Romanesque Revival ☐ Spanish Colonial ☐ Post-war Modern □Tudor Revival □Italianate ☐ Folk Victorian □ Neo-Classical □ Prairie □Ranch □ Commercial Style ☐ Second Empire ☐ Colonial Revival ☐Beaux Arts **⊠**Craftsman □Eastlake ☐ Renaissance Revival ☐Mission ☐ Art Deco ☐ No Style □Queen Anne ☐ Exotic Revival □Monterey □Moderne □Other **Structural Details** Roof Form ☐ Flat w/ parapet □Gable ⊠Hipped □Gambrel □Shed □Mansard □ Pyramidal Other: 35T **Roof Materials** □Wood shingles □Tile □Metal □Other: 35T Wall Materials □Brick ⊠Stucco □Stone ☐Wood shingles Log □Terra Cotta □ Concrete ☐ Siding: Other 35T ☐Metal: □Wood Siding □ Glass □Asbestos □Vinyl □Other: 35T **Windows** ⊠Fixed ☐ Metal Sash □ Casement □ Decorative Screenwork □ Sliding Other: 35T **Doors (Primary Entrance)** ⊠Single door ☐ Double door □With sidelights ☐With transom □Other: 35T Plan □L-plan □T-plan ☐ Modified L-plan \square 2-room ☐ Center Passage □ Open □Bungalow □Shotgun □Irregular ☐ Four Square ⊠ Rectangular □Other35T # of Stories: Basement: □None □ Partial □Full Chimneys Specify # 0 □Interior □ Exterior □Brick □Stone □Stucco ☐ Corbelled Caps □Other: 35T PORCHES/CANOPIES Form: ☐ Shed Roof □Flat Roof ☐ Hipped Roof ☐ Gable Roof □Inset **⊠Other:** NONE Support: □Wood posts (plain) □Wood posts (turned) ☐ Fabricated metal ☐ Masonry pier ☐Box columns □Classical columns ☐ Tapered box supports ☐ Suspension cables ☐Suspension rods □ Spindlework □ Jigsawn trim □Other: 35T Other35T Materials: □Metal \square Wood □Fabric Ancillary Buildings (specify # and type) Garage 35T Barn 35T Other: 35T Shed 35T Landscape/Site Features ⊠ Sidewalks □ Drives □Well/cistern □Gardens □Other: 35T □ Terracing

□Stone

Landscape Notes: 35T

 \square Wood

□ Concrete

□Brick

□Other materials: 35T

TEXAS HISTORICAL COMMISSION HISTORIC RESOURCES SURVEY FORM PROJECT# Local ID 00973807-A TARRANT City FORT WORTH County Address 131-A E. Exchange Avenue **SECTION 3 Historical Information Associated Historical Context:** □Agriculture ⊠Architecture □Arts ⊠ Commerce □ Communication □ Education □ Exploration □Health ☐ Immigration/Settlement ☐ Planning/Development □Law/Government □Military □ Natural Resources ☐ Religion/Spirituality ☐ Social/Cultural ☐ Science/Technology □Transportation ☐Other: 35T Applicable National Register (NR) Criteria: Associated with events that have made a significant contribution to the broad pattern of our history □В Associated with the lives of persons significant in our past Embodies the distinctive characteristics of a type, period or method of construction or represents the work of a $\boxtimes C$ master, or possesses high artistic value, or represents a significant and distinguishable entity whose components lack individual distinctions Has yielded, or is likely to yield, information important in prehistory of history $\Box D$ Areas of Significance: Architecture, Commerce Period(s) of Significance: Up to 1962 Level of Significance: ⊠National □State □Local ⊠Location Integrity: ⊠Design **⊠Workmanship ⊠**Setting High level of integrity Integrity notes: Individually Eliqible? ⊠Yes □No □Undetermined Within Potential NR District? ⊠Yes □No □Undetermined Is Property Contributing? ⊠Yes □No □Undetermined **Priority:** Part of landmark Stock Exchange □Medium □Low Explain: ⊠High (see manual for definitions) complex Other Information Is prior documentation available □Unknown □Other □Yes $\boxtimes No$ Type: □HABS □Survey

Ouestions?

for this resource?

Documentation details

Contact Survey Coordinator History Programs Division, Texas Historical Commission 512/463-5853 history@thc.state.tx.us version 3/2013

35T



ī	
ı	
П	
Х	
1	
١	
ς	
ŀ	
9	
K	
١	
Г	
n	
١	
Ö	
ı	
ſ	
ì	
Δ	
П	
C	
ĭ	
î	
۱	
V	
I	
V	
1	
ľ	
?	
ς	
П	
۲	
١	
١	
ı	

	HISTORIC RESOURCES SURVETTOR	141	
PROJECT#	35T I	Local ID	06570372-A
County	TARRANT	City	FORT WORTH
Address	157 E. Exchange Avenue (Railroad Turntable)	•	

SECTION 1	
Basic Inventory	
Current Name Railroad Turntable	
Historic Name Railroad Turntable	
Owner Information:	
Name Maples Oday and Assoc. Inc. Status 35T	
Address P.O. Box 168 City Fort Worth	
State Texas Zip 76101	
Geographic Location:Latitude:32.789450Longitude:-97.345540	
Legal Description (Lot/Block) Lot 1a, Block 10r	
Addition/Subdivision Fort Worth Stockyards Co. Year 35T	
Property Type: ☐Building ☑Structure ☐Object ☐Site ☐District	
Current Designations:	
□NHL □NR □RTHL □OTHM □HTC □SAL □Local □Other35T	
Architect: 35T Builder: 35T	
Construction Date: 1990 □ Actual □ Estimated Source: Tarrant County Tax Records	
Function	
Current Use: □ Agriculture □ Commerce/trade □ Defense □ Domestic □ Educational	
□Government □Healthcare □Industry/Processing □Recreation/Culture □Religious □Social	
□Vacant ⊠Other: Transportation	
Historic Use: □ Agriculture □ Commerce/trade □ Defense □ Domestic □ Educational	
□Government □Healthcare □Industry/Processing □Recreation/Culture □Religious □Social	
□Vacant ⊠Other: Transportation	
Image Information	
Recorded by: KIP WRIGHT Date Recorded: JANUARY 2016	
Photo Data: ID# 35T To: 35T Primary Image ID: 35T	



TEXAS HISTORICAL COMMISSION HISTORIC RESOURCES SURVEY FORM Local ID 06570372-A PROJECT# 35T TARRANT County City FORT WORTH 157 E. Exchange Avenue (Railroad Turntable) Address **SECTION 2 Architectural Description** General Architectural Description: Railroad turntable constructed with brick and concrete basin. ☐ Additions, modifications, specify dates: 35T □ Relocated, specify date, former location 35T and information of interest: Stylistic Influence(s) □Log traditional ☐Gothic Revival ☐ Pueblo Revival □ Shingle □International ☐Greek Revival ☐Romanesque Revival □Tudor Revival ☐ Spanish Colonial ☐ Post-war Modern ☐ Folk Victorian □Prairie □Ranch □Italianate □ Neo-Classical ☐ Second Empire □Colonial Revival □ Craftsman □ Commercial Style □ Beaux Arts □Eastlake ☐ Renaissance Revival ☐Mission ☐ Art Deco □Queen Anne ☐ Exotic Revival □Monterey □Moderne □Other **Structural Details Roof Form** □Gable □Hipped □Gambrel □Shed ☐ Flat w/ parapet □Mansard □ Pyramidal Other: N/A **Roof Materials** □Wood shingles □Tile □Composition Shingles □Metal □Other: 35T **Wall Materials** ⊠Brick □Stucco □Stone ☐Wood shingles □Log ☐Terra Cotta **⊠** Concrete ☐ Siding: Other 35T ☐Metal: □Wood Siding □Glass □Asbestos □Vinyl □Other: 35T **Windows** □Fixed □ Double Hung ☐Wood Sash ☐ Metal Sash □ Casement □ Sliding ☐ Decorative Screenwork Other: Window openings covered with plywood **Doors (Primary Entrance)** ☐Single door ☐ Double door □With transom □With sidelights ⊠Other: N/A Plan □L-plan □T-plan ☐ Modified L-plan \square 2-room □ Open ☐ Center Passage □Bungalow □Shotgun ☐ Four Square □Rectangular □Irregular ⊠Other N/A __ Partial # of Stories: N/A Basement: □None □Full Chimneys Specify # 0 □Interior □ Exterior □Brick □Stone □Stucco ☐ Corbelled Caps □Other: 35T **PORCHES/CANOPIES** ☐Shed Roof ☐Flat Roof ☐ Hipped Roof ☐Gable Roof ⊠Other: N/A Form: □Inset ☐Wood posts (plain) □Wood posts (turned) Support: ☐ Masonry pier ☐ Fabricated metal ☐Box columns ☐ Classical columns ☐ Tapered box supports ☐ Suspension cables □Spindlework □ Jigsawn trim □Other: 35T ☐ Suspension rods □Metal □Wood □Fabric ⊠Other N/A Materials: **Ancillary Buildings (specify # and type)** Garage 35T Barn 35T Shed 2 shed Other: 1 water tower Landscape/Site Features

□Well/cistern

□Brick

□Gardens

□Other materials: 35T

□Other: 35T

⊠Sidewalks

Landscape Notes: 35T

□Stone

□ Terracing

 \square Wood

□Drives

□ Concrete

TEXAS HISTORICAL COMMISSION HISTORIC RESOURCES SURVEY FORM PROJECT# Local ID 06570372-A TARRANT City FORT WORTH County 157 E. Exchange Avenue (Railroad Turntable) Address **SECTION 3 Historical Information Associated Historical Context:** □Agriculture □Architecture □Arts ⊠ Commerce □ Communication □ Education □ Exploration □Health ☐ Immigration/Settlement ☐ Planning/Development □Law/Government □Military □ Natural Resources ☐ Religion/Spirituality ☐ Social/Cultural ☐ Science/Technology ☐Other: 35T Applicable National Register (NR) Criteria: Associated with events that have made a significant contribution to the broad pattern of our history $\Box B$ Associated with the lives of persons significant in our past Embodies the distinctive characteristics of a type, period or method of construction or represents the work of a $\boxtimes C$ master, or possesses high artistic value, or represents a significant and distinguishable entity whose components lack individual distinctions $\Box D$ Has yielded, or is likely to yield, information important in prehistory of history Areas of Significance: Commerce, Entertainment/Recreation, Transportation Period(s) of Significance: N/A Level of Significance: □National □Local □State ⊠Location Integrity: ⊠Design **⊠**Materials **⊠Workmanship ⊠**Setting **Excellent condition** Integrity notes: Individually Eliqible? □Yes $\boxtimes No$ □Undetermined Within Potential NR District? ⊠Yes □No □Undetermined Is Property Contributing? □Yes $\boxtimes No$ □Undetermined **Priority:** Non-historic turntable built as terminus for □Medium $\boxtimes Low$ Explain: □High (see manual for definitions) historic feeder rail line to Stock Yards Other Information Is prior documentation available \square Yes

□Unknown

Type:

□HABS

□Survey

□ Other

 $\boxtimes No$

Ouestions?

for this resource? Documentation details

Contact Survey Coordinator History Programs Division, Texas Historical Commission 512/463-5853 history@thc.state.tx.us version 3/2013



٦	
I	
ч	
١	
7	
Λ	
ľ	
9	
ı	
9	
I	
C	
1	
7	
٦	
١	
D	
1	
ľ	
^	
1	
١	
ı	
r	
Y	
î	
١	
١	
И	
١	
V	
T	
ľ	
:	
Ç	
١	
1	
a	
١	
۸	
1	

INSTORIC RESOURCES SURVET FORM								
PROJECT#	35T	Local ID	06570372-B					
County	TARRANT	City	FORT WORTH					
Address	157 E. Exchange Avenue (Scalehouse)							

SECTION 1								
Basic Inventory								
Current Name Scalehouse								
Historic Name Scalehouse								
Owner Information:								
Name Maples Oday and Assoc. Inc. Status	s 35T							
Address P.O. Box 168 City	Fort Worth							
State Texas Zip	76101							
Geographic Location: Latitude: 32.789013	Longitude: -97.344733							
Legal Description (Lot/Block) Lot 1a, Block 10r								
Addition/Subdivision Fort Worth Stockyards Co.	Year 35T							
Property Type: ⊠Building □Structure □Object □Site □Distr	ict							
Current Designations:								
⊠NR District (Is property contributing? ⊠Yes □No)								
□NHL □NR □RTHL □OTHM □HTC □SAL □Loc	, , , , , , , , , , , , , , , , , , , ,							
Architect: 35T Builde	r: 35T							
Construction Date: 35T □Actual □Estimated So	urce: 35T							
Function								
Current Use:	nse □Domestic □Educational							
□Government □Healthcare □Industry/Processing □Recr	eation/Culture □Religious □Social							
□Vacant □Other: Transportation								
Historic Use: ⊠Agriculture ⊠Commerce/trade □Defe	nse Domestic DEducational							
□Government □Healthcare □Industry/Processing □Recr	eation/Culture □Religious □Social							
□Vacant □Other: Transportation								
Image Information								
	Pate Recorded: JANUARY 2016							
Photo Data: ID# 35T To: 35T F	Primary Image ID: 35T							



TEXAS HISTORICAL COMMISSION HISTORIC RESOURCES SURVEY FORM Local ID 06570372-B PROJECT# 35T TARRANT County City FORT WORTH 157 E. Exchange Avenue (Scalehouse) Address **SECTION 2 Architectural Description** General Architectural Description: Small wood-frame main building with gabled roof. Large, attached, open shed with gabled roof. Open shed has corral area for weighing livestock. Brick ramps and runways lead to corral. Small enclosure adjacent to corral overlooks weighing area and has shed roof. Corral contains concrete watering trough for livestock. ☐ Additions, modifications, specify dates: 35T ☐ Relocated, specify date, former location 35T and information of interest: Stylistic Influence(s) □Log traditional ☐Gothic Revival □ Pueblo Revival □International □ Shinale ☐ Greek Revival ☐ Romanesque Revival □Tudor Revival ☐ Spanish Colonial ☐ Post-war Modern □Italianate ☐ Folk Victorian □ Neo-Classical □ Prairie Ranch ☐ Second Empire □ Craftsman □ Commercial Style □ Colonial Revival ☐Beaux Arts □Eastlake ☐ Renaissance Revival ☐Mission ☐ Art Deco ☐ Exotic Revival □Monterey □Moderne □Other □Queen Anne Structural Details **Roof Form** ⊠Gable □Hipped □Gambrel □Shed ☐ Flat w/ parapet □Mansard □ Pyramidal Other: N/A **Roof Materials** ☐Wood shingles □Tile ☐ Composition Shingles ⊠Metal □Other: 35T **Wall Materials** ☐Terra Cotta □ Concrete □Brick ☐ Stucco □Stone ☐Wood shingles Log ☐ Siding: Other 35T □Glass □Vinyl ☐Metal: □Asbestos □Other: 35T Windows ⊠Fixed □ Double Hung ☐Wood Sash ☐Metal Sash □ Casement □Sliding □ Decorative Screenwork Other: Window openings to main building covered with plywood **Doors (Primary Entrance)** ☐ Double door ☐With transom ⊠Single door ☐With sidelights □Other: 35T Plan □L-plan □T-plan ☐ Modified L-plan \square 2-room □ Open ☐ Center Passage □Bungalow □ Shotgun ☐Four Square □Irregular ⊠Rectangular □ Other # of Stories: Basement: ⊠None □Partial □Full 1 Chimneys Specify # 0 □Interior □ Exterior ☐ Corbelled Caps □Other: 35T □Brick □Stone □ Stucco **PORCHES/CANOPIES** Form: ☐Shed Roof ☐Flat Roof ☐ Hipped Roof **⊠Gable Roof** □Inset ☐Other: 35T Support: ⊠Wood posts (plain) □Wood posts (turned) ☐ Masonry pier ☐ Fabricated metal ☐Box columns □Classical columns ☐ Tapered box supports ☐ Suspension cables □ Jigsawn trim □Other: 35T ☐ Suspension rods □ Spindlework Materials: ⊠Metal $\boxtimes \mathsf{Wood}$ □Fabric □Other Ancillary Buildings (specify # and type) Garage 35T Barn 35T Shed 35T Other: Landscape/Site Features ⊠Sidewalks □ Terracing □Drives □Well/cistern □Other: 35T □Gardens □Stone \square Wood □ Concrete ⊠Brick □Other materials: 35T

Landscape Notes: 35T

TEXAS HISTORICAL COMMISSION HISTORIC RESOURCES SURVEY FORM PROJECT# Local ID 06570372-B TARRANT City FORT WORTH County Address 157 E. Exchange Avenue (Scalehouse) **SECTION 3 Historical Information Associated Historical Context:** ⊠Agriculture ⊠Architecture □Arts ⊠ Commerce □ Communication □ Education □ Exploration □Health ☐ Immigration/Settlement ☐ Planning/Development □Law/Government □Military □ Natural Resources ☐ Religion/Spirituality ☐ Social/Cultural ☐ Science/Technology □Transportation ☐Other: 35T Applicable National Register (NR) Criteria: Associated with events that have made a significant contribution to the broad pattern of our history □В Associated with the lives of persons significant in our past Embodies the distinctive characteristics of a type, period or method of construction or represents the work of a $\boxtimes C$ master, or possesses high artistic value, or represents a significant and distinguishable entity whose components lack individual distinctions $\Box D$ Has yielded, or is likely to yield, information important in prehistory of history Areas of Significance: Agriculture, Architecture, Commerce 35T Period(s) of Significance: Up to 1962 Level of Significance: ⊠National □State □Local ⊠Location Integrity: ⊠Design **⊠Workmanship** Very good condition Integrity notes: Individually Eliqible? ⊠Yes □No □Undetermined Within Potential NR District? ⊠Yes \square No □Undetermined Is Property Contributing? ⊠Yes □No □Undetermined **Priority:** Scalehouses are integral to interpreting □Medium □Low Explain: ⊠High the Fort Worth Stock Yards (see manual for definitions) Other Information Is prior documentation available \square Yes □Unknown □Other

Type:

□HABS

□Survey

 $\boxtimes No$

Ouestions?

for this resource? Documentation details

Contact Survey Coordinator History Programs Division, Texas Historical Commission 512/463-5853 history@thc.state.tx.us version 3/2013



TEXAS HISTORICAL COMMISSION

	HISTORIC RESOURCES SURVET	TORM	
PROJECT #	35T	Local ID	06457525
County	TARRANT	City	FORT WORTH
Address	200 Block E. Exchange Avenue (North Side)		

SECTION 1						
Basic Inventory						
Current Name Stock Yards Livestock Pens						
Historic Name Stock Yards Livestock Pens						
Owner Information:						
Name Fort Worth Heritage Dev LLC	Status 35T					
Address 13191 Crossroads Pkwy N #6th	City City of Industry					
State California	Zip 91746					
Geographic Location: Latitude: 32.790720	Longitude:97.346495					
Legal Description (Lot/Block)						
Addition/Subdivision	Year 35T					
Property Type: □Building □Structure □Object □Site	□District					
Current Designations:						
□NHL □NR □RTHL □OTHM □HTC □SAL	□Local □Other35T					
Architect: 35T	Builder: 35T					
Construction Date: 1911 □ Actual □ Estimate	ted Source: Tarrant County Historic Resources Survey: Fort					
Worth, Near North Side and West Side, Westover Hills (1988)						
Function						
Current Use: ☐ Agriculture ☐ Commerce/trade	□ Defense □ Domestic □ Educational					
□Government □Healthcare □Industry/Processing	⊠Recreation/Culture □ Religious □ Social					
□Vacant □Other: 35T						
Historic Use: ⊠Agriculture ⊠Commerce/trade	□ Defense □ Domestic □ Educational					
□Government □Healthcare □Industry/Processing	□Recreation/Culture □Religious □Social					
□Vacant □Other: 35T						
Image Information						
Recorded by: KIP WRIGHT	Date Recorded: AUGUST 2015					
Photo Data: ID# 35T To: 35T	Primary Image ID: 35T					



TEXAS HISTORICAL COMMISSION HISTORIC RESOURCES SURVEY FORM Local ID 06457525 PROJECT# 35T TARRANT County City FORT WORTH 200 Block E. Exchange Avenue (North Side) Address **SECTION 2 Architectural Description** General Architectural Description: Of the original 100+ acres of livestock pens, the remaining Stock Yards Livestock Pen area contains livestock pens with brick paving, wood rails and reinforced-concrete posts, concrete watering troughs, woodframe loading ramps and concrete/brick walkways/ramps. ☐ Additions, modifications, specify dates: 35T ☐ Relocated, specify date, former location 35T and information of interest: Stylistic Influence(s) □Log traditional ☐Gothic Revival □ Pueblo Revival □International □ Shinale ☐ Greek Revival ☐ Romanesque Revival □Tudor Revival ☐ Spanish Colonial ☐ Post-war Modern □Italianate ☐ Folk Victorian □ Neo-Classical □ Prairie Ranch ☐ Second Empire □ Craftsman □ Commercial Style □ Colonial Revival ☐Beaux Arts □Eastlake ☐ Renaissance Revival ☐Mission ☐ Art Deco ☐ Exotic Revival □Moderne □Other □Queen Anne □Monterey Structural Details **Roof Form** □Gable □Hipped □Gambrel □Shed ☐ Flat w/ parapet □Mansard □ Pyramidal Other: N/A **Roof Materials** ☐Wood shingles □Tile ☐ Composition Shingles □Metal ⊠Other: N/A **Wall Materials** ☐Wood shingles ☐Terra Cotta □ Concrete □Brick ☐ Stucco □Stone Log ☐ Siding: Other 35T □Glass ☐Metal: □Wood Siding □Asbestos □Vinyl ⊠Other: N/A Windows □Fixed □ Double Hung ☐Wood Sash ☐Metal Sash □ Casement □Sliding □ Decorative Screenwork Other: N/A **Doors (Primary Entrance)** ☐ Double door ☐With transom ☐With sidelights ☐ Single door ⊠Other: N/A Plan □L-plan □T-plan ☐ Modified L-plan \square 2-room □ Open ☐ Center Passage □Bungalow □ Shotgun □Four Square □Irregular ⊠Rectangular □Other35T # of Stories: N/A □None □Partial □Full Basement: Chimneys Specify # 0 □Interior □ Exterior ☐ Corbelled Caps □Other: 35T □Brick □Stone □ Stucco **PORCHES/CANOPIES** Form: ☐Shed Roof ☐Flat Roof ☐ Hipped Roof ☐ Gable Roof □Inset **⊠Other:** NONE Support: □Wood posts (plain) □Wood posts (turned) ☐ Masonry pier ☐ Fabricated metal ☐Box columns □Classical columns ☐ Tapered box supports ☐ Suspension cables ☐ Suspension rods □ Spindlework □ Jigsawn trim □Other: 35T Materials: □Metal \square Wood □Fabric □Other35T Ancillary Buildings (specify # and type) Shed 35T Garage 35T Barn 35T Other: 35T Landscape/Site Features ⊠Sidewalks □ Terracing ⊠Drives □Well/cistern □Other: 35T □Gardens □Stone \square Wood □ Concrete ⊠Brick □Other materials: 35T

Landscape Notes: 35T

TEXAS HISTORICAL COMMISSION HISTORIC RESOURCES SURVEY FORM PROJECT# Local ID 06457525 TARRANT City FORT WORTH County 200 Block E. Exchange Avenue (North Side) Address **SECTION 3 Historical Information Associated Historical Context:** ⊠Agriculture ⊠Architecture □Arts ⊠ Commerce □ Communication □ Education □ Exploration □Health ☐ Immigration/Settlement ☐ Planning/Development □Law/Government □Military □ Natural Resources ☐ Religion/Spirituality ☐ Social/Cultural ☐ Science/Technology ☐Other: 35T Applicable National Register (NR) Criteria: Associated with events that have made a significant contribution to the broad pattern of our history $\Box B$ Associated with the lives of persons significant in our past Embodies the distinctive characteristics of a type, period or method of construction or represents the work of a master, or possesses high artistic value, or represents a significant and distinguishable entity whose components $\boxtimes C$ lack individual distinctions $\Box D$ Has yielded, or is likely to yield, information important in prehistory of history Areas of Significance: Agriculture, Architecture, Commerce, Transportation 35T Period(s) of Significance: 1911-1962 Level of Significance: **⊠**National □State □Local Integrity: ⊠Location ⊠ Design **⊠Workmanship ⊠** Association □ Setting What remains of this area has good integrity, but the setting has been compromised with Integrity notes: the loss of most of the livestock holding area Individually Eligible? ⊠Yes □No □Undetermined Within Potential NR District? ⊠Yes \square No □Undetermined Is Property Contributing? ⊠Yes \square No □Undetermined Preservation of these structures is

Low

□Unknown

Explain:

Tarrant County Historic Resources Survey: Fort Worth, Near North Side and West Side,

Type:

Questions?

Priority:

(see manual for definitions)

Is prior documentation available

Other Information

for this resource?

Documentation details

Contact Survey Coordinator History Programs Division, Texas Historical Commission 512/463-5853 history@thc.state.tx.us version 3/2013

⊠High

⊠Yes

Westover Hills (1988), Site #87

□Medium

□No



essential, as they are the last remnants of

⊠Survey

□ Other

the stock yards area.

□HABS

TEXAS HISTORICAL COMMISSION

		MIC RESOCIACES SCRIET TORM	
PROJECT#	35T	Local ID	06457525-A
County	TARRANT	City	FORT WORTH
Address	200 Block E. Exchange Avenue (Scalehous	se A)	

SECTION 1							
Basic Inventory	1						
Current Name	Scalehouse A						
Historic Name	Scalehouse A						
Owner Information	on:						
Name Fort V	North Heritage Dev	√ LLC	Stat	tus	35T		
Address 13191 Crossroads Pkwy N #6th			City	,	City of Indust	ry	
State Califo	ornia		Zip		91746		
Geographic Loc	cation: Latitude:	32.790055			Longitude:	-97.34606	60
Legal Description	n (Lot/Block) Lo	t 2a, Block 10r			-		
Addition/Subdivis	sion Fort Worth	Stockyards Co.				Year	35T
Property Type:	☐Building ⊠Stru	ucture □Object □Site	□Dis	strict			
Current Designa	ations:	•					
⊠NR District (Is	s property contribu	ting? ⊠Yes □No)					
□NHL □NR							
Architect: 35T			Build	der: 3	5T		
Construction Da	ate:	□Actual □Estima	ted S	Source	9 :		
Function							
Current Use:	□Agriculture	☐Commerce/trade	□De	fense		□Domestic	□Educational
□Government	□Healthcare	☐ Industry/Processing	□Re	creation	on/Culture	□Religious	□Social
⊠Vacant	□Other: 35T	, ,				J	
Historic Use:	⊠Agriculture	⊠Commerce/trade	□De	fense		□Domestic	□Educational
□Government	□Healthcare	□ Industry/Processing	□Re	creation	on/Culture	□Religious	□Social
□Vacant	□Other: 35T						
Image Informati	ion		·				
Recorded by:	KIP WRIGHT			Date	Recorded: Al	UGUST 2015	
Photo Data:	ID# 35T	To: 35T	_	Prima	ary Image ID:	35T	



TEXAS HISTORICAL COMMISSION HISTORIC RESOURCES SURVEY FORM Local ID 06457525-A PROJECT# 35T TARRANT County City FORT WORTH 200 Block E. Exchange Avenue (Scalehouse A) Address **SECTION 2 Architectural Description** General Architectural Description: 1-story 2-bay hipped-roof brick building with stucco cladding. Segmental-arch windows and doors. ☐ Additions, modifications, specify dates: 35T ☐ Relocated, specify date, former location 35T and information of interest: Stylistic Influence(s) □Log traditional ☐Gothic Revival ☐ Pueblo Revival □ Shinale □International ☐Greek Revival ☐ Romanesque Revival ☐ Spanish Colonial ☐ Post-war Modern □Tudor Revival □Italianate ☐ Folk Victorian □ Neo-Classical □ Prairie □Ranch ☐ Second Empire ☐ Colonial Revival ☐Beaux Arts □ Craftsman ☐ Commercial Style □Eastlake ☐ Renaissance Revival ☐Mission ☐ Art Deco ⊠No Style □Queen Anne ☐ Exotic Revival □Monterey □Moderne □Other **Structural Details** Roof Form ☐ Flat w/ parapet □Gable ⊠Hipped □Gambrel □ Shed □Mansard □ Pyramidal Other: 35T **Roof Materials** □Wood shingles □Tile □Metal □Other: 35T Wall Materials ⊠Brick ⊠Stucco □Stone ☐Wood shingles Log □Terra Cotta □ Concrete ☐ Siding: Other 35T ☐Metal: □Wood Siding □ Glass □Asbestos □Vinyl □Other: 35T **Windows** □Fixed ☐ Metal Sash □ Casement □ Decorative Screenwork □ Sliding Other: 35T **Doors (Primary Entrance)** ⊠Single door ☐ Double door □With sidelights □Other: 35T Plan □L-plan □T-plan ☐ Modified L-plan \square 2-room ☐ Center Passage □ Open □Bungalow □Shotgun □Irregular ☐ Four Square ⊠ Rectangular □Other35T # of Stories: Basement: ⊠None □ Partial □Full Chimneys Specify # 0 □Interior □ Exterior □Brick □Stone □Stucco ☐ Corbelled Caps □Other: 35T PORCHES/CANOPIES Form: ☐ Shed Roof ☐Flat Roof ☐ Hipped Roof ☐ Gable Roof □Inset ⊠Other: Walkway thru bldg. for cattle scales Support: □Wood posts (plain) □Wood posts (turned) ☐ Fabricated metal ☐ Masonry pier ☐Box columns □Classical columns ☐ Tapered box supports ☐ Suspension cables ⊠Other: Masonry wall ☐Suspension rods □ Spindlework □ Jigsawn trim Materials: □Metal \square Wood □Fabric ⊠Other Stuccoed brick Ancillary Buildings (specify # and type) Garage 35T Barn 35T Other: 35T Shed 35T Landscape/Site Features ☐ Sidewalks ⊠Drives □Well/cistern □Gardens □Other: 35T □ Terracing

□Stone

Landscape Notes: 35T

 \square Wood

□ Concrete

□Brick

□Other materials: 35T

TEXAS HISTORICAL COMMISSION HISTORIC RESOURCES SURVEY FORM PROJECT# Local ID 06457525-A City FORT WORTH TARRANT County 200 Block E. Exchange Avenue (Scalehouse A) Address **SECTION 3 Historical Information Associated Historical Context:** ⊠Architecture □Arts ⊠ Commerce □ Communication □ Education □ Exploration □Health ☐ Immigration/Settlement ☐ Planning/Development □Law/Government □Military □ Natural Resources ☐ Religion/Spirituality ☐ Social/Cultural ☐ Science/Technology ☐Other: 35T Applicable National Register (NR) Criteria: Associated with events that have made a significant contribution to the broad pattern of our history □В Associated with the lives of persons significant in our past Embodies the distinctive characteristics of a type, period or method of construction or represents the work of a $\boxtimes C$ master, or possesses high artistic value, or represents a significant and distinguishable entity whose components lack individual distinctions $\Box D$ Has yielded, or is likely to yield, information important in prehistory of history Areas of Significance: Agriculture, Architecture, Commerce Up to 1962 Period(s) of Significance: Level of Significance: **⊠**National □State □Local ⊠Location Integrity: ⊠Design **⊠**Materials **⊠Workmanship ⊠** Association Building has high level of architectural integrity Integrity notes: Individually Eliqible? ⊠Yes □No □Undetermined Within Potential NR District? ⊠Yes \square No □Undetermined Is Property Contributing? ⊠Yes □No □Undetermined Priority: Scalehouses are integral to interpreting □Medium □Low Explain: ⊠High (see manual for definitions) the stock yards historic district Other Information

□Unknown

Type:

□HABS

Ouestions?

Is prior documentation available

for this resource?

Documentation details

Contact Survey Coordinator History Programs Division, Texas Historical Commission 512/463-5853 history@thc.state.tx.us version 3/2013

 \square Yes

 $\boxtimes No$




□Other

□Survey

|--|

	111010	MIC RESOURCES SCRIEF TORM		
PROJECT#	35T	Local ID	06457525-B	
County	TARRANT	City	FORT WORTH	
Address	200 Block E. Exchange Avenue (Scalehous	e B)		

SECTION 1					
Basic Inventory					
Current Name Scalehouse B					
Historic Name Scalehouse B					
Owner Information:					
	tatus 35T				
	ity City of Industry				
	ip 91746				
Geographic Location: Latitude: 32.790522	Longitude: <u>-97.347178</u>				
Legal Description (Lot/Block) Lot 2a, Block 10r					
Addition/Subdivision Fort Worth Stockyards Co.	Year 35T				
Property Type: ⊠Building □Structure □Object □Site □	District				
Current Designations:					
⊠NR District (Is property contributing? ⊠Yes □No)					
□NHL □NR □RTHL □OTHM □HTC □SAL □Local □Other35T					
Architect: 35T	ıilder: 35T				
Construction Date: 35T □ Actual □ Estimated	Source:				
Function					
Current Use: ☐ Agriculture ☐ Commerce/trade ☐ [Defense □ Domestic □ Educational				
□Government □Healthcare □Industry/Processing □F	Recreation/Culture □Religious □Social				
	-				
Historic Use: ⊠Agriculture ⊠Commerce/trade □[Defense □ Domestic □ Educational				
□Government □Healthcare □Industry/Processing □F	Recreation/Culture □Religious □Social				
□Vacant □Other: 35T					
Image Information					
Recorded by: KIP WRIGHT	Date Recorded: AUGUST 2015				
Photo Data: ID# 35T To: 35T	Primary Image ID: 35T				



TEXAS HISTORICAL COMMISSION HISTORIC RESOURCES SURVEY FORM Local ID 06457525-B PROJECT# 35T TARRANT County City FORT WORTH 200 Block E. Exchange Avenue (Scalehouse B) Address **SECTION 2 Architectural Description** General Architectural Description: 1-story 2-bay yellow-brick building with gable-on-hip roof. 6-course common bond brick veneer. Segmental-arch windows. Hipped roof has exposed rafter ends. Windows and doors boarded over. ☐ Additions, modifications, specify dates: 35T ☐ Relocated, specify date, former location 35T and information of interest: Stylistic Influence(s) □Log traditional ☐Gothic Revival ☐ Pueblo Revival □ Shinale □International ☐Greek Revival ☐ Romanesque Revival ☐ Spanish Colonial ☐ Post-war Modern □Tudor Revival □Italianate ☐ Folk Victorian □ Neo-Classical □ Prairie □Ranch ☐ Second Empire ☐ Colonial Revival ☐Beaux Arts □ Craftsman ☐ Commercial Style □Eastlake ☐ Renaissance Revival ☐Mission ☐ Art Deco ⊠No Style □Queen Anne ☐ Exotic Revival □Monterey □Moderne □Other **Structural Details** Roof Form ☐ Flat w/ parapet □Gable □Hipped □Gambrel □Shed □Mansard □ Pyramidal Other: Gable on hip **Roof Materials** ☐Wood shingles □Tile □Metal □Other: 35T Wall Materials ⊠Brick □Stucco □Stone ☐Wood shingles Log □Terra Cotta □ Concrete ☐ Siding: Other 35T ☐Metal: □Wood Siding □ Glass □Asbestos □Vinyl □Other: 35T Windows □Fixed □ Double Hung ⊠Wood Sash ☐ Metal Sash □ Casement □ Decorative Screenwork □ Sliding Other: Boarded over **Doors (Primary Entrance)** ☐Single door ☐ Double door □With sidelights ☐With transom ⊠Other: boarded over Plan □L-plan □T-plan ☐ Modified L-plan \square 2-room ☐ Center Passage □ Open □Bungalow □Shotgun □Irregular ☐ Four Square ⊠ Rectangular □Other35T # of Stories: Basement: ⊠None □ Partial □Full Chimneys Specify # 0 □Interior □ Exterior □Brick □Stone □Stucco ☐ Corbelled Caps □Other: 35T PORCHES/CANOPIES Form: ☐ Shed Roof ☐ Flat Roof ☐ Hipped Roof ☐ Gable Roof □Inset ⊠Other: Walkway thru bldg. for cattle scales Support: □Wood posts (plain) □Wood posts (turned) ☐ Fabricated metal ☐ Masonry pier ☐Box columns □Classical columns ☐ Tapered box supports ☐ Suspension cables ⊠Other: Brick wall ☐Suspension rods □ Spindlework □ Jigsawn trim Materials: □Metal □Wood □Fabric ⊠Other Brick Ancillary Buildings (specify # and type) Shed: Unattached. Garage 35T Barn 35T adjacent wood-frame Other: 35T w/corrugated metal roof Landscape/Site Features □ Sidewalks □ Terracing ⊠Drives □Well/cistern □Gardens □Other: 35T

□Stone

Landscape Notes: 35T

 \square Wood

□ Concrete

□Brick

□Other materials: 35T

TEXAS HISTORICAL COMMISSION HISTORIC RESOURCES SURVEY FORM PROJECT# Local ID 06457525-B TARRANT City FORT WORTH County 200 Block E. Exchange Avenue (Scalehouse B) Address **SECTION 3 Historical Information Associated Historical Context:** ⊠Architecture □Arts ⊠ Commerce □ Communication □ Education □ Exploration □Health ☐ Immigration/Settlement ☐ Planning/Development □Law/Government □Military □ Natural Resources ☐ Religion/Spirituality ☐ Social/Cultural ☐ Science/Technology □Transportation ☐Other: 35T Applicable National Register (NR) Criteria: Associated with events that have made a significant contribution to the broad pattern of our history □В Associated with the lives of persons significant in our past Embodies the distinctive characteristics of a type, period or method of construction or represents the work of a $\boxtimes C$ master, or possesses high artistic value, or represents a significant and distinguishable entity whose components lack individual distinctions $\Box D$ Has yielded, or is likely to yield, information important in prehistory of history Areas of Significance: Agriculture, Architecture, Commerce Up to 1962 Period(s) of Significance: Level of Significance: **⊠**National □State □Local ⊠Location Integrity: ⊠Design **⊠Workmanship ⊠** Association ⊠ Setting Building, which has been stabilized, has a high level of integrity Integrity notes: Individually Eliqible? ⊠Yes □No □Undetermined Within Potential NR District? ⊠Yes \square No □Undetermined Is Property Contributing? ⊠Yes □No □Undetermined Priority: Scalehouses are integral to interpreting □Medium □Low Explain: ⊠High (see manual for definitions) the stock yards historic district Other Information Is prior documentation available

□Unknown

Type:

□HABS

Ouestions?

for this resource?

Documentation details

Contact Survey Coordinator History Programs Division, Texas Historical Commission 512/463-5853 history@thc.state.tx.us version 3/2013

 \square Yes

 $\boxtimes No$



□Other

□Survey

www.thc.state.tx.us

TEXAS HISTORICAL COMMISSION

		RESOCREES SCRIET TORM		
PROJECT#	35T	Local ID	06457525-E	
County	TARRANT	City	FORT WORTH	
Address	200 Block E. Exchange Avenue (Scalehouse E)			

SECTION 1							
Basic Inventory							
Current Name Scalehouse E							
fistoric Name Scalehouse E							
Owner Information:							
lame Fort Worth Heritage Dev LLC Status 35T							
Address 13191 Crossroads Pkwy N #6th City City of Industry							
State California Zip 91746							
Geographic Location: Latitude: 32.790077 Longitude: -97.344940							
egal Description (Lot/Block) Lot 2a, Block 10r							
Addition/Subdivision Fort Worth Stockyards Co. Year 35T							
Property Type: ⊠Building □Structure □Object □Site □District							
Current Designations:							
☑NR District (Is property contributing? ☑Yes □No)							
□NHL □NR □RTHL □OTHM □HTC □SAL □Local □Other35T							
Architect: 35T Builder: 35T							
Construction Date: 35T □ Actual □ Estimated Source:							
unction	Function						
Current Use: ☐ Agriculture ☐ Commerce/trade ☐ Defense ☐ Domestic ☐ Educational							
Current Use: □ Agriculture □ Commerce/trade □ Defense □ Domestic □ Educational □ Government □ Healthcare □ Industry/Processing □ Recreation/Culture □ Religious □ Social							
□Government □Healthcare □Industry/Processing □Recreation/Culture □Religious □Social							
□Government □Healthcare □Industry/Processing □Recreation/Culture □Religious □Social □Vacant □Other: 35T							
Government Healthcare Industry/Processing Recreation/Culture Religious Social Vacant Other: 35T Iistoric Use: Agriculture Commerce/trade Defense Domestic Educational							
Government Healthcare Industry/Processing Recreation/Culture Religious Social Vacant Other: 35T Iistoric Use: Agriculture Commerce/trade Defense Domestic Educational Government Healthcare Industry/Processing Recreation/Culture Religious Social							
Government Healthcare Industry/Processing Recreation/Culture Religious Social Vacant Other: 35T Iistoric Use: Agriculture Commerce/trade Defense Domestic Educational Government Healthcare Industry/Processing Recreation/Culture Religious Social Vacant Other: 35T							



TEXAS HISTORICAL COMMISSION HISTORIC RESOURCES SURVEY FORM Local ID 06457525-E PROJECT# 35T TARRANT County City FORT WORTH 200 Block E. Exchange Avenue (Scalehouse E) Address **SECTION 2 Architectural Description** General Architectural Description: Small 1-story wood-frame hipped-roof building with brick and weatherboard siding. Steel frame of livestock scales remains. ☐ Additions, modifications, specify dates: 35T ☐ Relocated, specify date, former location 35T and information of interest: Stylistic Influence(s) □Log traditional ☐Gothic Revival □ Pueblo Revival □ Shinale □International ☐Greek Revival ☐ Romanesque Revival ☐ Spanish Colonial ☐ Post-war Modern □Tudor Revival □Italianate ☐ Folk Victorian □ Neo-Classical □Prairie □Ranch $\square \mathsf{Craftsman}$ □ Commercial Style ☐ Second Empire ☐ Colonial Revival ☐Beaux Arts □Eastlake ☐ Renaissance Revival ☐Mission ☐ Art Deco ⊠No Style □Queen Anne ☐ Exotic Revival □Monterey □Moderne □Other **Structural Details** Roof Form ☐ Flat w/ parapet □Gable ⊠Hipped □Gambrel □Shed □Mansard □ Pyramidal Other: 35T **Roof Materials** □Wood shingles □Tile □Metal □Other: 35T Wall Materials ⊠Brick ⊠Stucco □Stone ☐Wood shingles Log □Terra Cotta □ Concrete ☐ Siding: Other 35T ☐Metal: □ Glass □Asbestos □Vinyl □Other: 35T **Windows** □Fixed ☐ Metal Sash □ Casement □ Decorative Screenwork □ Sliding Other: Window openings covered with plywood **Doors (Primary Entrance)** ⊠Single door ☐ Double door □With sidelights ☐With transom ☐Other: 35T Plan □L-plan □T-plan ☐ Modified L-plan \square 2-room ☐ Center Passage □Bungalow □ Open □Shotgun □Irregular ☐ Four Square ⊠ Rectangular □Other35T # of Stories: Basement: ⊠None □ Partial □Full Chimneys Specify # 0 □Interior □ Exterior □Brick □Stone □Stucco ☐ Corbelled Caps □Other: 35T PORCHES/CANOPIES Form: ☐ Shed Roof ☐Flat Roof ☐ Hipped Roof ☐ Gable Roof ⊠Inset □Other: 35T Support: □Wood posts (plain) □Wood posts (turned) ☐ Fabricated metal ☐ Masonry pier ⊠Box columns □Classical columns ☐ Tapered box supports ☐ Suspension cables ☐Suspension rods □ Spindlework □ Jigsawn trim □Other: 35T Other35T Materials: □Metal \boxtimes Wood □Fabric Ancillary Buildings (specify # and type) Garage 35T Barn 35T Other: 35T Shed 35T Landscape/Site Features ☐ Sidewalks ⊠Drives □Well/cistern □Gardens □Other: 35T □ Terracing

□Stone

Landscape Notes: 35T

 \square Wood

□ Concrete

□Brick

□Other materials: 35T

TEXAS HISTORICAL COMMISSION HISTORIC RESOURCES SURVEY FORM PROJECT# Local ID 06457525-E City FORT WORTH TARRANT County 200 Block E. Exchange Avenue (Scalehouse E) Address **SECTION 3 Historical Information Associated Historical Context:** □Arts ⊠ Commerce □ Communication □ Education □ Exploration □Health ☐ Immigration/Settlement ☐ Planning/Development □Law/Government □Military □ Natural Resources ☐ Religion/Spirituality ☐ Social/Cultural ☐ Science/Technology □Transportation ☐Other: 35T Applicable National Register (NR) Criteria: Associated with events that have made a significant contribution to the broad pattern of our history □В Associated with the lives of persons significant in our past Embodies the distinctive characteristics of a type, period or method of construction or represents the work of a $\boxtimes C$ master, or possesses high artistic value, or represents a significant and distinguishable entity whose components lack individual distinctions $\Box D$ Has yielded, or is likely to yield, information important in prehistory of history Areas of Significance: Agriculture, Architecture, Commerce Up to 1962 Period(s) of Significance: Level of Significance: **⊠**National □State □Local ⊠Location Integrity: □ Design □Materials **⊠Workmanship ⊠** Association Due to deterioration of building, integrity of design and materials has been diminished Integrity notes: Individually Eliqible? □Yes $\boxtimes No$ □Undetermined Within Potential NR District? ⊠Yes \square No □Undetermined Is Property Contributing? ⊠Yes □No □Undetermined Priority: Scalehouses are integral to interpreting □Medium □Low Explain: \boxtimes High (see manual for definitions) the stock yards historic district Other Information

□Unknown

Type:

□HABS

Ouestions?

Is prior documentation available

for this resource?

Documentation details

Contact Survey Coordinator History Programs Division, Texas Historical Commission 512/463-5853 history@thc.state.tx.us version 3/2013

 \square Yes

 $\boxtimes No$



□Other

□Survey

Ī	
ŀ	
٠	
V	
Λ	
Q	
Н	
K	
3	
Т	
U	
١.	
Ç	
ľ	
^	
Λ	
۱	
$^{\circ}$	
1	
١	
V	
1	
M	
П	
C	
e	
1	
ſ	
١	
۸	
ı	

HISTORIC RESOURCES SURVEY FORM

	IIISTON	IC RESOURCES SURVET FORM		
PROJECT #	35T	Local ID	06570364-A	
County	TARRANT	City	FORT WORTH	
Address	200 Block (South Side) E. Exchange Avenue			

SECTION 1			
Basic Inventory			
Current Name Stockyards Station			
Historic Name Hog & Sheep Pens			
Owner Information:			
Name Fort Worth Heritage Dev LLC Status 35T			
Address 13191 Crossroads Pkwy N #6th City City of Indus	try		
State California Zip 91746			
Geographic Location: Latitude: 32.788764 Longitude:	-97.34523	3	
Legal Description (Lot/Block) Lot 3A/Block 10A			
Addition/Subdivision Fort Worth Stockyards Co	Year	35T	
Property Type: □Building ☑Structure □Object □Site □District			
Current Designations:			
⊠NR District (Is property contributing? ⊠Yes □No)			
□NHL □NR □RTHL □OTHM □HTC □SAL □Local □Other35T	-		
Architect: 35T Builder: 35T			
Construction Date: 1911 ⊠Actual □Estimated Source: Tarrant County Historic Resources Survey: Fort			
Worth, Near North Side and West Side, Westover Hills (1988)			
Function			
Current Use: ☐ Agriculture ☐ Commerce/trade ☐ Defense	□Domestic	□Educational	
□Government □Healthcare □Industry/Processing □Recreation/Culture	□Religious	□Social	
□Vacant □Other: 35T			
Historic Use: ⊠Agriculture ⊠Commerce/trade □Defense	□Domestic	□ Educational	
□Government □Healthcare □Industry/Processing □Recreation/Culture	□Religious	□Social	
□Vacant □Other: 35T			
Image Information			
Recorded by: KIP WRIGHT Date Recorded: A	UGUST 2015		
Photo Data: ID# 35T To: 35T Primary Image ID	: 35T		



TEXAS HISTORICAL COMMISSION HISTORIC RESOURCES SURVEY FORM Local ID 06570364-A PROJECT# 35T TARRANT County City FORT WORTH 200 Block (South Side) E. Exchange Avenue Address **SECTION 2 Architectural Description** General Architectural Description: Large covered shed; brick floors, roof supported by reinforced-concrete chamfered piers. Area originally housed hogs and sheep prior to slaughter. Railroad track runs thru center. Brick walls on west elevation have buttresses. Pens have been enclosed for individual retail stores ⊠ Additions, modifications, specify dates: □ Relocated, specify date, former location 35T and information of interest: Stylistic Influence(s) □Log traditional ☐Gothic Revival □ Pueblo Revival □International □ Shinale ☐ Greek Revival ☐ Romanesque Revival □Tudor Revival ☐ Spanish Colonial ☐ Post-war Modern □Italianate ☐ Folk Victorian □ Neo-Classical □ Prairie Ranch ☐ Second Empire □ Craftsman □ Commercial Style □ Colonial Revival ☐Beaux Arts □Eastlake ☐ Renaissance Revival ☐Mission ☐ Art Deco ⊠No Style ☐ Exotic Revival □Moderne □Other □Queen Anne □Monterey **Structural Details Roof Form** □Gable □Hipped □Gambrel □Shed ☐ Flat w/ parapet □Mansard □ Pyramidal Other: Flat **Roof Materials** ☐Wood shingles □Tile ☐ Composition Shingles □Metal ⊠Other: Poured concrete **Wall Materials** ☐Wood shingles ☐Terra Cotta **⊠**Concrete ⊠Brick ☐ Stucco □Stone Log ☐ Siding: Other 35T □Glass ☐Metal: □Wood Siding □Asbestos □Vinyl □Other: 35T **Windows** ⊠Fixed □ Double Hung ☐Wood Sash ⊠Metal Sash **⊠**Casement □Sliding □ Decorative Screenwork Other: N/A **Doors (Primary Entrance)** ☐ Double door ☐With transom ☐Single door ☐With sidelights ⊠Other: N/A Plan □L-plan □T-plan ☐ Modified L-plan \square 2-room □ Open ☐ Center Passage □Bungalow □ Shotgun □Four Square □Irregular ⊠Rectangular □Other35T # of Stories: ⊠None □Partial □Full 1 Basement: Chimneys Specify # 0 □Interior □ Exterior ☐ Corbelled Caps □Other: 35T □Brick □Stone □Stucco **PORCHES/CANOPIES** Form: ☐ Shed Roof ☐Flat Roof ☐ Hipped Roof ☐ Gable Roof □Inset ☐ Other: NONE Support: ☐Wood posts (plain) □Wood posts (turned) ☐ Masonry pier ☐ Fabricated metal ☐Box columns □Classical columns ☐ Tapered box supports ☐ Suspension cables ☐ Suspension rods □ Spindlework □ Jigsawn trim □Other: 35T Materials: □Metal \square Wood □Fabric □Other35T Ancillary Buildings (specify # and type) Shed 35T Garage 35T Barn 35T Other: 35T Landscape/Site Features ⊠Sidewalks □ Terracing ⊠Drives □Well/cistern □Other: 35T □Gardens □Stone \square Wood □ Concrete □Brick □Other materials: 35T

Landscape Notes: Brick pavers

TEXAS HISTORICAL COMMISSION HISTORIC RESOURCES SURVEY FORM PROJECT# Local ID 06570364-A TARRANT City FORT WORTH County 200 Block (South Side) E. Exchange Avenue Address **SECTION 3 Historical Information Associated Historical Context:** ⊠Agriculture □Arts ⊠ Commerce □ Communication □ Education □ Exploration □Health ☐ Immigration/Settlement ☐ Planning/Development □Law/Government □Military □ Natural Resources ☐ Religion/Spirituality ☐ Social/Cultural ☐ Science/Technology □Transportation ☐Other: 35T Applicable National Register (NR) Criteria: Associated with events that have made a significant contribution to the broad pattern of our history $\Box B$ Associated with the lives of persons significant in our past Embodies the distinctive characteristics of a type, period or method of construction or represents the work of a master, or possesses high artistic value, or represents a significant and distinguishable entity whose components $\boxtimes C$ lack individual distinctions $\Box D$ Has yielded, or is likely to yield, information important in prehistory of history Areas of Significance: Agriculture, Architecture, Commerce 35T Period(s) of Significance: 1911-1962 Level of Significance: **⊠**National □State □Local Integrity: ⊠Location ⊠Design **⊠Workmanship** ⊠ Setting **⊠** Association Although pens have been enclosed for retail spaces, structure maintains high level of Integrity notes: integrity Individually Eligible? ⊠Yes □No □Undetermined Within Potential NR District? ⊠Yes \square No □Undetermined Is Property Contributing? ⊠Yes \square No □Undetermined **Priority:** Live stock holding areas are essential to \boxtimes High □Medium Low Explain: (see manual for definitions) interpreting the stock yards historic district Other Information Is prior documentation available ⊠Yes \square No □Unknown Type: □HABS ⊠Survey □Other for this resource?

Tarrant County Historic Resources Survey: Fort Worth, Near North Side and West Side,

Ouestions?

Contact Survey Coordinator History Programs Division, Texas Historical Commission 512/463-5853

Westover Hills (1988) Site #88

history@thc.state.tx.us

Documentation details

version 3/2013



TEXAS HISTORICAL COMMISSION	
ODIC DECOUDER CURIEFIED FORM	

	1 = 7 11 10 1 11 10 1 11 10					
HISTORIC RESOURCES SURVEY FORM						
PROJECT#	35T		Local ID	06937411		
County	TARRANT		City	FORT WOR	TH	
Address	500-600 Block E. Exchange Avenue					
SECTION 1						
Basic Inven	tory					
Current Nam	ne Exchange Avenue Stairs/Armour & Swift	Plaza				
Historic Nam	ne Exchange Avenue Stairs/Armour & Swift	Plaza				
Owner Inform	mation:					
Name N	Maples Oday & Assoc. Inc.	Status	35T			
Address 1	200 W Risinger Rd	City	Fort Worth			
State 7	「exas	Zip	76134			
Geographic	Location: Latitude: 32.788816		Longitude:	-97.34419	4	
Legal Descr	iption (Lot/Block) Abstract 1526, Tract 4L					
Addition/Sub	odivision Isaac Thomas Survey			Year	35T	
Property Ty	rpe: □Building ⊠Structure □Object □Site	□District				

□Defense

☐ Recreation/Culture

□ Domestic

□Religious

□Domestic

☐ Religious

□ Educational

□ Educational

□ Social

□ Social

Current Designations: \boxtimes NR District (Is property contributing? \boxtimes Yes \square No)

 \square NHL \square NR $\boxtimes \mathsf{RTHL}$ \Box OTHM \Box HTC \square SAL □Local □Other35T

Architect: 35T Builder: 35T

Construction Date: 1902/1912 Source: Tarrant County Historic Resources □ Actual ⊠ Estimated

Survey: Fort Worth, Near North Side and West Side, Westover Hills (1988)

Function Current Use: □Agriculture

□Commerce/trade □Defense □Healthcare ☐ Recreation/Culture

☐ Industry/Processing ⊠Other: Staircase & Plaza

□Agriculture □Commerce/trade

☐ Industry/Processing □Healthcare

⊠Other: Staircase & Plaza Image Information

Recorded by: KIP WRIGHT Photo Data: ID# 35T

□Government

□Government

□Vacant **Historic Use:**

□Vacant

Date Recorded: AUGUST 2015 To: 35T Primary Image ID: 35T



TEXAS HISTORICAL COMMISSION HISTORIC RESOURCES SURVEY FORM PROJECT# Local ID 06937411 35T TARRANT City FORT WORTH County 500-600 Block E. Exchange Avenue Address **SECTION 2 Architectural Description** General Architectural Description: Poured concrete staircase that is flared at the bottom. Low side walls with cylindrical balusters at top and bottom. "Armour" and "Swift" poured-concrete signage added to opposite sides of ⊠ Additions, modifications, specify dates: staircase, in grass embankment, ca. 1912. Metal frames of letters are visible. ☐ Relocated, specify date, former location 35T and information of interest: Stylistic Influence(s) □Log traditional □ Shingle ☐Gothic Revival ☐ Pueblo Revival □International ☐Greek Revival ☐Romanesque Revival ☐Tudor Revival ☐ Spanish Colonial ☐ Post-war Modern ☐ Folk Victorian □ Prairie □Italianate □ Neo-Classical Ranch ☐ Second Empire □Colonial Revival ☐Beaux Arts □ Craftsman □Commercial Style ☐ Art Deco □Eastlake ☐ Renaissance Revival ☐Mission □ Queen Anne ☐ Exotic Revival □Monterey □Moderne □Other **Structural Details Roof Form** □Gable □Hipped □Gambrel □Shed ☐ Flat w/ parapet □Mansard □ Pyramidal Other: N/A **Roof Materials** ☐Wood shingles □Tile □Composition Shingles □Metal ⊠Other: N/A **Wall Materials** □Brick ☐Wood shingles ☐Terra Cotta □Stucco □Stone □Log □ Concrete ☐Metal: ☐Wood Siding ☐ Siding: Other 35T □Glass □Asbestos □VinvI ⊠Other: N/A Windows □Fixed ☐Wood Sash ☐ Metal Sash □ Double Hung □ Casement □ Sliding □ Decorative Screenwork Other: N/A **Doors (Primary Entrance)** □ Double door ☐Single door □With transom ☐With sidelights ⊠Other: N/A Plan □L-plan □T-plan ☐ Modified L-plan □2-room □ Open ☐ Center Passage □Bungalow □ Shotgun □Irregular ☐ Four Square □Rectangular ⊠Other N/A # of Stories: N/A □Partial □Full Basement: ⊠None Chimneys Specify # 0 □ Interior □ Exterior □Brick □Stone □Stucco ☐ Corbelled Caps ☐Other: 35T **PORCHES/CANOPIES** Form: ☐Shed Roof ☐Flat Roof ☐ Hipped Roof ☐Gable Roof □Inset ⊠Other: N/A Support: □Wood posts (plain) □Wood posts (turned) ☐ Masonry pier ☐ Fabricated metal ☐Box columns ☐ Classical columns ☐ Tapered box supports ☐ Suspension cables ☐Suspension rods □ Spindlework □ Jigsawn trim ⊠Other: N/A □Metal □Wood ⊠Other N/A Materials: □Fabric **Ancillary Buildings (specify # and type)** Garage 35T Barn 35T Shed 35T Other: 35T Landscape/Site Features Sidewalks □ Terracing □Drives □Well/cistern □Gardens □Other: 35T

□Stone

 \square Wood

Landscape Notes: brick pavers, concrete stairs, concrete signage

⊠Brick

☐ Other materials: 35T

TEXAS HISTORICAL COMMISSION HISTORIC RESOURCES SURVEY FORM PROJECT# Local ID 06937411 TARRANT City FORT WORTH County Address 500-600 Block E. Exchange Avenue **SECTION 3 Historical Information Associated Historical Context:** □Agriculture □Arts ⊠ Commerce □ Communication □ Education □ Exploration □Health ☐ Immigration/Settlement ☐ Planning/Development □Law/Government □Military □ Natural Resources ☐ Religion/Spirituality ☐ Social/Cultural ☐ Science/Technology □Transportation ☐Other: 35T Applicable National Register (NR) Criteria: Associated with events that have made a significant contribution to the broad pattern of our history $\Box B$ Associated with the lives of persons significant in our past Embodies the distinctive characteristics of a type, period or method of construction or represents the work of a master, or possesses high artistic value, or represents a significant and distinguishable entity whose components $\boxtimes C$ lack individual distinctions $\Box D$ Has yielded, or is likely to yield, information important in prehistory of history Areas of Significance: Architecture, Commerce Period(s) of Significance: 1902-1962 Level of Significance: **⊠**National □State □Local Integrity: ⊠Location ⊠Design **⊠**Materials **⊠Workmanship** Integrity notes: Staircase has high level of historical integrity Individually Eliqible? ⊠Yes □No □Undetermined Within Potential NR District? ⊠Yes \square No □Undetermined Is Property Contributing? ⊠Yes □No □Undetermined Priority: Pedestrian entrance to stock yards' □Medium □Low Explain: \boxtimes High (see manual for definitions) industrial area Other Information Is prior documentation available ⊠Yes \square No □Unknown □HABS ⊠Other Type: ⊠Survey for this resource?

Tarrant County Historic Resources Survey: Fort Worth, Near North Side and West Side,

Westover Hills (1988), Site #217. Recorded Texas Historic Landmark (1987).

Questions?

Documentation details

Contact Survey Coordinator History Programs Division, Texas Historical Commission 512/463-5853 history@thc.state.tx.us version 3/2013



ı	
ı	
۸	
(L	
V	
ς	
I	
9	
П	
O	
Ŀ	
1	
ľ	
y	
Δ	
(
٦	
r	
۱	
M	
١	
И	
K	
з	
থ	
C	
1	
۸	

	~~~~	~	~	
HISTORI	CRESO	HRCES	SURVEY	FORN

	11101	ONIC RESOURCES SORVET FORM	
PROJECT#	35T	Local ID	04215478
County	TARRANT	City	FORT WORTH
Address	600 E. Exchange Street		

SECTION 1				
Basic Inventory				
Current Name XTO Energy, Inc.				
Historic Name Swift & Co. General Offices				
Owner Information:				
Name WTW Properties Inc.	Status 35T			
Address 810 Houston Street	City Fort Worth			
State Texas	Zip 76102			
Geographic Location: Latitude: 32.788639	Longitude: -97.343652			
Legal Description (Lot/Block) A1526, TR 2A01/Block 11				
Addition/Subdivision Isaac Thomas Survey	Year 35T			
Property Type: ⊠Building □Structure □Object □Site □	□District			
Current Designations:				
⊠NR District (Is property contributing?  ⊠Yes  □No)				
	□Local □Other35T			
Architect: 35T	Builder: 35T			
Construction Date: 1902 ⊠Actual □Estimated	Source: Tarrant County Historic Resources Survey: Fort			
Worth, Near North Side and West Side, Westover Hills (1988)				
Function				
Current Use: ☐ Agriculture ☐ Commerce/trade ☐	□Defense □Domestic □Educational			
<u> </u>	☐Recreation/Culture ☐Religious ☐Social			
□Vacant □Other: 35T	5			
Historic Use: ☐ Agriculture ☐ Commerce/trade ☐	□Defense □Domestic □Educational			
□Government □Healthcare □Industry/Processing □	☐Recreation/Culture ☐Religious ☐Social			
□Vacant □Other: 35T	· ·			
Image Information				
Recorded by: KIP WRIGHT	Date Recorded: AUGUST 2015			
Photo Data: ID# 35T To: 35T	Primary Image ID: 35T			



#### TEXAS HISTORICAL COMMISSION HISTORIC RESOURCES SURVEY FORM Local ID 04215478 PROJECT# 35T TARRANT County City FORT WORTH 600 E. Exchange Street Address **SECTION 2 Architectural Description** General Architectural Description: Two-story brick office building with hip roof; cornerstone laid March 1902. Each floor has wraparound galleries with integral roof, Doric columns, and balustrade. Segmental arch windows. Hipped roof dormers with tripartite lights. ☐ Additions, modifications, specify dates: ☐ Relocated, specify date, former location 35T and information of interest: Stylistic Influence(s) □Log traditional ☐Gothic Revival ☐ Pueblo Revival □International □ Shinale ☐ Greek Revival ☐ Romanesque Revival □Tudor Revival ☐ Spanish Colonial ☐ Post-war Modern □Italianate ☐ Folk Victorian □ Neo-Classical □ Prairie □Ranch ☐ Second Empire □ Craftsman □ Commercial Style □ Colonial Revival ☐Beaux Arts □Eastlake ☐ Renaissance Revival ☐Mission ☐ Art Deco ☐ Exotic Revival □Moderne □Other □Queen Anne □Monterey Structural Details **Roof Form** □Gable ⊠Hipped □Gambrel □Shed ☐ Flat w/ parapet □Mansard □ Pyramidal Other: 35T **Roof Materials** ☐Wood shingles □Tile ⊠Composition Shingles □Metal □Other: 35T **Wall Materials** ☐Terra Cotta □ Concrete ⊠Brick ☐ Stucco □Stone ☐Wood shingles Log ☐ Siding: Other 35T □Glass ☐Metal: □Wood Siding □Asbestos □Vinyl □Other: 35T **Windows** □Fixed ⊠Wood Sash ☐Metal Sash □ Casement □Sliding □ Decorative Screenwork Other: 35T **Doors (Primary Entrance)** □ Double door ⊠With transom ⊠With sidelights ☐ Single door □Other: 35T Plan □L-plan □T-plan ☐ Modified L-plan $\square$ 2-room □ Open ☐ Center Passage □Bungalow □ Shotgun ☐Four Square □Irregular ⊠Rectangular □Other35T # of Stories: 2 □None □Partial □Full Basement: Chimneys Specify # 0 □Interior □ Exterior ☐ Corbelled Caps □Other: 35T □Brick □Stone □ Stucco **PORCHES/CANOPIES** Form: ☐ Shed Roof ☐Flat Roof ☐ Hipped Roof ☐ Gable Roof ⊠Inset ☐Other: 35T Support: ☐Wood posts (plain) □Wood posts (turned) ☐ Masonry pier ☐ Fabricated metal ☐Box columns ⊠Classical columns ☐ Tapered box supports ☐ Suspension cables □Other: 35T ☐ Suspension rods □ Spindlework □ Jigsawn trim Materials: □Metal $\boxtimes$ Wood □Fabric □Other35T Ancillary Buildings (specify # and type) Shed 35T Garage Multi-bay car garage Barn 35T Other: 35T Landscape/Site Features ⊠Sidewalks □ Terracing □Drives □Well/cistern □Other: 35T □Gardens □Stone $\square$ Wood □ Concrete □Brick □Other materials: 35T

Landscape Notes: Lawn and shrubs

## **TEXAS HISTORICAL COMMISSION** HISTORIC RESOURCES SURVEY FORM PROJECT# Local ID 04215478 TARRANT City FORT WORTH County Address 600 E. Exchange Street **SECTION 3 Historical Information Associated Historical Context:** ⊠Agriculture □Arts □ Communication □ Education □ Exploration □Health ☐ Immigration/Settlement ☐ Planning/Development □Law/Government □Military □ Natural Resources ☐ Religion/Spirituality ☐ Social/Cultural ☐ Science/Technology □Transportation ☐Other: 35T Applicable National Register (NR) Criteria: Associated with events that have made a significant contribution to the broad pattern of our history $\Box B$ Associated with the lives of persons significant in our past Embodies the distinctive characteristics of a type, period or method of construction or represents the work of a master, or possesses high artistic value, or represents a significant and distinguishable entity whose components $\boxtimes C$ lack individual distinctions $\Box D$ Has yielded, or is likely to yield, information important in prehistory of history Areas of Significance: Agriculture, Architecture, Commerce Period(s) of Significance: 1902-1962 Level of Significance: **⊠**National □State □Local Integrity: ⊠Location ⊠Design **⊠**Materials **⊠Workmanship ⊠** Association □ Setting High level of architectural integrity; with destruction of surrounding industrial complex, Integrity notes: building has lost integrity of setting Individually Eligible? ⊠Yes □No □Undetermined Within Potential NR District? ⊠Yes $\square$ No □Undetermined Is Property Contributing? ⊠Yes $\square$ No □Undetermined Highly significant as sole remaining Swift **Priority:** $\boxtimes$ High □Medium Low Explain: building with complete architectural (see manual for definitions) integrity Other Information Is prior documentation available ⊠Yes □No □Unknown Type: □HABS ⊠Survey □ Other for this resource? Tarrant County Historic Resources Survey: Fort Worth, Near North Side and West Side,

# **Questions?**

Documentation details

Contact Survey Coordinator History Programs Division, Texas Historical Commission 512/463-5853 history@thc.state.tx.us version 3/2013

Westover Hills (1988), Site #90



ı	
ı	
2	
Э	
ч	
Δ	
ς	
ı	
н	
ľ	
•	
ш	
O	
1	
₹	
I	
О	
7	
٩	
(	
н	
ı	
)]	
V	
/1	
۱	
Л	
ľ	
`	
٧.	
u	
(	
)]	
١	
н	

# HISTORIC RESOURCES SURVEY FORM

	11131	ORIC RESOURCES SURVET FORM	
PROJECT#	35T	Local ID	05967953
County	TARRANT	City	FORT WORTH
Address	601 E. Exchange Avenue		

SECTION 1		
Basic Inventory		
Current Name 35T		
Historic Name Armour Company – Blood Serum Albun	nin Plant	
Owner Information:		
Name WTW Properties	Status 35T	
Address 810 Houston Street	City Fort Worth	
State Texas	Zip 76102	
Geographic Location: Latitude: 32.789746	Longitude: <u>-97.343995</u>	
Legal Description (Lot/Block) Abstract 1526, Tracts 3A1A	3B2B2 3B2B2A & 3C	
Addition/Subdivision Isaac Thomas Survey	Year 35T	
Property Type: ⊠Building □Structure □Object □Site	□District	
Current Designations:		
⊠NR District (Is property contributing?  ⊠Yes □No)		
□NHL □NR □RTHL □OTHM □HTC □SAL	□Local □Other35T	
Architect: 35T	Builder: 35T	
Construction Date: 1951 ⊠Actual □Estimated Source: Tarrant County Tax Records, Sanborn Fire		
Insurance Company map		
Function		
Current Use: □ Agriculture □ Commerce/trade	□ Defense □ Domestic □ Educational	
☐Government ☐Healthcare ☐Industry/Processing	□Recreation/Culture □Religious □Social	
⊠Vacant □Other: 35T		
Historic Use: ⊠Agriculture ⊠Commerce/trade	□ Defense □ Domestic □ Educational	
☐Government ☐Healthcare ☒Industry/Processing	□Recreation/Culture □Religious □Social	
□Vacant □Other: 35T		
Image Information		
Image Information Recorded by: KIP WRIGHT Photo Data: ID# 35T To: 35T	Date Recorded: AUGUST 2015 Primary Image ID: 35T	



#### **TEXAS HISTORICAL COMMISSION** HISTORIC RESOURCES SURVEY FORM PROJECT# Local ID 05967953 35T County TARRANT City FORT WORTH Address 601 E. Exchange Avenue **SECTION 2 Architectural Description** General Architectural Description: 2-story brick building with raised concrete basement ☐ Additions, modifications, specify dates: 35T □ Relocated, specify date, former location 35T and information of interest: Stylistic Influence(s) ☐Log traditional ☐Gothic Revival ☐ Pueblo Revival □ Shingle ⊠International ☐Greek Revival ☐Romanesque Revival □Tudor Revival ☐ Spanish Colonial ☐ Post-war Modern ☐ Folk Victorian □Prairie □Ranch □Italianate □ Neo-Classical ☐ Second Empire □ Craftsman □ Commercial Style □ Colonial Revival □ Beaux Arts □Eastlake ☐ Renaissance Revival ☐Mission ☐ Art Deco ☐ No Style □Queen Anne ☐ Exotic Revival □Monterey □Moderne □Other **Structural Details Roof Form** □Gable □Hipped □Gambrel □Shed □Mansard □ Pyramidal Other: 35T **Roof Materials** □Wood shingles □Tile □Composition Shingles □Metal □Other: 35T **Wall Materials** ⊠Brick □ Stucco □Stone ☐Wood shingles □Log ☐Terra Cotta **⊠** Concrete ☐ Siding: Other 35T ☐Metal: □Wood Siding □Glass □Asbestos □Vinyl □Other: 35T **Windows** □Fixed □ Double Hung ☐Wood Sash ☐ Metal Sash □ Casement □ Sliding ☐ Decorative Screenwork Other: Boarded over **Doors (Primary Entrance)** ☐Single door ☐ Double door □With transom □With sidelights ⊠Other: Boarded over Plan □L-plan □T-plan ☐ Modified L-plan $\square$ 2-room □ Open □ Center Passage □Bungalow □Shotgun ☐ Four Square ⊠Rectangular □Irregular □Other35T __ Partial # of Stories: ⊠Full Basement: □None 2 Chimneys Specify # 0 □Interior □ Exterior □Brick □Stone □Stucco ☐ Corbelled Caps □Other: 35T **PORCHES/CANOPIES** ☐Shed Roof ☐Flat Roof ☐ Hipped Roof ☐Gable Roof ⊠Other: NONE Form: □Inset □Wood posts (plain) □Wood posts (turned) Support: ☐ Masonry pier ☐ Fabricated metal ☐Box columns ☐ Classical columns ☐ Tapered box supports ☐ Suspension cables □Spindlework □ Jigsawn trim □Other: 35T ☐ Suspension rods □Other35T □Metal □Wood □Fabric Materials: **Ancillary Buildings (specify # and type)** Garage 35T Barn 35T Shed 35T Other: 35T Landscape/Site Features **⊠**Sidewalks □Well/cistern □Gardens □Other: 35T □ Terracing □Drives □Stone $\square$ Wood □Other materials: 35T □ Concrete □Brick

Landscape Notes: 35T

## **TEXAS HISTORICAL COMMISSION** HISTORIC RESOURCES SURVEY FORM PROJECT# Local ID 05967953 TARRANT City FORT WORTH County Address 601 E. Exchange Avenue **SECTION 3 Historical Information Associated Historical Context:** □Arts □ Communication □ Education □ Exploration □Health ☐ Immigration/Settlement ☐ Planning/Development □Law/Government □Military □ Natural Resources ☐ Religion/Spirituality ☐ Social/Cultural ☐ Science/Technology □Transportation Applicable National Register (NR) Criteria: Associated with events that have made a significant contribution to the broad pattern of our history $\Box B$ Associated with the lives of persons significant in our past Embodies the distinctive characteristics of a type, period or method of construction or represents the work of a master, or possesses high artistic value, or represents a significant and distinguishable entity whose components $\boxtimes C$ lack individual distinctions $\Box D$ Has yielded, or is likely to yield, information important in prehistory of history Areas of Significance: Agriculture, Architecture, Commerce, Industry Period(s) of Significance: 1951-1962 Level of Significance: **⊠**National □State □Local Integrity: ⊠Location ⊠Design **⊠**Materials **⊠Workmanship ⊠** Association □ Setting Building has been stabilized with high level of architectural integrity. Integrity of setting Integrity notes: has been lost: Armour industrial complex completely demolished Individually Eligible? ⊠Yes □No □Undetermined Within Potential NR District? ⊠Yes $\square$ No □Undetermined Is Property Contributing? ⊠Yes $\square$ No □Undetermined **Priority:** Highly significant as sole remaining $\boxtimes$ High □Medium Low Explain: (see manual for definitions) Armour building Other Information

□Unknown

Type:

□HABS

□Survey

□Other

# **Questions?**

Is prior documentation available

for this resource?

Documentation details

Contact Survey Coordinator History Programs Division, Texas Historical Commission 512/463-5853 history@thc.state.tx.us version 3/2013

□Yes

 $\boxtimes No$ 



TEXAS HISTORICAL COMMISSION							
		HISTORIC RE	SOURCES SURVEY FORM				
PROJECT#	35T		Local ID	04665848			
County	TARRANT		City	FORT WORTH			
Address	2401 Ellis Street						
<b>SECTION 1</b>							
Rasic Inver	tory						

OFOTION 4							
SECTION 1							
Basic Inventory							
Current Name Stone House Bed & Breakfast							
Historic Name Myrtle Robbins Boarding House							
Owner Information:							
Name JB Hicks Status 04665848							
Address 2401 Ellis Street City Fort Worth							
State Texas Zip 76164							
Geographic Location: Latitude: 32.788209 Longitude: -97.350533							
Legal Description (Lot/Block) Lot 1/Block 19							
Addition/Subdivision Exchange Subdivision Year 35T							
Property Type: ⊠Building □Structure □Object □Site □District							
Current Designations:							
□NR District (Is property contributing? □Yes □No)							
□NHL □NR □RTHL □OTHM □HTC □SAL □Local □Other35T							
Architect: 35T Builder: A. C. Bolden							
Construction Date: 1936/1939 ⊠Actual □Estimated Source: Tarrant County Historic Resources							
Survey: Fort Worth, Near North Side and West Side, Westover Hills (1988)							
Function							
Current Use:         □ Agriculture         □ Commerce/trade         □ Defense         □ Domestic         □ Educational							
□Government □Healthcare □Industry/Processing □Recreation/Culture □Religious □Social							
□Vacant □Other: 35T							
Historic Use: □ Agriculture □ Commerce/trade □ Defense □ Domestic □ Educational							
□Government □Healthcare □Industry/Processing □Recreation/Culture □Religious □Social							
□Vacant □Other: 35T							
Image Information							
Recorded by: KIP WRIGHT Date Recorded: AUGUST 2015							
Photo Data: ID# 35T To: 35T Primary Image ID: 35T							



#### **TEXAS HISTORICAL COMMISSION** HISTORIC RESOURCES SURVEY FORM Local ID 04665848 PROJECT# 35T TARRANT County City FORT WORTH 2401 Ellis Street Address **SECTION 2 Architectural Description** General Architectural Description: 2-1/2 story 3-bay house with jerkinhead roof. One-story stoop porch in the center bay has jerkinhead roof. Sandstone retaining wall on east and south sides of property. Matching building with garages & apartments erected in 1939. ☐ Additions, modifications, specify dates: □ Relocated, specify date, former location 35T and information of interest: Stylistic Influence(s) □Log traditional ☐Gothic Revival ☐ Pueblo Revival □ Shinale □International ☐Greek Revival ☐ Romanesque Revival ☐ Spanish Colonial ☐ Post-war Modern □Tudor Revival □Italianate ☐ Folk Victorian □ Neo-Classical □Prairie □Ranch ☐ Second Empire ☐ Colonial Revival ☐Beaux Arts □ Craftsman ☐ Commercial Style □Eastlake ☐ Renaissance Revival ☐Mission ☐ Art Deco ⊠No Style □Queen Anne ☐ Exotic Revival □Monterey □Moderne □Other **Structural Details** Roof Form □Gable □Hipped □Gambrel □Shed ☐ Flat w/ parapet □Mansard □ Pyramidal Other: Jerkinhead **Roof Materials** □Wood shingles □Tile □Metal □Other: 35T **Wall Materials** □Brick □Stucco ⊠Stone ☐Wood shingles Log □Terra Cotta □ Concrete ☐ Siding: Other 35T ☐Metal: □Wood Siding □ Glass □Asbestos □Vinyl □Other: 35T **Windows** □Fixed ☐ Metal Sash □ Casement □ Decorative Screenwork □ Sliding Other: 35T **Doors (Primary Entrance)** ⊠Single door ☐ Double door ☐With transom ☐With sidelights □Other: 35T Plan □L-plan □T-plan ☐ Modified L-plan $\square$ 2-room ☐ Center Passage □ Open □Bungalow □Shotgun □Irregular ☐ Four Square ⊠ Rectangular □Other35T # of Stories: Basement: □None □ Partial □Full Chimneys Specify # 0 □Interior □ Exterior □Brick □Stone □Stucco ☐ Corbelled Caps □Other: 35T PORCHES/CANOPIES Form: ☐ Shed Roof □Flat Roof ☐ Hipped Roof ☐ Gable Roof □Inset Other: Jerkinhead Support: □Wood posts (plain) □Wood posts (turned) ☐ Fabricated metal ☐ Masonry pier ☐Box columns □Classical columns ☐ Tapered box supports ☐ Suspension cables ☐Suspension rods □ Spindlework □ Jigsawn trim ⊠Other: Wood posts on stone piers Materials: □Metal ⊠Wood □Fabric ⊠Other Stone Ancillary Buildings (specify # and type) Other: 2/3 story apt. building with wood Garage 35T Shed 35T Barn 35T siding. 2-story 5-bay stone garage apt. Landscape/Site Features ⊠ Sidewalks □Terracing □ Drives □Well/cistern □Gardens □Stone $\square$ Wood □ Concrete □Brick □Other materials: 35T

Landscape Notes: 35T

			TEXAS	HISTORICAL COM	MISSION		
		HIST	TORIC I	RESOURCES SU	RVEY FOR	PM	
PROJEC	T# 35T			LEGOCKELSSE	RVLI I OI	Local ID 04665848	
County	TARRANT					City FORT W	
Address	2401 Ellis Street						
SECTION							
	cal Information						
	ated Historical Conte	-		Architecture     ∴	□Arts		⊠Commerce
		Education		Exploration	□Heal		☐ Immigration/Settlement
		Military		□Natural Resource		ning/Development	☐Religion/Spirituality
		Social/Cultural		☐ Transportation	□Othe	r: 35T	
	able National Register						
	Associated with events				on to the bro	oad pattern of our	history
	Associated with the live					_	
	Embodies the distinctive						
	master, or possesses h		ue, or re	presents a signifi	icant and di	stinguishable enti	ty whose components
	lack individual distinction						
	Has yielded, or is likely				story of histo	ory	
35T	of Significance:	Architecture, Co	ommerc	e			
	(s) of Significance:	1936-1962					
	of Significance:	⊠National		□State	□Lo	ncal	
Integrit				⊠Design		aterials	⊠Workmanship
⊠Settir	-	⊠Feeling		⊠Association			
	ty notes:	35T					
	ually Eligible?	⊠Yes	□No	□Undetermi	ined		
	Potential NR District?	Yes	□No	□Undetermi	ined		
Is Prop	erty Contributing?	⊠Yes	□No	□Undetermi	ined		
Priority	,.					Significant as exa	ample of historic
	anual for definitions)	⊠High	□Medi	ium 🗆 Low	Explain:	boarding house t	hat lodged stock yards
`	,					workers	
	nformation						
	documentation avail	able ⊠Yes	□No	□Unknown	Тур	e: □HABS [	⊠Survey □Other
for this	resource?						,
Docum	entation details	iant County HIS	SOULC KE	sources Survey:	FOR WORTH	, Near North Side	and west side,

# **Questions?**

Contact Survey Coordinator
History Programs Division, Texas Historical Commission
512/463-5853

Westover Hills (1988), Site #75

history@thc.state.tx.us version 3/2013



		TEXAS HISTORI	CAL COMM	ICCION		
PROJECT # County Address	35T TARRANT 2413 Ellis Street	HISTORIC RESOUI	RCES SUR	Loca	al ID 00829145 City FORT WORT	Н
SECTION 1						
Basic Inver	ntorv					
Current Nan		rl Saloon				
Historic Nan						
Owner Infor	mation:					
Name (	Carroll & McDonald L	LC	Status	35T		
Address 2	2413 Ellis Street		City	Fort Worth		
	Texas		Zip	76164		
Geographic				Longitude:	<u>-97.350512</u>	2
		Lot 4/Block 19				
Addition/Sub					Year	35T
	<b>/pe:</b> ⊠Building □S	structure □Object □Site	□ District			
Current Des	=					
	t (Is property contri	outing? □Yes ⊠No)				
$\square$ NHL $\square$	$NR$ $\square RTHL$ $\square$	OTHM □HTC □SAL	□Local	☐ Other35	Т	
Architect: 3	S5T		Builder:	35T		
Construction	on Date: 1957	⊠Actual □Estimat	ted Source	ce: Tarrant Co	ounty Tax Record	ds
Function						
<b>Current Use</b>	e: □ Agriculture	⊠Commerce/trade	□Defens	e	□Domestic	□Educational
□Governme	ent □Healthcare	☐ Industry/Processing	□Recrea	tion/Culture	□Religious	□Social
□Vacant	□Other: 35T	, ,			J	
Historic Us		⊠Commerce/trade	□Defens	e	□Domestic	□Educational
□Governme	3	☐ Industry/Processing		tion/Culture	□Religious	□Social
□Vacant	□Other: 35T	□ madstry/r rocessing		tion/Outture	□1\cligious	
Image Infor						
Recorded by			Dat	e Recorded:	AUGUST 2015	
Photo Data:	ID# 35T	To: 35T		mary Image II		

#### **TEXAS HISTORICAL COMMISSION** HISTORIC RESOURCES SURVEY FORM PROJECT# Local ID 00829145 35T TARRANT City FORT WORTH County Address 2413 Ellis Street **SECTION 2 Architectural Description** General Architectural Description: 1-story, 5-bay concrete block building with weathered board-and-batten cladding on front. Base of full-façade front deck enclosed with corrugated metal. Faux Frontier façade ☐ Relocated, specify date, former location 35T and information of interest: Stylistic Influence(s) □Log traditional ☐Gothic Revival □ Shinale ☐ Pueblo Revival □International ☐Greek Revival ☐ Romanesque Revival ☐ Spanish Colonial ☐ Post-war Modern □Tudor Revival □Italianate ☐ Folk Victorian □ Neo-Classical □Prairie □Ranch $\square \mathsf{Craftsman}$ ☐ Second Empire ☐ Colonial Revival ☐Beaux Arts ☐ Commercial Style □Eastlake ☐ Renaissance Revival ☐Mission ☐ Art Deco ⊠No Style □Queen Anne ☐ Exotic Revival □Monterey □Moderne □Other **Structural Details** Roof Form □Gable □Hipped □Gambrel □ Shed □Mansard □ Pyramidal Other: 35T **Roof Materials** □Wood shingles □Tile □Composition Shingles □Metal □Other: 35T **Wall Materials** □Brick □Stucco □Stone ☐Wood shingles Log □Terra Cotta **⊠** Concrete ☐ Siding: Other 35T ☐Metal: □Wood Siding □ Glass □Asbestos □Vinyl □Other: 35T **Windows** ⊠Fixed □ Double Hung ☐ Metal Sash □ Casement □ Decorative Screenwork □ Sliding Other: 35T **Doors (Primary Entrance)** ☐With sidelights ⊠Single door ☐ Double door ☐With transom □Other: 35T Plan □L-plan □T-plan ☐ Modified L-plan $\square$ 2-room ☐ Center Passage □ Open □Bungalow □Shotgun □Irregular ☐ Four Square ⊠Rectangular □Other35T # of Stories: Basement: □None □ Partial □Full Chimneys Specify #35T □Interior □ Exterior □Brick □Stone □Stucco ☐ Corbelled Caps □Other: 35T PORCHES/CANOPIES Form: ☐ Shed Roof ☐ Hipped Roof ☐ Gable Roof □Inset □Other: 35T Support: ⊠Wood posts (plain) □Wood posts (turned) ☐ Fabricated metal ☐ Masonry pier ☐Box columns □Classical columns ☐ Tapered box supports ☐ Suspension cables ☐Suspension rods □ Spindlework □ Jigsawn trim □Other: 35T Other35T Materials: ⊠Metal $\boxtimes$ Wood □Fabric Ancillary Buildings (specify # and type) Garage 35T Barn 35T Other: 35T Shed 35T Landscape/Site Features ⊠ Sidewalks □ Drives □Well/cistern □Gardens □Other: 35T □ Terracing ☑Other materials: Faux Frontier "stockade" fence encloses sides □Stone $\square$ Wood $\,\Box \, \text{Concrete}$ Brick and rear of property

Landscape Notes: 35T

## **TEXAS HISTORICAL COMMISSION** HISTORIC RESOURCES SURVEY FORM PROJECT# Local ID 00829145 TARRANT City FORT WORTH County Address 2413 Ellis Street **SECTION 3 Historical Information Associated Historical Context:** □Agriculture ⊠Architecture □Arts ⊠ Commerce □ Communication □ Education □ Exploration □Health ☐ Immigration/Settlement ☐ Planning/Development □Law/Government □Military □ Natural Resources ☐ Religion/Spirituality ☐ Social/Cultural ☐ Science/Technology □Transportation ☐Other: 35T Applicable National Register (NR) Criteria: Associated with events that have made a significant contribution to the broad pattern of our history □В Associated with the lives of persons significant in our past Embodies the distinctive characteristics of a type, period or method of construction or represents the work of a $\boxtimes C$ master, or possesses high artistic value, or represents a significant and distinguishable entity whose components lack individual distinctions Has yielded, or is likely to yield, information important in prehistory of history $\Box D$ Areas of Significance: Architecture, Commerce Period(s) of Significance: N/A Level of Significance: □Local □National □State ⊠Location Integrity: ⊠Design □Materials **⊠Workmanship** Setting **⊠** Association Entire façade has Faux Frontier cladding Integrity notes: Individually Eliqible? □Yes $\boxtimes No$ □Undetermined Within Potential NR District? □Yes $\boxtimes N_0$ □Undetermined Is Property Contributing? □Yes $\boxtimes No$ □Undetermined **Priority:** Façade alteration makes building □Medium $\boxtimes Low$ Explain: □High (see manual for definitions) ineligible for NRHP Other Information Is prior documentation available □Other □Yes $\boxtimes No$ □Unknown Type: □HABS □Survey for this resource?

# **Questions?**


Documentation details

Contact Survey Coordinator History Programs Division, Texas Historical Commission 512/463-5853 history@thc.state.tx.us version 3/2013

35T



## TEXAS HISTORICAL COMMISSION HISTORIC RESOURCES SURVEY FORM PROJECT# Local ID 40011593 City FORT WORTH TARRANT County 2415 Ellis Street Address **SECTION 1 Basic Inventory** Texas Hotel **Current Name** Historic Name Exchange Hotel Owner Information: Name Pik Partners LTD Status Address 2415 Ellis Avenue City Fort Worth State Texas Zip 76164 Geographic Location: Latitude: 32.788759 Longitude: -97.350512 Legal Description (Lot/Block) Lot 17/Block 19 35T Addition/Subdivision Exchange Subdivision Year **Property Type:** ⊠Building □Structure □Object □Site □ District **Current Designations:** $\boxtimes$ NR District (Is property contributing? $\boxtimes$ Yes $\square$ No) $\square$ NHL $\square$ NR □RTHL $\Box$ OTHM □HTC $\square$ SAL □Local □Other35T Architect: 35T Builder: 35T **Construction Date:** 1939 □ Estimated Source: Tarrant County Historic Resources Survey: Fort ⊠Actual Worth, Near North Side and West Side, Westover Hills (1988) **Function Current Use:** □Agriculture □ Commerce/trade □Defense □ Domestic □ Educational □Government □Healthcare ☐ Industry/Processing ☐ Recreation/Culture Religious □ Social □Other: 35T □Vacant **Historic Use:** □Agriculture ⊠Commerce/trade □Defense □ Domestic □ Educational



□ Recreation/Culture

□ Religious

Date Recorded: AUGUST 2015

□ Social

☐ Industry/Processing

□Government

Image Information
Recorded by: KIP

□Vacant

Photo Data:

□Healthcare

□Other: 35T

KIP WRIGHT

ID# 35T

#### TEXAS HISTORICAL COMMISSION HISTORIC RESOURCES SURVEY FORM PROJECT# 35T Local ID 40011593 County TARRANT City FORT WORTH Address 2415 Ellis Street **SECTION 2 Architectural Description** General Architectural Description: 2-story 3-bay brick & terra-cotta block hotel with rectangular floorplan and pouredconcrete foundation. Decorative corbelled cornice. Die-cut metal. Art-Deco style, balcony railing, Balcony is sheathed in metal. Original door? Fluted watertable. Built in the Art Moderne style, it has a high level of architectural integrity. ☐ Additions, modifications, specify dates: 35T ☐ Relocated, specify date, former location 35T and information of interest: Stylistic Influence(s) ☐Gothic Revival □Log traditional □Shingle ☐ Pueblo Revival □International ☐Greek Revival ☐Romanesque Revival □Tudor Revival ☐ Spanish Colonial ☐ Post-war Modern □Italianate ☐ Folk Victorian □ Neo-Classical □Prairie □Ranch ☐ Second Empire □ Colonial Revival ☐Beaux Arts □ Craftsman ☐ Commercial Style □Eastlake ☐ Renaissance Revival ☐Mission ⊠Art Deco ☐ No Style □Queen Anne □Monterey □Other ☐ Exotic Revival ⊠Moderne **Structural Details Roof Form** □Gable □Hipped □Gambrel □Shed ⊠Flat w/ parapet □Mansard □Pyramidal Other: 35T **Roof Materials** ☐Wood shingles ☐ Composition Shingles □Tile □Metal ☐Other: 35T **Wall Materials** □Brick □Stucco □Stone ☐Wood shingles □Log □Terra Cotta □ Concrete ☐Metal: ☐Wood Siding ☐ Siding: Other 35T □Glass □Asbestos □Vinyl ⊠Other: yellow hollow-tile Windows □Fixed ⊠Wood Sash ☐ Metal Sash □ Casement □ Sliding ☐ Decorative Screenwork Other: 35T **Doors (Primary Entrance)** ⊠Single door ☐ Double door □With sidelights □Other: 35T ☐With transom Plan □L-plan □T-plan ☐ Modified L-plan □2-room □ Open ☐ Center Passage □Bungalow ☐ Shotgun □Irregular ☐ Four Square ⊠Rectangular □Other35T # of Stories: Basement: □None □ Partial □Full Chimneys Specify # 0 □ Exterior □ Interior □Brick ☐ Corbelled Caps □Other: 35T □Stone □Stucco **PORCHES/CANOPIES** Form: ☐Shed Roof ☐Flat Roof ☐ Hipped Roof ☐ Gable Roof ⊠Inset □Other: 35T Support: □Wood posts (plain) □Wood posts (turned) ☐ Masonry pier ☐ Fabricated metal ☐Box columns ☐Classical columns ☐ Tapered box supports ☐ Suspension cables ☐ Suspension rods ☐ Spindlework □ Jigsawn trim Materials: □Metal □Wood □Fabric ⊠Other Masonry Ancillary Buildings (specify # and type) Garage 35T Barn 35T Shed 35T Other: 35T Landscape/Site Features ⊠ Sidewalks □ Terracing □ Drives □Well/cistern □Gardens □Other: 35T

☐Other materials: 35T

□Stone

Landscape Notes: 35T

 $\square$ Wood

☐ Concrete

□Brick

#### **TEXAS HISTORICAL COMMISSION** HISTORIC RESOURCES SURVEY FORM Local ID PROJECT# 40011593 TARRANT FORT WORTH County City 2415 Ellis Street Address **SECTION 3 Historical Information Associated Historical Context:** □Agriculture □Arts **⊠**Commerce ☐ Immigration/Settlement □ Communication □ Education □ Exploration □Health □Law/Government □Military □ Natural Resources ☐ Planning/Development ☐ Religion/Spirituality ☐ Social/Cultural □Transportation □Other: 35T ☐ Science/Technology Applicable National Register (NR) Criteria: $\boxtimes \mathsf{A}$ Associated with events that have made a significant contribution to the broad pattern of our history $\Box B$ Associated with the lives of persons significant in our past Embodies the distinctive characteristics of a type, period or method of construction or represents the work of a $\boxtimes C$ master, or possesses high artistic value, or represents a significant and distinguishable entity whose components lack individual distinctions Has yielded, or is likely to yield, information important in prehistory of history $\Box D$ Areas of Significance: Architecture, Commerce Period(s) of Significance: 1939-1962 Level of Significance: □State □Local Integrity: ⊠Location ⊠Design **⊠Workmanship** □ Setting Integrity notes: Building displays high level of architectural integrity Individually Eligible? ⊠Yes □No □Undetermined Within Potential NR District? ⊠Yes □No □Undetermined Is Property Contributing? ⊠Yes $\square$ No □Undetermined **Priority:** Significant as historic hotel that lodged ⊠High □Medium □Low Explain: (see manual for definitions) visitors to stock yards area Other Information Is prior documentation available ⊠Yes $\square$ No □Unknown Type: □HABS □Other ⊠Survey for this resource? Tarrant County Historic Resources Survey: Fort Worth, Near North Side and West Side, Documentation details

# **Ouestions?**

Contact Survey Coordinator History Programs Division, Texas Historical Commission 512/463-5853 history@thc.state.tx.us version 3/2013

Westover Hills (1988), Site #76



## TEXAS HISTORICAL COMMISSION HISTORIC RESOURCES SURVEY FORM PROJECT# Local ID 01923447 City FORT WORTH TARRANT County 2141 N. Commerce Street Address **SECTION 1 Basic Inventory** La Puertita **Current Name** Historic Name 35T Owner Information: Lancarte Children Name Status 35T Fort Worth Address PO Box 4429 City State Texas Zip 76164 Geographic Location: Latitude: 32.784251 Longitude: -97.348109 Legal Description (Lot/Block) Lots 10 and 11/Block 175 Addition/Subdivision M. G. Ellis Addition 35T Year **Property Type:** ⊠Building □Structure □Object □ District **Current Designations:** $\square$ NR District (Is property contributing? $\square$ Yes $\square$ No) $\square$ NHL $\square$ NR $\Box$ RTHL □HTC $\square$ SAL □Local □Other35T Architect: 35T Builder: 35T **Construction Date:** Source: Tarrant County Tax Records 1952 ⊠Actual □ Estimated **Function Current Use:** □ Educational □Agriculture □ Commerce/trade □Defense □ Domestic □Government □Healthcare ☐ Industry/Processing □ Recreation/Culture ⊠ Religious □Social □Other: 35T □Vacant **Historic Use:** □Agriculture □ Commerce/trade □Defense □Domestic □ Educational □Healthcare ☐ Industry/Processing □Government ☐ Recreation/Culture ⊠Religious □ Social □Vacant □Other: 35T Image Information



KIP WRIGHT

ID# 35T

Recorded by: Photo Data:

Date Recorded: AUGUST 2015

#### TEXAS HISTORICAL COMMISSION HISTORIC RESOURCES SURVEY FORM Local ID 01923447 PROJECT# 35T TARRANT County City FORT WORTH 2141 N. Commerce Street Address **SECTION 2 Architectural Description** General Architectural Description: 1-story, 1-bay front-gable yellow-brick church with terra-cotta tile roof. Metal casement windows with transoms. Gabled-front entrance foyer flanked by buttresses. Shed porch on south side, stoop with gabled roof on north side. ☐ Additions, modifications, specify dates: 35T □ Relocated, specify date, former location 35T and information of interest: Stylistic Influence(s) □Log traditional ☐Gothic Revival ☐ Pueblo Revival □International □ Shinale ☐ Greek Revival ☐ Romanesque Revival □Tudor Revival ☐ Spanish Colonial ☐ Post-war Modern □Italianate ☐ Folk Victorian □ Neo-Classical □ Prairie □Ranch ☐ Second Empire □ Craftsman □ Commercial Style □ Colonial Revival ☐Beaux Arts □Eastlake ☐ Renaissance Revival ⊠Mission ☐ Art Deco ☐ No Style ☐ Exotic Revival □Moderne □Other □Queen Anne □Monterey **Structural Details Roof Form** □Gable □Hipped □Gambrel □Shed ☐ Flat w/ parapet □Mansard □ Pyramidal Other: Parapet gable **Roof Materials** ☐Wood shingles ⊠Tile □Composition Shingles □Metal □Other: 35T **Wall Materials** ☐Terra Cotta □ Concrete ⊠Brick ☐ Stucco ⊠ Stone ☐Wood shingles Log □Glass ☐Metal: □Wood Siding ☐ Siding: Other 35T □Asbestos □Vinyl □Other: 35T **Windows** ⊠Fixed □ Double Hung ⊠Wood Sash ⊠Metal Sash ⊠ Casement □Sliding □ Decorative Screenwork Other: 35T **Doors (Primary Entrance)** □ Double door ☐With transom ☐With sidelights ☐ Single door □Other: 35T Plan □L-plan □T-plan ☐ Modified L-plan $\square$ 2-room □ Open ☐ Center Passage □Bungalow □ Shotgun □Four Square □Irregular ⊠Rectangular □Other35T Basement: # of Stories: □None □Partial □Full 1 Chimneys Specify # 0 □Interior □ Exterior ☐ Corbelled Caps □Other: 35T □Brick □Stone □ Stucco **PORCHES/CANOPIES** ⊠Other: Stoop porch with gabled entry Form: ☐Flat Roof ☐ Hipped Roof ☐ Gable Roof □Inset Support: ☐Wood posts (plain) □Wood posts (turned) ☐ Fabricated metal ☐Box columns □Classical columns ☐ Tapered box supports ☐ Suspension cables ☐ Suspension rods □ Spindlework □ Jigsawn trim ☐ Other: None Materials: □Metal $\square$ Wood □Fabric ⊠Other Cast stone entry Ancillary Buildings (specify # and type) Shed 35T Garage 35T Barn 35T Other: 35T Landscape/Site Features ⊠Sidewalks □ Terracing □Drives □Well/cistern □Other: 35T ⊠Gardens □Stone $\square$ Wood □ Concrete □Brick □Other materials: 35T

Landscape Notes:

## **TEXAS HISTORICAL COMMISSION** HISTORIC RESOURCES SURVEY FORM PROJECT# Local ID 01923447 TARRANT City FORT WORTH County 2141 N. Commerce Street Address **SECTION 3 Historical Information Associated Historical Context:** □Agriculture □Arts □ Commerce □ Communication □ Education □ Exploration □Health ☐ Immigration/Settlement ☐ Planning/Development □Law/Government □Military □ Natural Resources ⊠ Religion/Spirituality ☐ Social/Cultural ☐ Science/Technology □Transportation ☐Other: 35T Applicable National Register (NR) Criteria: Associated with events that have made a significant contribution to the broad pattern of our history $\Box B$ Associated with the lives of persons significant in our past Embodies the distinctive characteristics of a type, period or method of construction or represents the work of a $\boxtimes C$ master, or possesses high artistic value, or represents a significant and distinguishable entity whose components lack individual distinctions $\Box D$ Has yielded, or is likely to yield, information important in prehistory of history Areas of Significance: Architecture, Religion/Spirituality Period(s) of Significance: 1952 Level of Significance: □National □State ⊠Local Integrity: ⊠Location ⊠Design **⊠Workmanship** Setting Building has been renovated but maintains historical integrity Integrity notes: Individually Eliqible? □Yes $\boxtimes No$ □Undetermined Within Potential NR District? □Yes $\boxtimes N_0$ □Undetermined Is Property Contributing? □Yes □No □Undetermined Priority: Church is significant due to historical □Medium □Low Explain: $\boxtimes$ High (see manual for definitions) relationship with residential neighborhood Other Information Is prior documentation available □Unknown □Other □Yes $\boxtimes No$ Type: □HABS □Survey for this resource?

# **Questions?**

Documentation details

Contact Survey Coordinator History Programs Division, Texas Historical Commission 512/463-5853 history@thc.state.tx.us version 3/2013

35T



ī	
ı	
3	
X	
Δ	
V	
H	
Π	
C	
1	
r	
١	
P	
1	
(	
١	
Δ	
Ī	
C	
Υ	
٦	
Ν	
l	
Ν	
И	
П	
ς	
S	
1	
ľ	
٦	
Ν	
П	

TTTOTA	DIC	DECOL	ODG GIT	VEY FORM
H 15 I C	)KI	KH3OIII	< ( H.S STIR	CVH.Y HCJKIV

	msrom	C RESCENCES SCR VET TORM	
PROJECT#	_35T	Local ID	01923285
County	TARRANT	City	FORT WORTH
Address	2201 N. Commerce Street		
<b>SECTION 1</b>			
Basic Inven	ntory		
Current Nam	ne Joe T. Garcia's Restaurant		
Historic Nam	ne Joe T. Garcia's Restaurant		
Ours or lesson			·

Owner Information: Lancarte Children Status 35T Name Fort Worth Address PO Box 4429 City State Texas Zip 76164 Geographic Location: Latitude: 32.784526 Longitude: -97.348063 Legal Description (Lot/Block) Lots 1 and 2/Block 174 Addition/Subdivision M. G. Ellis Subdivision 35T Year Property Type: ⊠Building □Structure □Object □Site □ District **Current Designations:**  $\square$ NR District (Is property contributing?  $\square$ Yes  $\square$ No)  $\square$ NHL  $\square$ NR  $\square$ RTHL  $\Box$ HTC  $\square$ SAL □Local □Other35T Architect: 35T Builder: 35T **Construction Date:** ⊠Actual Source: Tarrant County Tax Records 1926 □ Estimated Function **Current Use:** □ Educational □Agriculture ⊠Commerce/trade □Defense □ Domestic □Government □Healthcare ☐ Industry/Processing ☐ Recreation/Culture □Religious □Social □Vacant □Other: 35T **Historic Use:** □Agriculture ⊠Commerce/trade □Defense ⊠Domestic □ Educational □Healthcare ☐ Industry/Processing ☐ Recreation/Culture □Government ☐ Religious □ Social □Vacant □Other: 35T Image Information Date Recorded: AUGUST 2015 Recorded by: KIP WRIGHT

Primary Image ID: 35T



To: 35T

Photo Data:

ID# 35T

#### TEXAS HISTORICAL COMMISSION HISTORIC RESOURCES SURVEY FORM Local ID 01923285 PROJECT# 35T TARRANT City FORT WORTH County 2201 N. Commerce Street Address **SECTION 2 Architectural Description** General Architectural Description: 1-story 3-bay front-gable house with dropped, beveled weatherboard siding. Shed-roof porch has exposed rafter ends 2-bay side addition with weatherboard siding. Original residence converted to restaurant (1935). Additions made in last 80 years resulted in sprawling ☐ Additions, modifications, specify dates: complex over half the block with outbuildings and walled garden area. ☐ Relocated, specify date, former location 35T and information of interest: Stylistic Influence(s) □Log traditional □ Shingle ☐Gothic Revival ☐ Pueblo Revival □International ☐Greek Revival ☐Romanesque Revival ☐Tudor Revival ☐ Spanish Colonial ☐ Post-war Modern ☐ Folk Victorian □Prairie □Italianate □ Neo-Classical Ranch ☐ Second Empire □Colonial Revival ☐Beaux Arts ⊠ Craftsman ☐ Commercial Style □Eastlake ☐ Renaissance Revival ☐Mission ☐ Art Deco ☐ No Style □Queen Anne ☐ Exotic Revival □Monterey □Moderne □Other **Structural Details Roof Form** ⊠Gable □Hipped □Gambrel □Shed ☐ Flat w/ parapet □Mansard □ Pyramidal Other: 35T **Roof Materials** ☐Wood shingles □Tile □Metal □Other: 35T **Wall Materials** □Brick □Terra Cotta □Stucco □Stone ☐Wood shingles □Log □ Concrete ☐Metal: ⊠Wood Sidina ☐ Siding: Other 35T □Glass □Asbestos □VinvI □Other: 35T Windows □Fixed ⊠Wood Sash ☐ Metal Sash □ Casement □ Sliding □ Decorative Screenwork Other: 35T **Doors (Primary Entrance)** ⊠ Double door ☐Single door □With transom ☐With sidelights □Other: 35T Plan ☐Center Passage □L-plan □T-plan ☐ Modified L-plan □2-room □ Open □Bungalow □Shotgun ☐Four Square □Irregular ⊠Rectangular □Other35T # of Stories: □Full 1 Basement: □None □Partial Chimneys Specify # 0 □Interior □ Exterior □Brick □Stone □Stucco ☐ Corbelled Caps □Other: 35T **PORCHES/CANOPIES** Form: ☐Flat Roof ☐ Hipped Roof ☐ Gable Roof □Other: 35T □Inset ⊠Wood posts (plain) Support: □Wood posts (turned) ☐ Masonry pier ☐ Fabricated metal ☐Box columns ☐Classical columns ☐ Tapered box supports ☐ Suspension cables ☐Suspension rods □ Spindlework □Jigsawn trim □Other: 35T ⊠Wood □Fabric Materials: □Metal □Other35T **Ancillary Buildings (specify # and type)** Other: Large restaurant complex with walled Garage 35T Barn 35T Shed 35T gardens Landscape/Site Features □ Drives □Well/cistern ⊠Gardens □Stone $\square$ Wood □ Concrete □Brick □Other materials: 35T

Landscape Notes: 35T

## **TEXAS HISTORICAL COMMISSION** HISTORIC RESOURCES SURVEY FORM PROJECT# Local ID 01923285 TARRANT City FORT WORTH County 2201 N. Commerce Street Address **SECTION 3 Historical Information Associated Historical Context:** □Agriculture □Arts ⊠ Commerce □ Communication □ Education □ Exploration □Health ☐ Immigration/Settlement ☐ Planning/Development □Law/Government □Military □ Natural Resources ☐ Religion/Spirituality ☐ Social/Cultural ☐ Science/Technology □Transportation ☐Other: 35T Applicable National Register (NR) Criteria: Associated with events that have made a significant contribution to the broad pattern of our history □В Associated with the lives of persons significant in our past Embodies the distinctive characteristics of a type, period or method of construction or represents the work of a $\boxtimes C$ master, or possesses high artistic value, or represents a significant and distinguishable entity whose components lack individual distinctions Has yielded, or is likely to yield, information important in prehistory of history $\Box D$ Areas of Significance: Architecture, Commerce Period(s) of Significance: 1935-1962 Level of Significance: **⊠**National □State □Local Integrity: ⊠Location □ Design **⊠Workmanship** Setting **⊠** Association Exterior of former residence maintains intact appearance. Some original interior material. Integrity notes: Individually Eliqible? □Yes $\boxtimes No$ □Undetermined Within Potential NR District? ⊠Yes $\square$ No □Undetermined Is Property Contributing? ⊠Yes □No □Undetermined Priority: Example of early restaurant that would □Medium □Low Explain: $\boxtimes$ High (see manual for definitions) have provided meals to stock yards area. Other Information Is prior documentation available □Unknown □Other □Yes $\boxtimes No$ Type: □HABS □Survey for this resource?

# **Questions?**

Documentation details

Contact Survey Coordinator History Programs Division, Texas Historical Commission 512/463-5853 history@thc.state.tx.us version 3/2013

35T



TEXAS HISTORICAL COMMISSION									
	HISTOR	IC RESOURCES SURVEY FORM							
PROJECT#	35T	Local ID	35T						
County	TARRANT	City	FORT WORTH						
Address									
<b>SECTION 1</b>									
Basic Inventory									
Current Nam	ne Stockyards Entry Columns								

SECTION 1								
Basic Inventory	Basic Inventory							
Current Name	Stockyards E	ntry Columns						
Historic Name								
Owner Information	n:							
Name City o	f Fort Worth		Status	35T				
Address 1000	Throckmorton Stre	eet	City	Fort Worth				
State Fort V	Vorth		Zip	76101				
Geographic Loc	ation: Latitude:	32.785971		Longitude:	-97.34918	38		
Legal Description	n (Lot/Block) <u>Pu</u>	ıblic right-of-way						
Addition/Subdivis	sion				Year	35T		
Property Type:	□Building □Stru	ucture ⊠Object □Site	□Distric	et				
Current Designa	ations:	•						
☐NR District (Is	s property contribu	ting? □Yes □No)						
□NHL □NR	□RTHL □O		□Loca	I □Other35	Γ			
Architect: 35T			Builder	: 35T				
Construction Da	ate: 35T	□Actual □Estima	ted Sou	rce:				
Function								
Current Use:	□Agriculture	☐ Commerce/trade	□Defen	se	□Domestic	☐ Educational		
□Government	□Healthcare	☐ Industry/Processing	□Recre	ation/Culture	□Religious	□Social		
□Vacant	⊠Other: Decora	tive elements			J			
Historic Use:	□Agriculture	☐Commerce/trade	□Defen	se	□Domestic	□Educational		
□Government	□Healthcare	□ Industry/Processing	□Recre	ation/Culture	□Religious	□Social		
□Vacant								
Image Informati	on							
Recorded by: I	KIP WRIGHT		Da	ate Recorded: N	NOVEMBER 20	015		
Photo Data: I	D# 35T	To: 35T	Pr	imary Image IC	): 35T			



#### **TEXAS HISTORICAL COMMISSION** HISTORIC RESOURCES SURVEY FORM Local ID 35T PROJECT# 35T TARRANT City FORT WORTH County 2200 Block N Main Street (Entry Columns) Address **SECTION 2 Architectural Description** General Architectural Description: Decorative reinforced-concrete columns on brick bases with wrought-iron details flank N. Main Street. ☐ Additions, modifications, specify dates: □ Relocated, specify date, former location 35T and information of interest: Stylistic Influence(s) □Log traditional ☐Gothic Revival □ Pueblo Revival □ Shinale □International ☐Greek Revival ☐ Romanesque Revival ☐ Spanish Colonial ☐ Post-war Modern □Tudor Revival □Italianate ☐ Folk Victorian □ Neo-Classical □ Prairie □Ranch $\square \mathsf{Craftsman}$ □ Commercial Style ☐ Second Empire ☐ Colonial Revival ☐Beaux Arts □Eastlake ☐ Renaissance Revival ☐Mission ☐ Art Deco ⊠No Style □Queen Anne ☐ Exotic Revival □Monterey □Moderne □Other **Structural Details** Roof Form $\square$ Hipped ☐ Flat w/ parapet □Gable □Gambrel □Shed □Mansard □ Pyramidal Other: 35T **Roof Materials** □Wood shingles □Tile □Composition Shingles □Metal □Other: 35T Wall Materials □Brick □Stucco □Stone ☐Wood shingles Log □Terra Cotta □ Concrete ☐ Siding: Other 35T ☐Metal: □Wood Siding □ Glass □Asbestos □Vinyl ⊠Other: N/A Windows □Fixed □ Double Hung ☐Wood Sash ☐ Metal Sash □ Casement □ Decorative Screenwork □ Sliding Other: Enclosed **Doors (Primary Entrance)** ☐Single door ☐ Double door □With sidelights ☐With transom □Other: 35T Plan □L-plan □T-plan ☐ Modified L-plan $\square$ 2-room ☐ Center Passage □ Open □Bungalow □Shotgun □Irregular ☐ Four Square □Rectangular □Other35T # of Stories: N/A Basement: □None □ Partial □Full Chimneys Specify # 0 □Interior □ Exterior □Brick □Stone □Stucco ☐ Corbelled Caps □Other: 35T PORCHES/CANOPIES Form: ☐ Shed Roof □Flat Roof ☐ Hipped Roof ☐ Gable Roof □Inset ☐Other: None Support: □Wood posts (plain) □Wood posts (turned) ☐ Fabricated metal ☐ Masonry pier ☐ Suspension cables ☐Box columns □Classical columns ☐ Tapered box supports ☐Suspension rods □ Spindlework □ Jigsawn trim □Other: 35T Other35T Materials: □Metal $\square$ Wood □Fabric Ancillary Buildings (specify # and type) Garage 35T Barn 35T Shed 35T Other: None Landscape/Site Features ⊠ Sidewalks □ Drives □Well/cistern □Gardens □Other: 35T □ Terracing □Stone $\square$ Wood □ Concrete □Brick □Other materials: 35T

Landscape Notes: 35T

## **TEXAS HISTORICAL COMMISSION** HISTORIC RESOURCES SURVEY FORM PROJECT# Local ID City FORT WORTH TARRANT County 2200 Block N Main Street (Entry Columns) Address **SECTION 3 Historical Information Associated Historical Context:** □Agriculture ⊠Architecture □Arts □ Commerce □ Communication □ Education □ Exploration □Health ☐ Immigration/Settlement ☐ Planning/Development □Law/Government □Military □ Natural Resources ☐ Religion/Spirituality ☐ Social/Cultural ⊠Other: 35T ☐ Science/Technology □Transportation Applicable National Register (NR) Criteria: Associated with events that have made a significant contribution to the broad pattern of our history □В Associated with the lives of persons significant in our past Embodies the distinctive characteristics of a type, period or method of construction or represents the work of a $\boxtimes C$ master, or possesses high artistic value, or represents a significant and distinguishable entity whose components lack individual distinctions Has yielded, or is likely to yield, information important in prehistory of history $\Box D$ Areas of Significance: Architecture Period(s) of Significance: Up to 1962 Level of Significance: ⊠National □State □Local ⊠Location Integrity: ⊠Design **⊠**Materials **⊠Workmanship** Setting **⊠** Association Columns have high level of integrity Integrity notes: Individually Eliqible? □Yes $\boxtimes No$ □Undetermined Within Potential NR District? ⊠Yes $\square$ No □Undetermined Is Property Contributing? ⊠Yes □No □Undetermined **Priority:** These two columns match entry columns □Medium □Low Explain: $\boxtimes$ High (see manual for definitions) in 2600 block of N. Main St. Other Information Is prior documentation available $\square$ Yes □Unknown □Other $\boxtimes No$ Type: □HABS □Survey for this resource?

# **Ouestions?**

Documentation details

Contact Survey Coordinator History Programs Division, Texas Historical Commission 512/463-5853 history@thc.state.tx.us version 3/2013



			TEVACILICTORI	CAL COM	MIC	CION		
			TEXAS HISTORI					
			HISTORIC RESOUR	RCES SU	RV			
PROJECT # County	35T TARF	PANT				Local	ID <u>01923382</u> City FORT WOR	TH
Address		N Main Street					ony <u>ron won</u>	· · · · · · · · · · · · · · · · · · ·
SECTION 1								
Basic Inven		0.5.T						
Current Nam		35T	or Co /Horrio Motor Cor Co					
Historic Nam Owner Inform			or Co./Harris Motor Car Co.					
		rte Children		Status		35T		
		ox 4429		City		Fort Worth		
	Гехаs			Zip		76164		
Geographic	Loc	ation: Latitude	e: 32.784914			Longitude:	-97.34904	19
Legal Descr	iption	(Lot/Block) L	ot 13/Block 174					
Addition/Sub	odivis	ion MG Ellis A	Addition				Year	35T
			ructure □Object □Site	□Distri	ct			
<b>Current Des</b>	_							
□NR Distric	t (Is	property contrib	uting? □Yes □No)					
$\square$ NHL $\square$	NR	$\Box$ RTHL $\Box$ C	OTHM □HTC □SAL	□Loca		□Other35T	-	
Architect: 3	35T			Builder	Դ: 3	5T		
Construction Survey: Fort			□Actual ⊠Estimat ide and West Side, Westove				unty Tax Reco	rds, Historic Resources
Function								
<b>Current Use</b>	e:	□Agriculture	☐Commerce/trade	□Defen	se		□Domestic	□ Educational
□Governme	ent	□Healthcare	□Industry/Processing	□Recre	eati	on/Culture	□Religious	□Social
⊠Vacant		☐Other: 35T						
Historic Use	e:	□Agriculture	⊠Commerce/trade	□Defen	ise	!	□Domestic	□Educational
□Governme	ent	□Healthcare	☐ Industry/Processing	□Recre	ati	on/Culture	□Religious	□Social
□Vacant		☐Other: 35T						
Image Infor	matio	on						
Recorded by		(IP WRIGHT					UGUST 2015	
Photo Data:	11	D# 35T	To: 35T	Pı	rim	ary Image ID	: 35T	
						*		
					JOET.	GARCIAS		
					Pas Pas	do Guitat		

#### **TEXAS HISTORICAL COMMISSION** HISTORIC RESOURCES SURVEY FORM PROJECT# Local ID 01923382 35T TARRANT County City FORT WORTH 2208 N Main Street Address **SECTION 2 Architectural Description** General Architectural Description: 1-story, 5-bay brick commercial building constructed as automobile showroom. Caststone inlay and parapet coping provide for a decorative façade. Three center bays, which were display windows, have been covered with concrete pebble-dash panels and two end bays, which were garage entries, have been enclosed. ☐ Relocated, specify date, former location 35T and information of interest: Stylistic Influence(s) □Log traditional □ Shingle ☐Gothic Revival ☐ Pueblo Revival □International ☐Greek Revival ☐ Romanesque Revival □Tudor Revival ☐ Spanish Colonial □ Post-war Modern □Italianate ☐ Folk Victorian ☐ Neo-Classical □ Prairie □Ranch ☐ Second Empire ☐Beaux Arts □ Craftsman □ Commercial Style ☐ Colonial Revival □Eastlake ☐ Renaissance Revival ☐Mission ☐ Art Deco $\square$ Other □Queen Anne ☐ Exotic Revival □Monterey □Moderne **Structural Details Roof Form** □Gable □Shed □Hipped □Gambrel □Mansard □ Pyramidal Other: 35T **Roof Materials** □Wood shingles □Tile □Composition Shingles □Metal □Other: 35T **Wall Materials** ⊠Brick □ Stucco □Stone ☐Wood shingles □Loa □Terra Cotta **⊠** Concrete ☐Metal: □Wood Siding ☐ Siding: Other 35T □Glass □Asbestos □Vinyl □Other: 35T Windows □Fixed □ Double Hung ☐Wood Sash ☐ Metal Sash □ Casement □ Sliding □ Decorative Screenwork Other: Enclosed Doors (Primary Entrance) □ Double door $\square$ With transom ⊠Single door □With sidelights □Other: 35T Plan □L-plan □T-plan ☐ Modified L-plan □2-room □ Open ☐ Center Passage □Bungalow □Shotgun □Irregular ☐ Four Square ⊠Rectangular □Other35T # of Stories: Basement: □None □ Partial □Full Chimneys Specify # 0 □Interior □ Exterior □Other: 35T □Brick □Stone □Stucco ☐ Corbelled Caps **PORCHES/CANOPIES** ☐Flat Roof ☐ Hipped Roof ☐ Gable Roof Form: ☐ Shed Roof □Inset ⊠Other: None Support: ☐Wood posts (plain) □Wood posts (turned) ☐ Masonry pier ☐ Fabricated metal ☐Box columns ☐Classical columns ☐ Tapered box supports ☐ Suspension cables ☐Suspension rods □ Spindlework □ Jigsawn trim □Other: 35T Materials: □Metal □Wood □Fabric □Other35T Ancillary Buildings (specify # and type) Garage 35T Barn 35T Shed 35T Other: None Landscape/Site Features Sidewalks □ Terracing □ Drives □Well/cistern □Gardens □Other: 35T □Other materials: 35T □Stone $\square$ Wood □ Concrete □Brick Landscape Notes: 35T

## **TEXAS HISTORICAL COMMISSION** HISTORIC RESOURCES SURVEY FORM PROJECT# Local ID 01923382 TARRANT City FORT WORTH County 2208 N Main Street Address **SECTION 3 Historical Information** ⊠Commerce **Associated Historical Context:** □Agriculture □Arts □ Communication □ Education □ Exploration □Health ☐ Immigration/Settlement ☐ Planning/Development □Law/Government □Military □ Natural Resources ☐ Religion/Spirituality ☐ Social/Cultural ☐ Science/Technology □Transportation ☐Other: 35T Applicable National Register (NR) Criteria: Associated with events that have made a significant contribution to the broad pattern of our history $\Box B$ Associated with the lives of persons significant in our past Embodies the distinctive characteristics of a type, period or method of construction or represents the work of a master, or possesses high artistic value, or represents a significant and distinguishable entity whose components $\boxtimes C$ lack individual distinctions $\Box D$ Has yielded, or is likely to yield, information important in prehistory of history Areas of Significance: Architecture, Commerce Period(s) of Significance: 1921-1962 Level of Significance: **⊠**National □State □Local Integrity: ⊠Location ⊠Design **⊠**Materials **⊠Workmanship ⊠** Association Integrity notes: 35T Individually Eliqible? ⊠Yes □No □Undetermined Within Potential NR District? ⊠Yes □No □Undetermined Is Property Contributing? □No □Undetermined ⊠Yes An excellent example of a commercial Priority: building erected near Stockyards to $\boxtimes$ High □Medium Low Explain: (see manual for definitions) provide goods and services to those residing or working in burgeoning area. Other Information Is prior documentation available □HABS ⊠Yes □No □Unknown Type: ⊠Survey □ Other for this resource? Historic Resources Survey: Fort Worth, Near North Side and West Side, Westover Hills (1988),

# **Questions?**

Contact Survey Coordinator History Programs Division, Texas Historical Commission 512/463-5853 history@thc.state.tx.us

Site #172.

version 3/2013

Documentation details



## TEXAS HISTORICAL COMMISSION HISTORIC RESOURCES SURVEY FORM PROJECT# Local ID 01923366 TARRANT FORT WORTH County City Address 2228 N Main Street **SECTION 1 Basic Inventory Current Name** Historic Name McCarthy Building/Cliff Majors Chevrolet Dealership Owner Information: Lancarte Children Name Status 01923366 PO Box 4429 Address City Fort Worth State Texas Zip 76164 Geographic Location: Latitude: 32.785455 -97.349051 Longitude: Legal Description (Lot/Block) Lots 9 & 10/Block 74 Addition/Subdivision M G Ellis Addition 35T Year Property Type: ⊠Building □Structure □Object □Site □ District **Current Designations:** $\square$ NR District (Is property contributing? $\square$ Yes $\square$ No) $\square$ NHL $\square$ NR $\square$ RTHL $\Box$ OTHM □HTC $\square$ SAL □Local □Other35T Architect: 35T Builder: 35T **Construction Date:** ⊠Estimated Source: Tarrant County Tax Records, Historic Resources 1927 □Actual Survey: Fort Worth, Near North Side and West Side, Westover Hills (1988) **Function** □ Domestic **Current Use:** □ Agriculture □ Commerce/trade □ Educational □ Defense □Government □Healthcare ☐ Industry/Processing ☐ Recreation/Culture ☐ Religious □ Social ⊠Vacant □Other: 35T **Historic Use:** □Agriculture ⊠Commerce/trade □Defense □ Domestic □ Educational □Government □Healthcare ☐ Industry/Processing □ Recreation/Culture ☐ Religious □ Social □Vacant □Other: 35T Image Information KIP WRIGHT Date Recorded: AUGUST 2015 Recorded by: Photo Data: ID# 35T To: 35T Primary Image ID: 35T



#### TEXAS HISTORICAL COMMISSION HISTORIC RESOURCES SURVEY FORM PROJECT# 35T Local ID 01923366 County TARRANT City FORT WORTH Address 2228 N Main Street **SECTION 2 Architectural Description** General Architectural Description: 1-story, 4-bay brick Spanish Colonial Revival building constructed as automobile showroom. Ochre brick facade with elaborate round-arch corbelled cornice, red terra-cotta tile roof, center and end piers. Brick veneer covers terra-cotta hollow tiles. 3-part commercial storefront mostly intact with hopper transom windows over large display windows. Glass block windows on north elevation. M.H. Southwell, builder, altered façade ca. 1931 □ Relocated, specify date, former location and information of interest: Stylistic Influence(s) □Log traditional □Shingle ☐Gothic Revival ☐ Pueblo Revival □International ☐Greek Revival ☐ Romanesque Revival □Tudor Revival ☐ Spanish Colonial ☐ Post-war Modern ☐ Folk Victorian □Prairie □Italianate □ Neo-Classical □Ranch ☐ Second Empire ☐Beaux Arts □ Craftsman □ Commercial Style □Eastlake ☐ Renaissance Revival ☐ Art Deco ☐No Style □Mission □Queen Anne □ Exotic Revival □ Monterey □Moderne □Other **Structural Details Roof Form** □Gable Hipped □Gambrel □Shed □Mansard □ Pyramidal Other: 35T **Roof Materials** ☐Wood shingles ⊠Tile ☐ Composition Shingles □Metal □Other: 35T **Wall Materials** ⊠Brick □Stucco ☐Terra Cotta □ Concrete □Stone ☐Wood shingles □Log ☐Wood Siding ☐ Siding: Other 35T □Glass □Vinyl ☐Metal: □Asbestos □Other: 35T Windows ⊠ Fixed □ Double Hung ⊠Wood Sash ☐ Metal Sash **⊠**Casement □Sliding □ Decorative Screenwork Other: 35T **Doors (Primary Entrance)** ⊠ Double door Single door ⊠With transom ☐ Other: Sidelights covered Plan □T-plan □L-plan ☐ Modified L-plan $\square$ 2-room □ Open ☐ Center Passage □ Bungalow □ Shotgun □Irregular ☐ Four Square ⊠ Rectangular □Other35T # of Stories: Basement: □None □Partial □Full Chimnevs Specify # 0 □Interior □ Exterior □Brick □Stone □Stucco ☐ Corbelled Caps □Other: 35T **PORCHES/CANOPIES** Form: ☐Shed Roof ☐Flat Roof ☐ Hipped Roof ☐Gable Roof □Inset ⊠Other: None Support: □Wood posts (plain) □Wood posts (turned) ☐ Masonry pier ☐ Fabricated metal ☐Box columns ☐ Tapered box supports ☐ Classical columns ☐ Suspension cables ☐Suspension rods □ Spindlework □ Jigsawn trim ☐Other: 35T Materials: □Metal $\square$ Wood □Fabric □Other35T Ancillary Buildings (specify # and type) Garage 35T Barn 35T Shed 35T Other: 35T Landscape/Site Features Sidewalks □Well/cistern □ Terracing □Drives □Gardens □Other: 35T □Stone $\square$ Wood □ Concrete Brick ☐ Other materials: 35T

Landscape Notes: 35T

			TEXA	S HISTORICAL COMM	MISSION			
	HISTORIC RESOURCES SURVEY FORM							
PROJECT# 3	85T					Local ID 0192336	36	
	ARRANT	<u> </u>				City FORT WC		
Address 2	228 N Main Street							
	SECTION 3							
Historical Info								
	istorical Context	•		⊠Architecture	□Arts		⊠Commerce	
☐ Communication		Education		□ Exploration	□Hea		☐Immigration/Settlement	
□Law/Governm		/lilitary		□Natural Resources		ning/Development	☐ Religion/Spirituality	
□Science/Tech	0,	Social/Cultural		□Transportation	□Othe	er: 35T		
	ational Register (							
				nificant contribution	n to the br	oad pattern of our	history	
☐B Associ	ated with the lives	of persons si	gnifica	nt in our past				
Embod	lies the distinctive	characteristic	s of a t	ype, period or metl	hod of co	nstruction or repres	sents the work of a	
		h artistic valu	ie, or re	epresents a signific	ant and d	istinguishable entit	y whose components lack	
individu	ual distinctions							
□D Has yie	elded, or is likely to	yield, inform	ation ir	nportant in prehisto	ory of hist	ory		
Areas of Sign	nificance: Are	chitecture, Co	mmer	e				
35T								
Period(s) of S		1927-1962						
Level of Sign	ificance:	⊠National		□State		ocal		
Integrity:		⊠Location		⊠Design		laterials	⊠Workmanship	
⊠Setting		⊠Feeling		⊠Association				
Integrity note	s:	35T						
Individually E		⊠Yes	□No	□Undetermin	ed			
Within Potent	tial NR District?	⊠Yes	$\square$ No	□Undetermin	ed			
Is Property C	ontributing?	⊠Yes	□No	□Undetermin	ed			
							nple of a commercial	
Priority: (see manual for definitions) ⊠Hi		⊠High	□Med	lium □Low E	Explain:		near Stockyards to	
		g					d services to those	
011 1 (	- 4					residing or working	ng in the burgeoning area.	
Other Informa		.la						
for this resou	mentation availab rce?	ole ⊠Yes	□No	$\square$ Unknown	Тур	e: □HABS D	⊠Survey □Other	
	Histor	ric Resources	Surve	y: Fort Worth, Near	r North Si	de and West Side,	Westover Hills (1988),	
Documentation	n details	470	_	,	_	,	` -//	

Questions?
Contact Survey Coordinator History Programs Division, Texas Historical Commission 512/463-5853 history@thc.state.tx.us version 3/2013

Site #173



### TEXAS HISTORICAL COMMISSION HISTORIC RESOURCES SURVEY FORM PROJECT# Local ID 01922602 TARRANT City FORT WORTH County Address 2225 N Main Street **SECTION 1 Basic Inventory Current Name** Wilson Leather Historic Name 35T Owner Information: North Main Leather LLC 35T Name Status 2225 N. Main Street Fort Worth Address City State Texas Zip 76164 Geographic Location: Latitude: 32.785399 Longitude: -97.349330 Lot 7/Block 165 Legal Description (Lot/Block) Addition/Subdivision North Fort Worth 35T Year Property Type: ⊠Building □Structure □Object □Site □ District **Current Designations:** $\square$ NR District (Is property contributing? $\square$ Yes $\square$ No) $\square$ NHL $\square$ NR $\square$ RTHL $\Box$ OTHM $\Box$ HTC $\square$ SAL □Local □Other35T Architect: 35T Builder: 35T Source: Tarrant County Tax Records Construction Date: 1910 ⊠Actual □ Estimated **Function Current Use:** □Agriculture ⊠Commerce/trade □Defense □Domestic □ Educational □Government □Healthcare ☐ Industry/Processing ☐ Recreation/Culture □ Religious □ Social □Vacant □Other: 35T ⊠Commerce/trade □Defense Domestic □ Educational **Historic Use:** □Agriculture □Government □Healthcare ☐ Industry/Processing ☐ Recreation/Culture □Religious □ Social □Vacant □Other: 35T **Image Information** KIP WRIGHT Date Recorded: AUGUST 2015 Recorded by: Photo Data: ID# 35T To: 35T Primary Image ID: 35T



#### TEXAS HISTORICAL COMMISSION HISTORIC RESOURCES SURVEY FORM PROJECT# 35T Local ID 01922602 County TARRANT City FORT WORTH Address 2225 N Main Street **SECTION 2 Architectural Description** General Architectural Description: 1-story, 2-bay building with flat roof. Terra-cotta hollow-tile construction and bricked-in segmental-arch windows are visible on side elevations. Weatherboard façade with Faux Frontier fake-front parapet, full-façade metal □ Additions, modifications, specify dates: shed awning. Poured-concrete rear addition □ Relocated, specify date, former location 35T and information of interest: Stylistic Influence(s) □Log traditional □ Shingle ☐Gothic Revival ☐ Pueblo Revival □ International ☐Greek Revival ☐ Romanesque Revival ☐Tudor Revival ☐ Spanish Colonial ☐ Post-war Modern □Italianate ☐ Folk Victorian □ Neo-Classical □Prairie □Ranch ☐ Second Empire □ Colonial Revival ☐Beaux Arts □ Craftsman □ Commercial Style □Eastlake ☐ Renaissance Revival ☐Mission ☐ Art Deco ☐ No Style □Queen Anne ☐ Exotic Revival □Monterey □Moderne ⊠Other **Structural Details Roof Form** □Hipped □ Pyramidal □Gable □Gambrel □Shed □Mansard Other: 35T **Roof Materials** □Tile □Composition Shingles □Other: 35T ☐Wood shingles ⊠Metal **Wall Materials** □Brick □Stone ⊠Terra Cotta □ Concrete □Stucco ☐Wood shingles □Log ☐Metal: □Wood Siding ☐ Siding: Other 35T □Glass □Asbestos □Vinyl □Other: 35T **Windows** ⊠Fixed ⊠Wood Sash ⊠Metal Sash □ Casement □ Double Hung □ Decorative Screenwork □ Sliding Other: 35T **Doors (Primary Entrance)** ⊠Single door ⊠ Double door ☐With transom □With sidelights □Other: 35T Plan □L-plan □T-plan ☐ Modified L-plan □2-room □ Open ☐ Center Passage □Bungalow □ Shotgun □Irregular ☐ Four Square ⊠Rectangular □Other35T # of Stories: 1 Basement: □None □Partial □Full Chimneys Specify # 0 □ Exterior □Interior □Brick □Stone □Stucco ☐ Corbelled Caps □Other: 35T **PORCHES/CANOPIES** Form: ☐Shed Roof ☐Flat Roof ☐ Hipped Roof ☐Gable Roof □Inset ⊠Other: Metal shed awning ☐Wood posts (turned) Support: □Wood posts (plain) ☐ Masonry pier ☐ Fabricated metal ☐Box columns ☐ Classical columns ☐ Tapered box supports ☐ Suspension cables □Other: 35T ☐Suspension rods □ Spindlework □ Jigsawn trim

### Materials: ☐Other35T ⊠Metal $\square$ Wood □Fabric **Ancillary Buildings (specify # and type)** Shed 35T Other: 35T Garage 35T Barn 35T Landscape/Site Features Sidewalks □Other: 35T □ Terracing □Drives □Well/cistern □Gardens □Stone $\square$ Wood □Other materials: 35T □ Concrete □Brick Landscape Notes: 35T

TEXAS HISTORICAL COMMISSION							
	HISTORIC RESOURCES SURVEY FORM						
PROJECT # 35T			Local ID 019226	602			
County TARRANT			City FORT W	ORTH			
Address 2225 N Main Street							
OF OTION A							
SECTION 3 Historical Information							
Associated Historical Contex	t:   Agriculture	⊠Architecture	□Arts	⊠Commerce			
	Education	☐ Exploration	□Health	☐ Immigration/Settlement			
	Military	☐Natural Resources	☐ Planning/Development	□ Religion/Spirituality			
	Social/Cultural	☐ Transportation	☐ Other: 35T	□ religion/Spirituality			
Applicable National Register		<u> Папоропацоп</u>	□ Other. 001	<del></del>			
	` '	ignificant contribution t	o the broad pattern of our	history			
□B Associated with the live			io ino broad pattorn or out	····etery			
		•	od of construction or repre	esents the work of a			
			nt and distinguishable ent				
lack individual distinctio			aa a.aga.aaa.a a	,			
□D Has yielded, or is likely	to yield, information	n important in prehistor	y of history				
	rchitecture, Comme		,				
35T	•						
Period(s) of Significance:	1910-1962						
Level of Significance:	□National	□State	□Local				
Integrity:	⊠Location	□Design	□Materials	□Workmanship			
⊠Setting	□Feeling	□Association		·			
Integrity notes:		has non-historic façad	e.				
Individually Eligible?	□Yes ⊠No	-					
Within Potential NR District?	□Yes ⊠No						
Is Property Contributing?	□Yes ⊠No						
Priority:			Some historic el	ements are visible, but			
(see manual for definitions)	□High □M	edium ⊠Low Ex	miain:	n heavily altered			
Other Information			5 d	g and ou			
Is prior documentation availa	ble		<b>T</b>				
for this resource?	□Yes ⊠N	No □Unknown	<b>Type:</b> □HABS	☐Survey ☐Other			
Documentation details 35T							

## **Questions?**

Contact Survey Coordinator History Programs Division, Texas Historical Commission 512/463-5853

history@thc.state.tx.us

version 3/2013



### TEXAS HISTORICAL COMMISSION HISTORIC RESOURCES SURVEY FORM PROJECT# Local ID 01922610 TARRANT FORT WORTH City County Address 2229 N Main Street **SECTION 1 Basic Inventory Current Name** Cohn-Alberts Center Historic Name Owner Information: Alberts Texas Properties LLC Name Status 20747 Lowena Court Address City Saratoga 95070 State California Zip Geographic Location: Latitude: 32.785631 Longitude: -97.349341 Legal Description (Lot/Block) Lot 8 & 9/Block 165 Addition/Subdivision North Fort Worth 35T Year Property Type: ⊠Building □Structure □Object □ District **Current Designations:** $\square$ NR District (Is property contributing? $\square$ Yes $\square$ No) $\square$ NHL $\square$ NR $\square$ RTHL $\Box$ HTC $\square$ SAL □Local □Other35T Architect: 35T Builder: 35T Source: Tarrant County Tax Records Construction Date: 1920 □Actual □ Estimated **Function Current Use:** □Agriculture ⊠Commerce/trade □Defense □Domestic □ Educational □Government □Healthcare ☐ Industry/Processing ☐ Recreation/Culture □ Religious □ Social □Vacant □Other: 35T ⊠Commerce/trade □Defense Domestic □ Educational **Historic Use:** □Agriculture □Government □Healthcare ☐ Industry/Processing ☐ Recreation/Culture □Religious □ Social □Vacant □Other: 35T **Image Information** KIP WRIGHT Date Recorded: AUGUST 2015 Recorded by: Photo Data: ID# 35T To: 35T Primary Image ID: 35T



#### TEXAS HISTORICAL COMMISSION HISTORIC RESOURCES SURVEY FORM PROJECT# 35T Local ID 01922610 County TARRANT City FORT WORTH Address 2229 N Main Street **SECTION 2 Architectural Description** General Architectural Description: 1-story, 5-bay brick building with rectangular plan. Roofless, windowless, brick garage with corbelled parapet adjacent to rear elevation. Historic brick with enclosed segmental-arch windows and doors is visible on side and rear elevations. Stepped-brick Faux Frontier fake-front parapet with corbled cornices. ☐ Additions, modifications, specify dates: Remodelled store fronts with metal-frame doors and windows. Sanborn Map (1958) indicates this was 2-story building □ Relocated, specify date, former location 35T and information of interest: Stylistic Influence(s) □Log traditional □ Shingle ☐Gothic Revival ☐ Pueblo Revival □ International ☐Greek Revival ☐ Romanesque Revival ☐Tudor Revival ☐ Spanish Colonial ☐ Post-war Modern □Italianate ☐ Folk Victorian □ Neo-Classical □Prairie □Ranch ☐ Second Empire □ Colonial Revival ☐Beaux Arts □ Craftsman □ Commercial Style □Eastlake ☐ Renaissance Revival ☐Mission ☐ Art Deco ☐ No Style □Queen Anne ☐ Exotic Revival □Monterey □Moderne ⊠Other **Structural Details Roof Form** □Gable □Hipped □ Pyramidal □Gambrel □Shed □Mansard Other: 35T **Roof Materials** ☐Wood shingles □Tile □Composition Shingles □Other: 35T □Metal **Wall Materials** □ Concrete ⊠Brick □Stone ⊠Terra Cotta □Stucco ☐Wood shingles □Log □Glass ☐Metal: □Wood Siding ☐ Siding: Other 35T □Asbestos □Vinyl □Other: 35T **Windows** ⊠Fixed ☐Wood Sash ⊠Metal Sash □ Casement □ Double Hung □ Decorative Screenwork □ Sliding Other: 35T **Doors (Primary Entrance)** ⊠Single door □ Double door ☐With transom □With sidelights □Other: 35T Plan □L-plan □T-plan ☐ Modified L-plan □2-room □ Open ☐ Center Passage □Bungalow □ Shotgun ☐Four Square □Irregular ⊠Rectangular □Other35T # of Stories: 1 Basement: □None □Partial □Full Chimneys Specify # 0 □ Exterior □ Interior □Brick □Stone □Stucco ☐ Corbelled Caps □Other: 35T **PORCHES/CANOPIES** ⊠Other: Full-façade Mission-style metal-tile ☐Flat Roof Form: ☐ Shed Roof ☐ Hipped Roof ☐ Gable Roof □Inset awning Support: □Wood posts (plain) □Wood posts (turned) ☐ Masonry pier ☐ Fabricated metal ☐Box columns ☐ Tapered box supports ☐ Suspension cables ☐ Classical columns ☐Suspension rods □ Spindlework □ Jigsawn trim □Other: 35T Materials: ⊠Metal $\boxtimes \mathsf{Wood}$ □Fabric ⊠Other Tile

# Ancillary Buildings (specify # and type)

Garage 35T Barn 35T Shed 35T Other: 35T

Landscape/Site Features

Sidewalks □Terracing □Drives □Well/cistern □Gardens □Other: 35T

□Stone □Wood □Concrete □Brick □Other materials: 35T

Landscape Notes: 35T

### **TEXAS HISTORICAL COMMISSION** HISTORIC RESOURCES SURVEY FORM Local ID PROJECT# 01922610 TARRANT FORT WORTH County City 2229 N Main Street Address **SECTION 3 Historical Information Associated Historical Context:** □Agriculture □Arts **⊠**Commerce ☐ Immigration/Settlement □ Communication □ Education □ Exploration □Health □Law/Government □Military □ Natural Resources ☐ Planning/Development ☐ Religion/Spirituality ☐ Social/Cultural □Transportation □Other: 35T ☐ Science/Technology Applicable National Register (NR) Criteria: $\boxtimes \mathsf{A}$ Associated with events that have made a significant contribution to the broad pattern of our history $\Box B$ Associated with the lives of persons significant in our past Embodies the distinctive characteristics of a type, period or method of construction or represents the work of a $\boxtimes C$ master, or possesses high artistic value, or represents a significant and distinguishable entity whose components lack individual distinctions Has yielded, or is likely to yield, information important in prehistory of history $\Box D$ Areas of Significance: Architecture, Commerce Period(s) of Significance: 1920-1962 Level of Significance: □ National □State □Local Integrity: ⊠Location □ Design □ Materials □Workmanship Setting □ Feeling □ Association Historic building has completely rebuilt façade. Integrity notes: Individually Eligible? □Yes $\boxtimes No$ □Undetermined Within Potential NR District? □Yes $\boxtimes No$ □Undetermined Is Property Contributing? □Yes $\boxtimes No$ □Undetermined **Priority:** Some historic elements are visible, but □High □Medium ⊠Low Explain: (see manual for definitions) building has been heavily altered. Other Information Is prior documentation available □Yes $\boxtimes No$ □Unknown Type: □HABS □Survey □Other for this resource?

### **Questions?**

Contact Survey Coordinator History Programs Division, Texas Historical Commission 512/463-5853

35T

history@thc.state.tx.us

Documentation details

version 3/2013



1	
ı	
F	
١	
ľ	
Δ	
۲	
ς	
ı	
H	
II	
Ç	
3	
Т	
r	
١	
Ę	
9	
ľ	
۲	
7	
Δ	
I	
۲	
ĭ	
۲	
1	
١.	
Л	
١	
u	
II	
L	
3	
ς	
I	
ſ	
N	
١	
ı	

## HISTORIC RESOURCES SURVEY FORM

PROJECT#	35T	Local ID	01922629-A
County	TARRANT	- City	FORT WORTH
Address	2239-A N Main Street		

SECTION 1						
Basic Inventory						
Current Name Igni's Fashion & Design						
Historic Name 35T						
Owner Information:						
Name Arminio & Maria Serrano Status						
Address 2239 N. Main Street Cit	ty Fort Worth					
State Texas Zip						
Geographic Location: Latitude: 32.785854	Longitude: -97.349336					
Legal Description (Lot/Block) Lot 10/Block 165						
Addition/Subdivision North Fort Worth Year 35T						
Property Type: ⊠Building □Structure □Object □Site □District						
<b>Current Designations:</b>						
□NR District (Is property contributing? □Yes □No)						
	Local □Other35T					
Architect: 35T Bui	ilder: 35T					
Construction Date: 1940 ⊠Actual □Estimated	Tarrant County Tax Records					
Function						
Current Use: ☐ Agriculture ☐ Commerce/trade ☐ D	efense					
□Government □Healthcare □Industry/Processing □R	ecreation/Culture □Religious □Social					
□Vacant □Other: 35T	<u>-</u>					
Historic Use: ☐ Agriculture ☐ Commerce/trade ☐ D	efense					
□Government □Healthcare □Industry/Processing □R	ecreation/Culture □Religious □Social					
□Vacant □Other: 35T	□Vacant □Other: 35T					
Image Information						
Recorded by: KIP WRIGHT	Date Recorded: AUGUST 2015					
Photo Data: ID# 35T To: 35T	Primary Image ID: 35T					



#### TEXAS HISTORICAL COMMISSION HISTORIC RESOURCES SURVEY FORM PROJECT# 35T Local ID 01922629-A County TARRANT City FORT WORTH Address 2239 N Main Street **SECTION 2 Architectural Description** General Architectural Description: 1-story, 1-bay concrete-block building with rear portion clad in dropped-weatherboard siding. Façade has painted fake front. It appears that wood parapet was added at later date. □ Relocated, specify date, former location 35T and information of interest: Stylistic Influence(s) □Log traditional □ Shinale ☐Gothic Revival ☐ Pueblo Revival □International ☐Greek Revival ☐Romanesque Revival ☐Tudor Revival ☐ Spanish Colonial □ Post-war Modern □Italianate ☐ Folk Victorian □ Neo-Classical □Prairie □Ranch ☐ Second Empire □ Colonial Revival ☐Beaux Arts □ Craftsman □ Commercial Style □Eastlake ☐ Renaissance Revival ☐Mission ☐ Art Deco □ Queen Anne ☐ Exotic Revival □Monterey □Moderne □ Other **Structural Details Roof Form** □Gable □Hipped □Gambrel □Shed □ Pyramidal □Mansard Other: 35T **Roof Materials** ☐Wood shingles □Tile □ Composition Shingles □Metal □Other: 35T **Wall Materials** □Brick ☐Wood shingles □Terra Cotta ⊠Stucco □Stone Log ☐Metal: □Wood Siding ☐ Siding: Other 35T □Glass □Asbestos □Vinyl □Other: 35T Windows ⊠Fixed □ Double Hung □Wood Sash □ Casement □Sliding ☐ Decorative Screenwork Other: 35T **Doors (Primary Entrance)** □ Double door ⊠Single door □With transom □With sidelights □Other: 35T Plan ☐ Center Passage □L-plan □T-plan ☐ Modified L-plan $\square$ 2-room □ Open □Bungalow □ Shotgun ☐ Four Square □Irregular ⊠Rectangular □Other35T # of Stories: Basement: □None □Partial □Full Chimneys Specify # 0 □ Interior □ Exterior □Brick ☐ Corbelled Caps □Other: 35T □Stone □Stucco PORCHES/CANOPIES ☐Flat Roof Form: ⊠Shed Roof ☐ Hipped Roof ☐Gable Roof □Other: 35T □Inset Support: □Wood posts (turned) ☐Masonry pier ☐ Fabricated metal ⊠Wood posts (plain) ☐Box columns ☐ Classical columns ☐ Tapered box supports ☐ Suspension cables

□Jigsawn trim

□Other35T

Shed 35T

□Gardens

□ Other materials: 35T

□Well/cistern

□Brick

□Other: 35T

□Other: 35T

Other: 2239-B N. Main (Site 01922629-B)

☐Suspension rods

Landscape/Site Features

Landscape Notes: 35T

□Metal

Ancillary Buildings (specify # and type)

□ Terracing

 $\square$ Wood

Materials:

Garage 35T

Sidewalks

□Stone

□ Spindlework

Barn 35T

□Drives

□ Concrete

□Fabric

 $\boxtimes \mathsf{Wood}$ 

TEXAS HISTORICAL COMMISSION						
	HISTORI	C RESOURCES SURV	EY FORM			
PROJECT # 35T			Local ID 019226			
County TARRANT			City FORT W	ORTH		
Address 2239 N Main Street						
SECTION 3						
Historical Information						
Associated Historical Conte	<b>(t:</b> □Agriculture	⊠Architecture	□Arts	⊠Commerce Section 1		
	Education	□Exploration	□Health	☐ Immigration/Settlement		
	∃Military	□ Natural Resources	☐Planning/Development	☐ Religion/Spirituality		
	Social/Cultural	□Transportation	☐Other: 35T			
Applicable National Register		Папоропалоп				
		ignificant contribution	to the broad pattern of our	history		
□B Associated with the live		-	р	,		
		•	od of construction or repre	sents the work of a		
			nt and distinguishable enti			
lack individual distinction				,		
□D Has yielded, or is likely	to yield, information	n important in prehistor	y of history			
	rchitecture, Commo		,			
35T	,					
Period(s) of Significance:	1940-1962					
Level of Significance:	□National	□State	□Local			
Integrity:	⊠Location	□Design	□Materials	□Workmanship		
⊠Setting	□Feeling	□Association		·		
Integrity notes:		s received heavy altera	ations that have diminished	d its integrity.		
Individually Eligible?	□Yes ⊠N			<u> </u>		
Within Potential NR District?	□Yes ⊠N	o Undetermine	d			
Is Property Contributing?	□Yes ⊠N					
Priority:			Building annears	ineligible for NRHP due		
(see manual for definitions)	□High □M	edium ⊠Low Ex	to heavy alteration			
Other Information			•			
Is prior documentation availa	ablevas	No □Unknown	Type: DHARS			
for this resource?	□Yes ⊠N	NO UNKNOWN	Type: □HABS	□Survey □Other		
Documentation details 35T						

## **Questions?**

Contact Survey Coordinator History Programs Division, Texas Historical Commission 512/463-5853 history@thc.state.tx.us version 3/2013



### TEXAS HISTORICAL COMMISSION HISTORIC RESOURCES SURVEY FORM PROJECT# Local ID 01922629-B TARRANT FORT WORTH County City Address 2239-B N Main Street **SECTION 1 Basic Inventory Current Name** Igni's Novias Y Quinceaneras Historic Name 35T Owner Information: Arminio & Maria Serrano Name Status 2239 N. Main Street Fort Worth Address City 76164 State Texas Zip Geographic Location: Latitude: 32.785805 -97.349608 Longitude: Legal Description (Lot/Block) Lot 10/Block 165 Addition/Subdivision North Fort Worth Year 35T **Property Type:** ⊠Building □Structure □Object □Site □ District **Current Designations:** $\square$ NR District (Is property contributing? $\square$ Yes $\square$ No) $\square$ NR □RTHL □HTC □SAL □Local □Other35T Builder: 35T Architect: 35T **Construction Date:** 1940 ⊠Actual □Estimated **Tarrant County Tax Records Function Current Use:** □Agriculture □Defense □ Domestic □ Educational ⊠Commerce/trade □Government □Healthcare ☐ Industry/Processing ☐ Recreation/Culture □Religious □ Social □Other: 35T □Vacant **Historic Use:** ⊠Commerce/trade □Domestic □Agriculture □ Defense □ Educational □Government □Healthcare ☐ Industry/Processing ☐ Recreation/Culture □Religious □ Social □Other: 35T □Vacant **Image Information** KIP WRIGHT Date Recorded: AUGUST 2015 Recorded by: Photo Data: ID# 35T To: 35T Primary Image ID: 35T

### TEXAS HISTORICAL COMMISSION HISTORIC RESOURCES SURVEY FORM PROJECT# 35T Local ID 01922629-B County TARRANT City FORT WORTH Address 2239 N Main Street **SECTION 2 Architectural Description** General Architectural Description: 1-story, 3-bay concrete-block building with stucco siding. Metal frame windows and door was formerly a 2-bay garage. □ Relocated, specify date, former location 35T and information of interest: Stylistic Influence(s) □Log traditional □ Shingle ☐Gothic Revival ☐ Pueblo Revival □International ☐Tudor Revival ☐ Greek Revival ☐ Romanesque Revival ☐ Spanish Colonial ☐ Post-war Modern □Italianate ☐ Folk Victorian ☐ Neo-Classical □Prairie □Ranch ☐ Second Empire □ Colonial Revival ☐Beaux Arts □ Craftsman □ Commercial Style ☐Mission ☐ Art Deco □Eastlake ☐ Renaissance Revival □Other □ Queen Anne ☐ Exotic Revival ☐ Monterey □Moderne **Structural Details Roof Form** □Gable □Hipped □Gambrel □Pyramidal □Shed □Mansard Other: 35T **Roof Materials** ☐Wood shingles □Tile □Composition Shingles □Metal □Other: 35T **Wall Materials** □Brick ⊠ Stucco □Stone ☐Wood shingles □Log ☐Terra Cotta **⊠**Concrete ☐Metal: ☐ Siding: Other 35T □Glass □Vinyl □Wood Siding □Asbestos □Other: 35T **Windows** ⊠Fixed □ Double Hung ☐Wood Sash ⊠Metal Sash □ Casement □Slidina ☐ Decorative Screenwork Other: 35T **Doors (Primary Entrance)** ⊠Single door ☐ Double door ☐With transom □With sidelights □Other: 35T Plan □L-plan □T-plan ☐ Modified L-plan ☐ Center Passage Bungalow □ Shotgun □2-room □ Open ☐ Four Square □Irregular ⊠Rectangular □Other35T # of Stories: 1 Basement: □None □Partial □Full Chimneys Specify # 0 □Interior □ Exterior □Brick ☐ Corbelled Caps □Other: 35T □Stone □Stucco **PORCHES/CANOPIES**

Form: ☐Shed Roof ☐Flat Roof ☐ Hipped Roof ☐Gable Roof □Inset ⊠Other: None □Wood posts (plain) □Wood posts (turned) ☐ Masonry pier ☐ Fabricated metal Support: ☐Box columns ☐Classical columns ☐ Tapered box supports ☐ Suspension cables ☐Suspension rods □ Spindlework □ Jigsawn trim □Other: 35T ☐Other35T Materials: □Metal  $\square$ Wood □Fabric Ancillary Buildings (specify # and type) Garage 35T Shed 35T Other: 35T Barn 35T Landscape/Site Features □Sidewalks □Terracing □Drives □Well/cistern □Gardens □Other: 35T □ Stone  $\square$ Wood Brick □ Other materials: 35T □ Concrete Landscape Notes: 35T

	TEXAS HISTORICAL COMMISSION						
HISTORIC RESOURCES SURVEY FORM							
PROJECT # 35T		0 1120 0 0 11 0 20 0 0 11 1	Local ID 019226	20_R			
County TARRANT			City FORT W				
Address 2239 N Main Street			- ', <u></u>				
SECTION 3							
Historical Information							
Associated Historical Context	•	⊠Architecture	□Arts	⊠Commerce			
	Education	□ Exploration	□Health	☐Immigration/Settlement			
	Military	□ Natural Resources	☐Planning/Development	☐Religion/Spirituality			
3	Social/Cultural	□Transportation	□Other: 35T				
Applicable National Register (	•						
⋈A Associated with events the state of	nat have made a si	gnificant contribution to	o the broad pattern of our	history			
□B Associated with the lives	of persons signific	ant in our past					
Embodies the distinctive	characteristics of a	a type, period or metho	d of construction or repre	sents the work of a			
⊠C master, or possesses high	h artistic value, or	represents a significar	nt and distinguishable ent	ity whose components			
lack individual distinction	S						
□D Has yielded, or is likely to	o yield, information	important in prehistory	y of history				
Areas of Significance: Ar	chitecture, Comme	erce					
35T							
Period(s) of Significance:	1940-1962						
Level of Significance:	□National	□State	□Local				
Integrity:	⊠Location	⊠Design	□Materials	□Workmanship			
⊠Setting	□Feeling	□Association					
Integrity notes:	Loss of architect	ural integrity due to alte	eration.				
Individually Eligible?	□Yes ⊠No	□ Undetermined	t				
Within Potential NR District?	□Yes ⊠No	□ Undetermined	d				
Is Property Contributing?	□Yes ⊠No	□ Undetermined	d				
Priority:			This building, wh	nich is a converted			
(see manual for definitions)	□High □M	edium ⊠Low Ex	niain:	to be heavily altered			
Other Information				<u>-</u>			
Is prior documentation availal	ole Dyss Mr	lo 🗆 I Inknoves	Type: DUADO				
for this resource?	□Yes ⊠N	lo □Unknown	<b>Type:</b> □HABS	□Survey □Other			
Documentation details 35T							

## **Questions?**

Contact Survey Coordinator History Programs Division, Texas Historical Commission 512/463-5853 history@thc.state.tx.us version 3/2013



	TEXAS HISTORICAL (	COMMISSION		
PROJECT # County Address	TARRANT 2245 N Main Street	Local ID	01922637 FORT WORTH	
SECTION 1				
Basic Inver				
Current Nan	me 35T			
Historic Nan	me 35T			
Address State  Geographic	Miguel & Herlinda Martinez Sta 3801 E. Highway 199 Cit Texas Zip c Location: Latitude: 32.786025		-97.349373	
	ription (Lot/Block) Lot 11 & 23/Block 165			
Addition/Sul			Year 35T	
	,	istrict		
	signations:			
	ct (Is property contributing? □Yes □No)			
		_ocal □Other35T		
Architect: 3		lder: 35T		
Construction	on Date: 1910 □ Actual □ Estimated	Source: Tarrant County	y Tax Records	
Function				
Current Us	<b>5</b>	efense 🗆	Domestic	□Educational
□Governme	ent $\square$ Healthcare $\square$ Industry/Processing $\square$ R	ecreation/Culture	Religious	□Social
□Vacant	☐ Other: 35T			
<b>Historic Us</b>	se: □ Agriculture ☑ Commerce/trade □ D	efense 🗆	Domestic	□Educational
□Governme	ent □Healthcare □Industry/Processing □R	ecreation/Culture	Religious	□Social
□Vacant	☐ Other: 35T		J	
Image Infor	rmation			
Recorded b		Date Recorded: AUG	SUST 2015	
Photo Data:		Primary Image ID: 35	<u></u> 5T	

#### TEXAS HISTORICAL COMMISSION HISTORIC RESOURCES SURVEY FORM PROJECT# 35T Local ID 01922637 County TARRANT City FORT WORTH Address 2245 N Main Street **SECTION 2 Architectural Description** General Architectural Description: 1-story 5-bay brick commercial block. Brick-framed friezes in each bay. Stockyards entry column located in front of building. Replacement metal-frame doors and windows. Individual fabric awnings in each bay. Roll-up steel security shutter on 2249 N. Main St. Transoms covered with plywood. □ Relocated, specify date, former location 35T and information of interest: Stylistic Influence(s) □Log traditional □ Shingle ☐Gothic Revival ☐ Pueblo Revival □ International ☐Greek Revival ☐ Romanesque Revival ☐Tudor Revival ☐ Spanish Colonial ☐ Post-war Modern □Italianate ☐ Folk Victorian □ Neo-Classical □Prairie □Ranch ☐ Second Empire □ Colonial Revival ☐Beaux Arts □ Craftsman □ Commercial Style □Eastlake ☐ Renaissance Revival ☐Mission ☐ Art Deco ⊠No Style □Queen Anne ☐ Exotic Revival □Monterey □Moderne □Other **Structural Details Roof Form** □Gable □Hipped □Gambrel □ Pyramidal □Shed □Mansard Other: 35T **Roof Materials** ☐Wood shingles □Tile □Composition Shingles □Other: 35T □Metal **Wall Materials** □ Concrete ⊠Brick □Stone ☐Terra Cotta □Stucco ☐Wood shingles □Log □Glass ☐Metal: □Wood Siding ☐ Siding: Other 35T □Asbestos □Vinyl □Other: 35T **Windows** ⊠Fixed ⊠Wood Sash ⊠Metal Sash □ Casement □ Double Hung □ Sliding □ Decorative Screenwork Other: 35T **Doors (Primary Entrance)** ⊠Single door □ Double door ☐With transom □With sidelights □Other: 35T Plan □L-plan □T-plan ☐ Modified L-plan □2-room □ Open ☐ Center Passage □Bungalow □ Shotgun ☐Four Square □Irregular ⊠Rectangular □Other35T # of Stories: 1 Basement: □None □Partial □Full Chimneys Specify # 0 □ Exterior □ Interior □Brick □Stone □Stucco ☐ Corbelled Caps □Other: 35T **PORCHES/CANOPIES** Form: ☐Shed Roof ☐Flat Roof ☐ Hipped Roof ☐Gable Roof □Inset ⊠Other: Fabric awnings ☐Wood posts (plain) ☐Wood posts (turned) Support: ☐ Masonry pier ☐ Fabricated metal ☐Classical columns ☐Box columns ☐ Tapered box supports ☐ Suspension cables □Other: 35T ☐Suspension rods □ Spindlework □ Jigsawn trim

### ⊠Metal Ancillary Buildings (specify # and type)

Shed 35T Other: 35T Garage 35T Barn 35T

⊠Fabric

### Landscape/Site Features

Materials:

 Sidewalks □Well/cistern ⊠Other: See below □ Terracing □Drives □Gardens

☐Other35T

□Stone  $\square$ Wood □Brick □Other materials: 35T □ Concrete

Landscape Notes: Stockyards entry column located in front of building.

 $\square$ Wood

### **TEXAS HISTORICAL COMMISSION** HISTORIC RESOURCES SURVEY FORM Local ID PROJECT# 01922637 TARRANT FORT WORTH County 2245 N Main Street Address **SECTION 3 Historical Information Associated Historical Context:** □Agriculture □Arts **⊠**Commerce ☐ Immigration/Settlement □ Communication □ Education □ Exploration □Health □Law/Government □Military □ Natural Resources ☐ Planning/Development ☐ Religion/Spirituality ☐ Social/Cultural □Transportation □Other: 35T ☐ Science/Technology Applicable National Register (NR) Criteria: $\boxtimes \mathsf{A}$ Associated with events that have made a significant contribution to the broad pattern of our history $\Box B$ Associated with the lives of persons significant in our past Embodies the distinctive characteristics of a type, period or method of construction or represents the work of a $\boxtimes C$ master, or possesses high artistic value, or represents a significant and distinguishable entity whose components lack individual distinctions Has yielded, or is likely to yield, information important in prehistory of history $\Box D$ Areas of Significance: Architecture, Commerce Period(s) of Significance: 1910-1962 Level of Significance: □State □Local Integrity: ⊠Location ⊠Design ☐ Materials **⊠Workmanship** Setting **⊠** Association Integrity notes: Alterations have not been so severe as to eliminate architectural integrity. Individually Eligible? □Yes $\boxtimes No$ □Undetermined Within Potential NR District? ⊠Yes □No □Undetermined Is Property Contributing? ⊠Yes $\square$ No □Undetermined This commercial block is a good example of the buildings erected near Stockyards **Priority:** ⊠High □Medium □Low Explain: to provide goods and services to those (see manual for definitions) residing or working in burgeoning area. Other Information Is prior documentation available □Yes $\boxtimes N_0$ □Unknown Type: □HABS □Survey □Other for this resource?

### **Ouestions?**

Contact Survey Coordinator History Programs Division, Texas Historical Commission 512/463-5853

35T

history@thc.state.tx.us

Documentation details

version 3/2013



		TEXAS HISTORI	ICAL COMMI	SSION		
		HISTORIC RESOUL				
PROJECT#	35T	HISTORIC RESOUR	al ID 01922823			
County	TARRANT				City FORT WOR	
Address	2300 N. Main Street				Only TON WON	
•						
SECTION 1						
Basic Inver	·					
Current Nan		Pawn				
Historic Nan						
Owner Infor						
	First Cash LTD		Status	35T		
	690 E. Lamar Blvd #4	00	City	Arlington		
	Texas		Zip	76011		
Geographic				_ Longitude:	-97.34899	91
•		ot 4B, 4C, 5B, 5C, 6B, 6C/E	Block 166			
Addition/Sub					Year	35T
		tructure □Object □Site	□District			
<b>Current Des</b>	signations:					
☐NR Distric	ct (Is property contrib	outing? □Yes □No)				
$\square$ NHL $\square$	NR □RTHL □(	OTHM □HTC □SAL	□Local	□Other35	Γ	
Architect: 3	35T		Builder:	35T		
Construction		⊠Actual □Estima		nt County Ta	x Records	
Function			100 10110			
Current Use	e:   Agriculture	⊠Commerce/trade	□Defense	e	□Domestic	□Educational
□Governme	-	☐ Industry/Processing		tion/Culture	□Religious	□ Social
□Vacant	□Other: 35T			iioi ii O aitai O	⊡1 toligiodo	
Historic Us		⊠ Commerce/trade	□Defense	•	□Domestic	□Educational
	9					
□Governme		☐Industry/Processing	□Recreat	tion/Culture	□Religious	□Social
□Vacant	□Other: 35T					
Image Infor						
Recorded by					AUGUST 2015	
Photo Data:	ID# 35T	To: 35T	Prin	nary Image IE	D: 35 I	
				\		
					J	
		PAWN				
		- PAWN JEWELRY	LOANS			
			PLEST CASH PMVN		B. G	
				-		
					A The	
					The state of the s	

#### TEXAS HISTORICAL COMMISSION HISTORIC RESOURCES SURVEY FORM PROJECT# 35T Local ID 01922823 County TARRANT City FORT WORTH Address 2300 N. Main Street **SECTION 2 Architectural Description** General Architectural Description: 1-story, 4-bay store. Bottom half of elevations are clad in vertical wood boards, top half has stucco clad "half-timbering." Windows and doors have steel roll-up security shutters. Historic Stockyard's entry column located in front of property. ☐ Additions, modifications, specify dates: 35T □ Relocated, specify date, former location 35T and information of interest: Stylistic Influence(s) □Log traditional □ Shinale ☐Gothic Revival ☐ Pueblo Revival □International ☐Greek Revival ☐Romanesque Revival ☐Tudor Revival ☐ Spanish Colonial □ Post-war Modern □Italianate ☐ Folk Victorian □ Neo-Classical □Prairie □Ranch ☐ Second Empire □ Colonial Revival ☐Beaux Arts □ Craftsman □ Commercial Style □Eastlake ☐ Renaissance Revival ☐Mission ☐ Art Deco □ Queen Anne ☐ Exotic Revival □Monterey □Moderne Other **Structural Details Roof Form** □Gable □Hipped □Gambrel □Shed □ Pyramidal □Mansard Other: 35T **Roof Materials** ☐Wood shingles □Tile □ Composition Shingles □Metal □Other: 35T **Wall Materials** □Brick □Terra Cotta □ Concrete ⊠Stucco □Stone ☐Wood shingles □Log ☐Metal: ⊠Wood Siding ☐ Siding: Other 35T □Glass □Asbestos □Vinyl □Other: 35T Windows ⊠Fixed □ Double Hung ☐Wood Sash □ Casement □Sliding ☐ Decorative Screenwork Other: 35T **Doors (Primary Entrance)** ☐Single door ⊠ Double door □With transom ☐With sidelights □Other: 35T Plan ☐ Center Passage □L-plan □T-plan ☐ Modified L-plan $\square$ 2-room □ Open □Bungalow □ Shotgun □Irregular ☐ Four Square ⊠Rectangular □Other35T # of Stories: Basement: □None □Partial □Full Chimneys Specify # 0 □ Interior □ Exterior □Brick □Stone ☐ Corbelled Caps □Other: 35T □Stucco PORCHES/CANOPIES ☐Flat Roof Form: ☐ Shed Roof ☐ Hipped Roof ☐ Gable Roof **⊠Other:** NONE □Inset Support: □Wood posts (turned) ☐ Fabricated metal □Wood posts (plain) ☐ Masonry pier ☐Box columns ☐ Classical columns ☐ Tapered box supports ☐ Suspension cables ☐Suspension rods ☐ Spindlework □Jigsawn trim □Other: 35T Materials: □Metal $\square$ Wood □Fabric □Other35T Ancillary Buildings (specify # and type) Garage 35T Barn 35T Shed 35T Other: 35T

Landscape/Site Features

□Terracing

 $\square$ Wood

□Drives

Landscape Notes: Stockvards entry column located in front of building.

□ Concrete

□Well/cistern

□Brick

□Gardens

□ Other materials: 35T

⊠Other: See below

⊠Sidewalks

□ Stone

### **TEXAS HISTORICAL COMMISSION** HISTORIC RESOURCES SURVEY FORM Local ID PROJECT# 01922823 TARRANT FORT WORTH County City 2300 N. Main Street Address **SECTION 3 Historical Information Associated Historical Context:** □Agriculture □Arts **⊠** Commerce ☐ Immigration/Settlement □ Communication □ Education □ Exploration □Health □ Natural Resources □Law/Government □Military ☐ Planning/Development ☐ Religion/Spirituality ☐ Social/Cultural □Transportation □Other: 35T ☐ Science/Technology Applicable National Register (NR) Criteria: $\boxtimes \mathsf{A}$ Associated with events that have made a significant contribution to the broad pattern of our history $\Box B$ Associated with the lives of persons significant in our past Embodies the distinctive characteristics of a type, period or method of construction or represents the work of a $\boxtimes C$ master, or possesses high artistic value, or represents a significant and distinguishable entity whose components lack individual distinctions Has yielded, or is likely to yield, information important in prehistory of history $\Box D$ Areas of Significance: Architecture, Commerce Period(s) of Significance: N/A Level of Significance: □ National □State □Local Integrity: ⊠Location ⊠Design **⊠**Materials ⊠Workmanship Setting **⊠** Association Non-historic building appears to maintain integrity. Integrity notes: Individually Eligible? □Yes $\boxtimes No$ □Undetermined Within Potential NR District? ⊠Yes □No □Undetermined Is Property Contributing? □Yes $\boxtimes No$ □Undetermined **Priority:** Non-historic building will not be NRHP-□High □Medium ⊠Low Explain: (see manual for definitions) eligible until 2037 Other Information Is prior documentation available □Yes $\boxtimes No$ □Unknown Type: □HABS □Survey □Other for this resource? Documentation details 35T

### **Questions?**


Contact Survey Coordinator History Programs Division, Texas Historical Commission 512/463-5853

history@thc.state.tx.us

version 3/2013



		TEXAS HISTOR	ICAL COMM	ISSION		
		HISTORIC RESOU	DCES SIID	VEV FORM		
PROJECT#	35T	HISTORIC RESOU.	KCES SUK	Loca	al ID 0082543	22
County	TARRANT				City FORT WOR	
Address	2315 N. Main Street					
SECTION 1						
Basic Inven						
Current Nam	U U	Bank				
Historic Nam						
Owner Inform			<b>.</b>			
	OGC Main Street LP		Status	35T		
	800 S. Texas Avenue	#401	City	Bryan		
	exas	22 72222	Zip	77802	07.0400	70
Geographic				Longitude:	: <u>-97.3492</u>	78
•	· · · /	ot R2, Block 1				
Addition/Sub					Year	35T
	<b>pe:</b> ⊠Building □Str	ucture □Object □Site	□ District	t		
Current Des	_					
	t (Is property contribu	•				
□NHL □	NR □RTHL □O	THM □HTC □SAL	□Local	□Other35	Т	
Architect: 3	5T		Builder:	35T		
Constructio	n Date: 1969	⊠Actual □Estima	ted Sour	ce: Tarrant Co	ounty Tax Reco	ords
Function						
<b>Current Use</b>	e: □Agriculture	⊠Commerce/trade	□Defens	е	□ Domestic	□ Educational
□Governme	ent	□Industry/Processing	□Recrea	tion/Culture	Religious	□Social
□Vacant	□Other: 35T					
Historic Use	e: □Agriculture	⊠Commerce/trade	□Defens	е	□Domestic	□Educational
□Governme	ent □Healthcare	☐ Industry/Processing	□Recrea	tion/Culture	□Religious	□Social
□Vacant	□Other: 35T	. 0			Č	



#### **TEXAS HISTORICAL COMMISSION** HISTORIC RESOURCES SURVEY FORM PROJECT# Local ID 00825433 35T TARRANT County City FORT WORTH 2315 N. Main Street Address **SECTION 2 Architectural Description** General Architectural Description: Multi-story 1-bay brick minimalist-style building with shed roof. ☐ Additions, modifications, specify dates: 35T □ Relocated, specify date, former location 35T and information of interest: Stylistic Influence(s) ☐Log traditional ☐Gothic Revival ☐ Pueblo Revival □ Shingle □International ☐Greek Revival ☐Romanesque Revival □Tudor Revival ☐ Spanish Colonial ☐ Post-war Modern ☐ Folk Victorian □Prairie □Ranch □Italianate □ Neo-Classical ☐ Second Empire □Colonial Revival □ Craftsman □ Commercial Style □ Beaux Arts □Eastlake ☐ Renaissance Revival ☐Mission ☐ Art Deco ☐ No Style □Queen Anne ☐ Exotic Revival □Monterey □Moderne ⊠Other **Structural Details Roof Form** □Gable □Hipped □Gambrel ⊠Shed ☐ Flat w/ parapet □Mansard □ Pyramidal Other: Shed **Roof Materials** □Wood shingles □Tile □Composition Shingles □Metal □Other: 35T **Wall Materials** ⊠Brick □ Stucco □Stone ☐Wood shingles □Log ☐Terra Cotta □ Concrete ☐ Siding: Other 35T ☐Metal: □Wood Siding □Glass □Asbestos □Vinyl □Other: 35T **Windows** $\boxtimes$ Fixed □ Double Hung ☐Wood Sash ⊠Metal Sash □ Casement □ Sliding ☐ Decorative Screenwork Other: 35T **Doors (Primary Entrance)** ☐Single door □ Double door □With transom □With sidelights □Other: 35T Plan □L-plan □T-plan ☐ Modified L-plan $\square$ 2-room □ Open ☐ Center Passage □Bungalow □Shotgun □Irregular ☐Four Square ⊠Rectangular □Other35T __ Partial # of Stories: □Full 4 Basement: □None Chimneys Specify # 0 □Interior □ Exterior □Brick □Stone □Stucco ☐ Corbelled Caps □Other: 35T **PORCHES/CANOPIES** ☐Shed Roof ☐Flat Roof ☐ Hipped Roof ☐Gable Roof ☐Other: NONE Form: □Inset □Wood posts (plain) □Wood posts (turned) Support: ☐ Masonry pier ☐ Fabricated metal ☐Box columns ☐ Classical columns ☐ Tapered box supports ☐ Suspension cables □Spindlework □ Jigsawn trim ⊠Other: N/A ☐ Suspension rods ⊠Other N/A □Metal □Wood □Fabric Materials: **Ancillary Buildings (specify # and type)** Garage 35T Barn 35T Shed 35T Other: 35T Landscape/Site Features **⊠**Sidewalks □Well/cistern □Gardens □Other: 35T □ Terracing □Drives □Stone $\square$ Wood □Other materials: 35T □ Concrete □Brick

Landscape Notes: 35T

TEXAS HISTORICAL COMMISSION					
	HISTORI	C RESOURCES SURV	EY FORM		
PROJECT# 35T			Local ID 008254		
County TARRANT			City FORT W	ORTH	
Address 2315 N. Main Street					
SECTION 3					
Historical Information					
Associated Historical Conte	xt:   Agriculture	⊠Architecture	□Arts	⊠Commerce	
	☐ Education	□Exploration	☐Health	☐ Immigration/Settlement	
	∃Military	□ Natural Resources	☐ Planning/Development	□ Religion/Spirituality	
	∃Social/Cultural	□Transportation	☐ Other: 35T		
Applicable National Register		— тентер еттенте			
		ignificant contribution t	o the broad pattern of our	history	
□B Associated with the live		•	,	,	
		•	od of construction or repre	sents the work of a	
			nt and distinguishable enti		
lack individual distinction		,	Ŭ		
☐D Has yielded, or is likely	to yield, information	important in prehistor	y of history		
Areas of Significance:	Architecture, Comme	erce			
35T					
Period(s) of Significance:	N/A				
Level of Significance:	□National	□State	□Local		
Integrity:	⊠Location	⊠Design	⊠Materials	⊠Workmanship	
⊠Setting	⊠Feeling	⊠Association		-	
Integrity notes:	Non-historic build	ding appears to have h	nigh level of architectural in	ntegrity	
Individually Eligible?	□Yes ⊠No			<u> </u>	
Within Potential NR District?	Yes ⊠No	o □Undetermine	d		
Is Property Contributing?	□Yes □No				
Priority:				( NEUE: 0040	
(see manual for definitions)	□High □M	edium ⊠Low Ex	plain: Building will be e	ligible for NRHP in 2019	
Other Information					
Is prior documentation avail	able □Yes ⊠N	lo □Unknown	Type: □HABS	□Survey □Other	
for this resource?	⊔ res ⊠r	NO UNKNOWN	Type: □HABS	□Survey □Other	
Documentation details 35T	•				

## **Questions?**

Contact Survey Coordinator History Programs Division, Texas Historical Commission 512/463-5853 history@thc.state.tx.us version 3/2013 TEXAS HISTORICAL COMMISSION real places telling real stories

www.thc.state.tx.us

### TEXAS HISTORICAL COMMISSION HISTORIC RESOURCES SURVEY FORM PROJECT# Local ID 01078372 TARRANT FORT WORTH County City Address 2322 N. Main Street **SECTION 1 Basic Inventory Current Name** Adobe Picture Framing Historic Name Owner Information: Robert T Maberry 35T Name Status 1600 Texas St. #21101 Fort Worth Address City State Texas Zip 76102 Geographic Location: Latitude: 32.786758 Longitude: -97.349035 Lot 31/Block 217 Legal Description (Lot/Block) Addition/Subdivision Googins Subdivision 35T Year Property Type: ⊠Building □Structure □Object □ District **Current Designations:** $\square$ NR District (Is property contributing? $\square$ Yes $\square$ No) $\square$ NHL $\square$ NR $\square$ RTHL $\Box$ HTC $\square$ SAL □Local □Other35T Architect: 35T Builder: 35T Source: Tarrant County Tax Records Construction Date: 1966 □Actual ⊠Estimated **Function**

□Defense

□Defense

☐ Recreation/Culture

☐ Recreation/Culture

□Domestic

□ Religious

Domestic

□Religious

□ Educational

□ Educational

□ Social

□ Social

**Current Use:** 

□Vacant

□Vacant

□Government

**Historic Use:** 

Recorded by: Photo Data:

□Government

**Image Information** 

□Agriculture

□Healthcare

□Other: 35T

□Agriculture

□Healthcare

□Other: 35T


ID# 35T

⊠Commerce/trade

⊠Commerce/trade

☐ Industry/Processing

☐ Industry/Processing



#### TEXAS HISTORICAL COMMISSION HISTORIC RESOURCES SURVEY FORM PROJECT# 35T Local ID 01078372 County TARRANT City FORT WORTH Address 2322 N. Main Street **SECTION 2 Architectural Description** General Architectural Description: 1-story 2-bay brick building with asymmetrical facade. Flat roof has metal coping, wide eaves on south elevation. Stoop entry has terra-cotta square-tile flooring. Excellent example of small. International style office building. ☐ Additions, modifications, specify dates: 35T ☐ Relocated, specify date, former location 35T and information of interest: Stylistic Influence(s) □Log traditional ☐Gothic Revival □Shingle ☐ Pueblo Revival ⊠International ☐Greek Revival ☐Romanesque Revival □Tudor Revival ☐ Spanish Colonial ☐ Post-war Modern □Italianate ☐ Folk Victorian □ Neo-Classical □Prairie □Ranch ☐ Second Empire □ Colonial Revival ☐Beaux Arts □ Craftsman ☐ Commercial Style □Eastlake ☐ Renaissance Revival ☐Mission ☐ Art Deco ☐ No Style □Monterey □Moderne □Other ☐Queen Anne ☐ Exotic Revival **Structural Details Roof Form** □Gable □Hipped □Gambrel □Shed ⊠Flat w/ parapet □Pyramidal □Mansard Other: 35T **Roof Materials** ☐Wood shingles □Tile ☐ Composition Shingles ☐Other: 35T □Metal **Wall Materials** ⊠Brick □Stucco □Stone ☐Wood shingles □Log □Terra Cotta □ Concrete ☐Metal: ☐ Siding: Other 35T □Glass □Asbestos □Vinyl ☐Other: 35T Windows ⊠Fixed □ Double Hung ☐Wood Sash □ Casement □ Sliding ☐ Decorative Screenwork Other: 35T **Doors (Primary Entrance)** ⊠Single door ☐ Double door □With sidelights □Other: 35T ☐With transom Plan □L-plan □T-plan ☐ Modified L-plan □2-room □ Open ☐ Center Passage □Bungalow ☐ Shotgun □Irregular ☐ Four Square ⊠Rectangular □Other35T # of Stories: Basement: □None □ Partial □Full Chimneys Specify # 0 □ Exterior □ Interior □Brick ☐ Corbelled Caps □Other: 35T □Stone □Stucco **PORCHES/CANOPIES** Form: ☐Shed Roof ☐ Hipped Roof ☐Gable Roof □Inset Support: □Wood posts (plain) □Wood posts (turned) ☐ Masonry pier ☐Box columns ☐Classical columns ☐ Tapered box supports ☐ Suspension cables ☐ Suspension rods □ Spindlework □ Jigsawn trim □Other: 35T Materials: ⊠Metal □Wood □Fabric □Other35T Ancillary Buildings (specify # and type) Garage 35T Barn 35T Other: 35T Shed 35T Landscape/Site Features

⊠ Sidewalks

Landscape Notes: 35T

□Stone

□Terracing

 $\square$ Wood

□Drives

☐ Concrete

□Well/cistern

□Brick

□Gardens

☐Other materials: 35T

□Other: 35T

### **TEXAS HISTORICAL COMMISSION** HISTORIC RESOURCES SURVEY FORM Local ID PROJECT# 01078372 TARRANT County FORT WORTH City 2322 N. Main Street Address **SECTION 3 Historical Information Associated Historical Context:** □Agriculture □Arts **⊠**Commerce ☐ Immigration/Settlement □ Communication □ Education □ Exploration □Health □Law/Government □Military □ Natural Resources ☐ Planning/Development ☐ Religion/Spirituality ☐ Social/Cultural □Transportation □Other: 35T ☐ Science/Technology Applicable National Register (NR) Criteria: $\Box A$ Associated with events that have made a significant contribution to the broad pattern of our history $\Box B$ Associated with the lives of persons significant in our past Embodies the distinctive characteristics of a type, period or method of construction or represents the work of a $\boxtimes C$ master, or possesses high artistic value, or represents a significant and distinguishable entity whose components lack individual distinctions Has yielded, or is likely to yield, information important in prehistory of history $\Box D$ Areas of Significance: Architecture, Commerce Period(s) of Significance: 1966 Level of Significance: □ National □State ⊠Local Integrity: ⊠Location ⊠Design **⊠Workmanship** Setting ⊠Feeling **⊠** Association Integrity notes: 35T Individually Eligible? ⊠Yes $\boxtimes No$ □Undetermined Within Potential NR District? ⊠Yes □No □Undetermined Is Property Contributing? □Yes $\boxtimes No$ □Undetermined This building is probably NRHP-eligible, but its construction date does not fall **Priority:** ⊠High □Medium □Low Explain: within the Stockyards' Period of (see manual for definitions) Significance. Other Information Is prior documentation available □Yes $\boxtimes N_0$ □Unknown Type: □HABS □Survey Other for this resource?

### **Ouestions?**

Documentation details

Contact Survey Coordinator History Programs Division, Texas Historical Commission 512/463-5853 history@thc.state.tx.us version 3/2013

35T



		TEVACILICADI		CCION		
		TEXAS HISTORI				
		HISTORIC RESOUL	RCES SUR			
PROJECT #	35T			Loca	<u> </u>	· 1
County Address	TARRANT 2326 N. Main Street				City FORT WORT	H
_	2020 H. Maiir Otroot					
SECTION 1						
Basic Inven	tory					
Current Nam		ern Art Gallery				
Historic Nam	ne 35T					
Owner Inforr						
	Robert T Maberry		Status			
	600 Texas St. #21101		City	Fort Worth		
	exas		Zip	76102		
Geographic				_ Longitude:	-97.349006	6
0		ot 29 & 30/Block 217				
Addition/Sub					Year	35T
	pe: ⊠Building □Str	ucture □Object □Site	□District			
Current Des	_	· · - · · · · · · · · · · · · · ·				
	t (Is property contribu	•				
		THM □HTC □SAL	□Local	☐Other35	Γ	
Architect: 3			Builder:			
Constructio	n Date: 1930	⊠Actual □Estima	ted Tarra	nt County Tax	k Records	
Function						
Current Use	5	⊠Commerce/trade	□Defense		□Domestic	□ Educational
□Governme	ent	□Industry/Processing	□Recrea	tion/Culture	□Religious	□Social
□Vacant	☐Other: 35T					
Historic Use	e: □Agriculture	⊠Commerce/trade	□Defense	Э	□Domestic	□ Educational
□Governme	ent	☐ Industry/Processing	□Recrea	tion/Culture	□Religious	□Social
□Vacant	□Other: 35T	•			-	
Image Infor	mation					
Recorded by	r: KIP WRIGHT		Date	e Recorded: A	AUGUST 2015	
Photo Data:	ID# 35T	To: 35T	Prin	nary Image ID	): 35T	
	e.				2	
			ADOBE V	VESTERN	ado	
		ACCOUNT TO A STATE OF THE PARTY	ART G	ALLERY		



### TEXAS HISTORICAL COMMISSION HISTORIC RESOURCES SURVEY FORM PROJECT# 35T Local ID 01078364 County TARRANT City FORT WORTH Address 2326 N. Main Street **SECTION 2 Architectural Description** General Architectural Description: 1-story 3-bay concrete-block building with flat, parapet roof, and corrugated shed awning over windows and door ☐ Additions, modifications, specify dates: 35T □ Relocated, specify date, former location 35T and information of interest: Stylistic Influence(s) □Log traditional □ Shinale ☐Gothic Revival ☐ Pueblo Revival □International ☐Greek Revival ☐Romanesque Revival ☐Tudor Revival ☐ Spanish Colonial □ Post-war Modern □Italianate ☐ Folk Victorian □ Neo-Classical □Prairie □Ranch ☐ Second Empire □ Colonial Revival ☐Beaux Arts □ Craftsman □ Commercial Style □Eastlake ☐ Renaissance Revival ☐Mission ☐ Art Deco □Other □ Queen Anne ☐ Exotic Revival □Monterey □Moderne **Structural Details Roof Form** □Gable □Hipped □Gambrel □Shed □ Pyramidal □Mansard Other: 35T **Roof Materials** ☐Wood shingles □Tile □ Composition Shingles □Metal □Other: 35T **Wall Materials** □Brick ☐Wood shingles □Terra Cotta □Stucco □Stone Log ☐Metal: □Wood Siding ☐ Siding: Other 35T □Glass □Asbestos □Vinyl □Other: 35T Windows ⊠Fixed □ Double Hung □Wood Sash □ Casement □Sliding ☐ Decorative Screenwork Other: 35T **Doors (Primary Entrance)** □ Double door ⊠Single door □With sidelights □Other: 35T Plan ☐ Center Passage □L-plan □T-plan ☐ Modified L-plan $\square$ 2-room □ Open □Bungalow □ Shotgun ☐ Four Square □Irregular ⊠Rectangular □Other35T # of Stories: Basement: □None □Partial □Full Chimneys Specify # 0 □ Interior □ Exterior □Other: 35T □Brick ☐ Corbelled Caps □Stone □Stucco PORCHES/CANOPIES ☐Flat Roof Form: ☐Shed Roof ☐ Hipped Roof ☐Gable Roof ⊠Other: Corrugated metal awning □Inset

### Support: □Wood posts (turned) ☐Masonry pier ☐ Fabricated metal □Wood posts (plain) ☐Box columns ☐ Classical columns ☐ Tapered box supports ☐ Suspension cables ☐Suspension rods ☐ Spindlework □Jigsawn trim □Other: 35T Materials: ⊠Metal $\square$ Wood □Fabric □Other35T Ancillary Buildings (specify # and type) Garage 35T Barn 35T Shed 35T Other: 35T Landscape/Site Features Sidewalks □Terracing □Drives □Well/cistern □Gardens □Other: 35T □Stone $\square$ Wood □ Concrete □Brick □ Other materials: 35T Landscape Notes: 35T

TEXAS HISTORICAL COMMISSION							
		HIST	ORIC	RESOURCES S	SURVEY FO	RM	
PROJE	CT# 35T					Local ID 010783	64
County	TARRANT					City FORT W	
Address	2326 N. Main Street					, <u> </u>	
SECTI							
	ical Information						
	iated Historical Contex	_		⊠Architecture	□Arts		⊠Commerce
		Education		□Exploration	□Hea		☐ Immigration/Settlement
		Military		□ Natural Resou		nning/Development	☐ Religion/Spirituality
	<u> </u>	Social/Cultural		□Transportation	□Oth	er: 35T	
	able National Register	` '					
$\boxtimes A$	Associated with events		_		ition to the bi	road pattern of our	history
□B	Associated with the live	•	-	•			
	Embodies the distinctive						
$\boxtimes C$	master, or possesses hi		ie, or re	epresents a sig	nificant and c	listinguishable enti	ty whose components
	lack individual distinction						
□D	Has yielded, or is likely				nistory of his	tory	
Areas 35T	of Significance: A	rchitecture, Co	ommero	ce			
	d(s) of Significance:	1930-1962					
	of Significance:	⊠National		□State		ocal	
Integr		⊠Location		⊠Design		Materials	⊠Workmanship
⊠Sett	-	⊠Feeling		⊠Association			
	ity notes:		intains	historic integrit	V		
	dually Eligible?	□Yes	⊠No	□Undeter	•		
Within	Potential NR District?	⊠Yes	□No	□Undeter	mined		
Is Pro	perty Contributing?	⊠Yes	$\square No$	□Undeter	mined		
							commercial building
Priority:			□Med	dium □Low	Explain:		ckyards to provide goods
(see manual for definitions) ⊠High				alam — Low	Ехріані.		nose residing or working
Othor	Information					in burgeoning are	ta.
Other Information  Is prior documentation available  The state of the							
•	for this resource?						

## **Questions?**

Documentation details

Contact Survey Coordinator History Programs Division, Texas Historical Commission 512/463-5853 history@thc.state.tx.us version 3/2013

35T



		TEXAS HISTOR	ICAL COMMISSION		
			RCES SURVEY FORM		
PROJECT#	257	HISTORIC RESOUR			
County	TARRANT		LOC	cal ID <u>01078348</u> City FORT WORTH	4
Address	2340 N. Main Street	<del></del>		Oity TOKT WORTH	•
_					
SECTION 1					
Basic Inven					
Current Nam		Moose			
Historic Nam					
Owner Inforr			24.4		
	ack Walters		Status		
	356 N Main Street		City Fort Worth		
	exas	- 20 707004	Zip 76164	07.040000	
Geographic			Longitude	e: <u>-97.349028</u>	
-		_ot 23/Block 217		Veer (	OFT.
Addition/Sub		Subdivision		Year 3	35T
	<b>pe:</b> ⊠Building □S	tructure □Object □Site	□ District		
Current Des	_	(; 0 51)( 5N)			
	t (Is property contrib				
		OTHM	□Local □Other35	5T	
Architect: 3			Builder: 35T		
Constructio	<b>n Date:</b> 1930	⊠Actual □Estima	ted Tarrant County Ta	ax Records	
Function					
Current Use	: □Agriculture	⊠Commerce/trade	□Defense	□ Domestic	□ Educational
□Governme	nt	☐ Industry/Processing	☐Recreation/Culture	□Religious	□Social
□Vacant	□Other: 35T	-		-	
Historic Use		⊠Commerce/trade	□Defense	□Domestic	□Educational
□Governme	•	☐ Industry/Processing	□Recreation/Culture	□Religious	□Social
				Litteligious	_ Ooolai
	□Other: 35T				
□Vacant	Other: 35T				
□Vacant Image Infor	mation		Data Pacardad:	ALIGUST 2015	
□Vacant Image Infor Recorded by	mation : KIP WRIGHT	To: 25T	Date Recorded:		
□Vacant Image Infor	mation	To: 35T	Date Recorded: Primary Image I		
□Vacant Image Infor Recorded by	mation : KIP WRIGHT	To: 35T			
□Vacant Image Infor Recorded by	mation : KIP WRIGHT	To: 35T			
□Vacant Image Infor Recorded by	mation : KIP WRIGHT	To: 35T			
□Vacant Image Infor Recorded by	mation : KIP WRIGHT	To: 35T			
□Vacant Image Infor Recorded by	mation : KIP WRIGHT	To: 35T			
□Vacant Image Infor Recorded by	mation : KIP WRIGHT	To: 35T			
□Vacant Image Infor Recorded by	mation : KIP WRIGHT				
□Vacant Image Infor Recorded by	mation : KIP WRIGHT	To: 35T			
□Vacant Image Infor Recorded by	mation : KIP WRIGHT				
□Vacant Image Infor Recorded by	mation : KIP WRIGHT				

#### TEXAS HISTORICAL COMMISSION HISTORIC RESOURCES SURVEY FORM PROJECT# 35T Local ID 01078348 County TARRANT City FORT WORTH Address 2340 N. Main Street **SECTION 2 Architectural Description** General Architectural Description: 1-story 3-bay brick commercial building with flat, parapeted roof and corbelled brick frieze. Faux Frontier full-façade corrugated-metal shed-roof porch. Front of building, ☐ Additions, modifications, specify dates: at street level, has Permastone covering □ Relocated, specify date, former location 35T and information of interest: Stylistic Influence(s) □Log traditional □ Shingle ☐Gothic Revival ☐ Pueblo Revival □ International ☐Greek Revival ☐ Romanesque Revival □Tudor Revival ☐ Spanish Colonial ☐ Post-war Modern □Italianate ☐ Folk Victorian □ Neo-Classical □Prairie □Ranch ☐ Second Empire □ Colonial Revival ☐Beaux Arts □ Craftsman □ Commercial Style □Eastlake ☐ Renaissance Revival ☐Mission ☐ Art Deco ⊠No Style □Queen Anne ☐ Exotic Revival □Monterey □Moderne □Other **Structural Details Roof Form** □Hipped □ Pyramidal □Gable □Gambrel □Shed □Mansard Other: 35T **Roof Materials** ☐Wood shingles □Tile □Composition Shingles □Metal □Other: 35T **Wall Materials** ⊠Brick □Stone ☐Terra Cotta □ Concrete □Stucco ☐Wood shingles □Log □Glass ☐Metal: □Wood Siding □Asbestos □Vinyl □Other: 35T **Windows** ⊠Fixed ☐Wood Sash ⊠Metal Sash □ Casement □ Double Hung □ Decorative Screenwork □ Sliding Other: 35T **Doors (Primary Entrance)** ⊠Single door ☐ Double door ☐With transom □With sidelights □Other: 35T Plan □Bungalow □L-plan □T-plan ☐ Modified L-plan □2-room □ Open ☐ Center Passage □ Shotgun ☐Four Square □Irregular ⊠Rectangular □Other35T # of Stories: 1 Basement: □None □Partial □Full Chimneys Specify # 0 □ Exterior □ Interior □Brick □Stone □Stucco ☐ Corbelled Caps □Other: 35T **PORCHES/CANOPIES** Form: ⊠Shed Roof ☐Flat Roof ☐ Hipped Roof ☐Gable Roof □Inset □Other: 35T ☐Wood posts (turned) Support: □Wood posts (plain) ☐ Masonry pier ☐ Fabricated metal ☐Box columns ☐ Classical columns ☐ Tapered box supports ☐ Suspension cables ⊠Other: Tree trunks ☐Suspension rods □ Spindlework □ Jigsawn trim

### ⊠Metal **Ancillary Buildings (specify # and type)**

 $\boxtimes \mathsf{Wood}$ 

Shed 35T Other: 35T Garage 35T Barn 35T

□Fabric

☐Other35T

### Landscape/Site Features

Materials:

 Sidewalks □Other: 35T □ Terracing □Drives □Well/cistern □Gardens □Stone  $\square$ Wood □Other materials: 35T □ Concrete □Brick

Landscape Notes: 35T

### **TEXAS HISTORICAL COMMISSION** HISTORIC RESOURCES SURVEY FORM Local ID PROJECT# 01078348 TARRANT County FORT WORTH City 2340 N. Main Street Address **SECTION 3 Historical Information Associated Historical Context:** □Agriculture □Arts **⊠**Commerce ☐ Immigration/Settlement □ Communication □ Education □ Exploration □Health □Law/Government □Military □ Natural Resources ☐ Planning/Development ☐ Religion/Spirituality ☐ Social/Cultural □Transportation □Other: 35T ☐ Science/Technology Applicable National Register (NR) Criteria: $\boxtimes \mathsf{A}$ Associated with events that have made a significant contribution to the broad pattern of our history $\Box B$ Associated with the lives of persons significant in our past Embodies the distinctive characteristics of a type, period or method of construction or represents the work of a $\boxtimes C$ master, or possesses high artistic value, or represents a significant and distinguishable entity whose components lack individual distinctions Has yielded, or is likely to yield, information important in prehistory of history $\Box D$ Areas of Significance: Architecture, Commerce Period(s) of Significance: 1930-1962 Level of Significance: □State □Local Integrity: ⊠Location ⊠Design ☐ Materials **⊠Workmanship** Setting **⊠** Association Integrity notes: Building has a somewhat high level of integrity Individually Eligible? ⊠Yes □No □Undetermined Within Potential NR District? ⊠Yes □No □Undetermined Is Property Contributing? ⊠Yes $\square$ No □Undetermined Example of small commercial building erected near Stockyards to provide goods **Priority:** ⊠High □Medium □Low Explain: and services to those residing or working (see manual for definitions) in burgeoning area. Other Information Is prior documentation available □Yes $\boxtimes N_0$ □Unknown Type: □HABS □Survey Other for this resource?

## **Questions?**

**Contact Survey Coordinator** History Programs Division, Texas Historical Commission 512/463-5853 history@thc.state.tx.us

35T

version 3/2013

Documentation details



www.thc.state.tx.us

		TEXAS HISTORI	CAL CO	MMIS	SION		
HISTORIC RESOURCES SURVEY FORM							
35T							
					(	City FORT WOR	RTH
2341 N	. Main Street						
ntory							
ne	35T						
ne							
mation:							
	Main Street						
			Zip			0=0400	<u> </u>
		t e			Longitude:	-97.3493	31
						Voor	35T
			□Diet	triot		rear	331
		ucture 🗆 Object 🗀 Site		liiCl			
_		ting? TVes TNo)					
		_		col	□Othor25T	-	
	LKINL LO	INIVI LITIC LISAL					
	1074	M ∧ atural □ Eatiment				County Toy B	ocordo
Construction Date: 1974 ⊠Actual □Estimated Source: Tarrant County Tax Records  Function							
				04.00		,	
<b>0:</b> [	□ A arioulturo	⊠Commorco/trado				•	
	□Agriculture	⊠Commerce/trade	□Defe	ense		□Domestic	□Educational
ent [	□Healthcare	⊠Commerce/trade □Industry/Processing	□Defe	ense	on/Culture	•	
ent [	□Healthcare □Other: 35T	☐Industry/Processing	□Defe □Rec	ense reation		□Domestic □Religious	□Educational □Social
ent [ e: [	□Healthcare □Other: 35T □Agriculture	☐ Industry/Processing  ☐ Commerce/trade	□Defe	ense reation	on/Culture	□Domestic □Religious □Domestic	□Educational □Social □Educational
ent [ e: [ ent [	□Healthcare □Other: 35T □Agriculture □Healthcare	☐Industry/Processing	□Defe	ense reation		□Domestic □Religious	□Educational □Social
ent [ e: [ ent [	□Healthcare □Other: 35T □Agriculture □Healthcare □Other: 35T	☐ Industry/Processing  ☐ Commerce/trade	□Defe	ense reation	on/Culture	□Domestic □Religious □Domestic	□Educational □Social □Educational
ent [ e: [ ent [ emt [ emation	☐ Healthcare ☐ Other: 35T ☐ Agriculture ☐ Healthcare ☐ Other: 35T	☐ Industry/Processing  ☐ Commerce/trade	□Defe □Rec □Defe □Rec	ense reation ense reation	on/Culture on/Culture	□Domestic □Religious □Domestic □Religious	□Educational □Social □Educational □Social
ent [ e: [ ent [ matior y: KII	☐ Healthcare ☐ Other: 35T ☐ Agriculture ☐ Healthcare ☐ Other: 35T ☐ WRIGHT	☐ Industry/Processing  ☐ Commerce/trade ☐ Industry/Processing	□Defe □Rec □Defe □Rec	ense creation ense creation	on/Culture on/Culture Recorded: N	□Domestic □Religious □Domestic □Religious	□Educational □Social □Educational □Social
ent [ e: [ ent [ matior y: KII	☐ Healthcare ☐ Other: 35T ☐ Agriculture ☐ Healthcare ☐ Other: 35T	☐ Industry/Processing  ☐ Commerce/trade	□Defe □Rec □Defe □Rec	ense creation ense creation	on/Culture on/Culture	□Domestic □Religious □Domestic □Religious	□Educational □Social □Educational □Social
ent [ e: [ ent [ matior y: KII	☐ Healthcare ☐ Other: 35T ☐ Agriculture ☐ Healthcare ☐ Other: 35T ☐ WRIGHT	☐ Industry/Processing  ☐ Commerce/trade ☐ Industry/Processing	□Defe □Rec □Defe □Rec	ense creation ense creation	on/Culture on/Culture Recorded: N	□Domestic □Religious □Domestic □Religious	□Educational □Social □Educational □Social
ent [ e: [ ent [ matior y: KII	☐ Healthcare ☐ Other: 35T ☐ Agriculture ☐ Healthcare ☐ Other: 35T ☐ WRIGHT	☐ Industry/Processing  ☐ Commerce/trade ☐ Industry/Processing	□Defe □Rec □Defe □Rec	ense creation ense creation	on/Culture on/Culture Recorded: N	□Domestic □Religious □Domestic □Religious	□Educational □Social □Educational □Social
ent [ e: [ ent [ matior y: KII	☐ Healthcare ☐ Other: 35T ☐ Agriculture ☐ Healthcare ☐ Other: 35T ☐ WRIGHT	☐ Industry/Processing  ☐ Commerce/trade ☐ Industry/Processing	□Defe □Rec □Defe □Rec	ense creation ense creation	on/Culture on/Culture Recorded: N	□Domestic □Religious □Domestic □Religious	□Educational □Social □Educational □Social
ent [ e: [ ent [ matior y: KII	☐ Healthcare ☐ Other: 35T ☐ Agriculture ☐ Healthcare ☐ Other: 35T ☐ WRIGHT	☐ Industry/Processing  ☐ Commerce/trade ☐ Industry/Processing	□Defe □Rec □Defe □Rec	ense creation ense creation	on/Culture on/Culture Recorded: N	□Domestic □Religious □Domestic □Religious	□Educational □Social □Educational □Social
ent [ e: [ ent [ matior y: KII	☐ Healthcare ☐ Other: 35T ☐ Agriculture ☐ Healthcare ☐ Other: 35T ☐ OTHER OF THE OTHER O	☐ Industry/Processing  ☐ Commerce/trade ☐ Industry/Processing	□Defe □Rec □Defe □Rec	ense creation ense creation	on/Culture on/Culture Recorded: N	□Domestic □Religious □Domestic □Religious	□Educational □Social □Educational □Social
ent [ e: [ ent [ matior y: KII	☐ Healthcare ☐ Other: 35T ☐ Agriculture ☐ Healthcare ☐ Other: 35T ☐ OTHER OF THE OTHER O	☐ Industry/Processing  ☐ Commerce/trade ☐ Industry/Processing	□Defe □Rec □Defe □Rec	ense creation ense creation	on/Culture on/Culture Recorded: N	□Domestic □Religious □Domestic □Religious	□Educational □Social □Educational □Social
ent [ e: [ ent [ matior y: KII	☐ Healthcare ☐ Other: 35T ☐ Agriculture ☐ Healthcare ☐ Other: 35T ☐ OTHER OF THE OTHER O	☐ Industry/Processing  ☐ Commerce/trade ☐ Industry/Processing	□Defe □Rec □Defe □Rec	ense creation ense creation	on/Culture on/Culture Recorded: N	□Domestic □Religious □Domestic □Religious	□Educational □Social □Educational □Social
ent [ e: [ ent [ matior y: KII	☐ Healthcare ☐ Other: 35T ☐ Agriculture ☐ Healthcare ☐ Other: 35T ☐ OTHER OF THE OTHER O	☐ Industry/Processing  ☐ Commerce/trade ☐ Industry/Processing	□Defe □Rec □Defe □Rec	ense creation ense creation	on/Culture on/Culture Recorded: N	□Domestic □Religious □Domestic □Religious	□Educational □Social □Educational □Social
ent [ e: [ ent [ matior y: KII	☐ Healthcare ☐ Other: 35T ☐ Agriculture ☐ Healthcare ☐ Other: 35T ☐ OTHER OF THE OTHER O	☐ Industry/Processing  ☐ Commerce/trade ☐ Industry/Processing	□Defe □Rec □Defe □Rec	ense creation ense creation	on/Culture on/Culture Recorded: N	□Domestic □Religious □Domestic □Religious	□Educational □Social □Educational □Social
ent [ e: [ ent [ matior y: KII	☐ Healthcare ☐ Other: 35T ☐ Agriculture ☐ Healthcare ☐ Other: 35T ☐ OTHER OF THE OTHER O	☐ Industry/Processing  ☐ Commerce/trade ☐ Industry/Processing	□Defe □Rec □Defe □Rec	ense ense ense ereation	on/Culture on/Culture Recorded: N	□Domestic □Religious □Domestic □Religious	□Educational □Social □Educational □Social
ent [ e: [ ent [ matior y: KII	☐ Healthcare ☐ Other: 35T ☐ Agriculture ☐ Healthcare ☐ Other: 35T ☐ OTHER OF THE OTHER O	□ Industry/Processing □ Commerce/trade □ Industry/Processing  To: 35T	□Defe □Rec □Defe □Rec	ense ense ense ereation	on/Culture on/Culture Recorded: N	□Domestic □Religious □Domestic □Religious	□Educational □Social □Educational □Social
ent [ e: [ ent [ matior y: KII	☐ Healthcare ☐ Other: 35T ☐ Agriculture ☐ Healthcare ☐ Other: 35T ☐ OTHER OF THE OTHER O	□ Industry/Processing □ Commerce/trade □ Industry/Processing  To: 35T	□Defe □Rec □Defe □Rec	ense ense ense ereation	on/Culture on/Culture Recorded: N	□Domestic □Religious □Domestic □Religious	□Educational □Social □Educational □Social
	tory ne mation: 2341 N 2341 N 2341 N 2341 N 2341 N 2441 N	TARRANT 2341 N. Main Street  Interval	TARRANT 2341 N. Main Street  atory  ne 35T  ne mation: 2341 North Main LLC 2341 N. Main Street  Exas  Location: Latitude: 32.787873 iption (Lot/Block) Lot R4, Block 1 odivision M. G. Ellis Addition  pe: Building Structure Object Site signations: et (Is property contributing? Yes No)  NR RTHL OTHM HTC SAL	TARRANT 2341 N. Main Street  Interpretation: 2341 North Main LLC 2341 N. Main Street  245 City  255 City  265 Coation: Latitude: 32.787873  265 Location: Latitude: 32.787873  266 Location: Latitude: 32.787873  279 Location: Latitude: 32.787873  280 Location: Latitude: 32.787873  291 Location: Latitude: 32.787873  292 Location: Latitude: 32.787873  293 Location: Latitude: 32.787873  204 Location: Latitude: 32.787873  205 Location: Latitude: 32.787873  206 Location: Latitude: 32.787873  207 Location: Latitude: 32.787873  208 Location: Latitude: 32.787873  209 Location: Latitude: 32.787873  200 Location: Latitude: 32.787873  201 Location: Latitude: 32.787873  201 Location: Latitude: 32.787873  202 Location: Latitude: 32.787873  202 Location: Latitude: 32.787873  203 Location: Latitude: 32.787873  204 Location: Latitude: 32.787873  205 Location: Latitude: 32.787873  206 Location: Latitude: 32.787873  207 Location: Latitude: 32.787873  208 Location: Latitude: 32.787873  209 Location: Latitude: 32.787873  200 Location: Latitude: 32.787873  200 Location: Latitude: 32.787873  200 Location: Latitude: 32.787873  201 Location: Latitude: 32.787873  202 Location: Latitude: 32.787873  203 Location: Latitude: 32.787873  205 Location: Latitude: 32.787873  207 Location: Latitude: 32.787873  208 Location: Latitude: 32.787873  209 Location: Latitude: 32.787873  200 Location: Latitude: 32.787873  200 Location: Latitude: 32.787873  201 Location: Latitude: 32.787873  202 Location: Latitude: 32.787873  203 Location: Latitude: 32.787873  204 Location: Latitude: 32.787873  205 Location: Latitude: 32.787873  207 Location: Latitude: 32.787873  207 Location: Latitude: 32.787873  208 Location: Latitude: 32.787873  208 Location: Latitude: 32.787873  208 Location: Latitude: 32.787873  209 Location: Latitude: 32.787873  200 Location: Latitude: 32.787873  200 Location: Latitude: 32.787873  201 Location: Latitude: 32.787	HISTORIC RESOURCES SURV  35T TARRANT 2341 N. Main Street  Atory The Me	TARRANT  2341 N. Main Street   Atory  The me    The mation:  2341 North Main LLC    2341 N. Main Street    2341 N. Main Street    2341 N. Main Street    2441 N. Main Street    2540 Total    265 Location: Latitude: 32.787873    266 Location: Latitude: 32.787873    267 Location (Lot/Block) Lot R4, Block 1    268 Dedivision M. G. Ellis Addition    279e: Building Structure Object Site District    258 Signations:    258 Ct. (Is property contributing? Yes No)    258 NR RTHL OTHM HTC SAL Local Other35T    258 Builder: 35T	HISTORIC RESOURCES SURVEY FORM  35T

#### **TEXAS HISTORICAL COMMISSION** HISTORIC RESOURCES SURVEY FORM PROJECT# Local ID 00825468 35T TARRANT County City FORT WORTH 2341 N. Main Street Address **SECTION 2 Architectural Description** General Architectural Description: 1-story, 1-bay brick minimalist-style commercial building with shed roof. Smaller version of 2315 N. Main St. ☐ Additions, modifications, specify dates: ☐ Relocated, specify date, former location 35T and information of interest: Stylistic Influence(s) □Log traditional ☐Gothic Revival ☐ Pueblo Revival □ Shinale □International ☐Greek Revival ☐ Romanesque Revival ☐ Spanish Colonial ☐ Post-war Modern □Tudor Revival □Italianate ☐ Folk Victorian □ Neo-Classical □ Prairie □Ranch □ Craftsman □ Commercial Style ☐ Second Empire ☐ Colonial Revival ☐Beaux Arts □Eastlake ☐ Renaissance Revival ☐Mission ☐ Art Deco ☐ No Style □Queen Anne ☐ Exotic Revival □Monterey □Moderne ⊠Other **Structural Details** Roof Form $\square$ Hipped ☐ Flat w/ parapet □Gable □Gambrel ⊠Shed □Mansard □ Pyramidal Other: Shed **Roof Materials** □Wood shingles □Tile □Composition Shingles □Metal □Other: 35T Wall Materials ⊠Brick □Stucco □Stone ☐Wood shingles Log □Terra Cotta □ Concrete ☐ Siding: Other 35T ☐Metal: □Wood Siding □ Glass □Asbestos □Vinyl □Other: 35T **Windows** ⊠Fixed □ Double Hung ☐Wood Sash □ Casement □ Decorative Screenwork Other: 35T □ Sliding **Doors (Primary Entrance)** ☐Single door □ Double door □With sidelights ☐With transom □Other: 35T Plan □L-plan □T-plan ☐ Modified L-plan $\square$ 2-room ☐ Center Passage □Shotgun □ Open □Bungalow □Irregular ☐ Four Square ⊠ Rectangular □Other35T # of Stories: Basement: □None □ Partial □Full Chimneys Specify # 0 □Interior □ Exterior □Brick □Stone □Stucco ☐ Corbelled Caps □Other: 35T PORCHES/CANOPIES Form: ☐ Shed Roof □Flat Roof ☐ Hipped Roof ☐ Gable Roof □Inset **⊠Other:** NONE Support: □Wood posts (plain) ⊠Wood posts (turned) ☐ Fabricated metal ☐ Masonry pier ☐Box columns □Classical columns ☐ Tapered box supports ☐ Suspension cables ☐Suspension rods □ Spindlework □ Jigsawn trim ⊠Other: N/A ⊠Other N/A Materials: □Metal $\square$ Wood □Fabric Ancillary Buildings (specify # and type) Garage 35T Barn 35T Other: 35T Shed 35T Landscape/Site Features ⊠ Sidewalks □Drives □Well/cistern □Gardens □Other: 35T □ Terracing □Stone $\square$ Wood □ Concrete □Brick □Other materials: 35T

Landscape Notes: 35T

### **TEXAS HISTORICAL COMMISSION** HISTORIC RESOURCES SURVEY FORM Local ID PROJECT# 00825468 TARRANT FORT WORTH County City 2341 N. Main Street Address **SECTION 3 Historical Information Associated Historical Context:** □Agriculture □Arts **⊠** Commerce ☐ Immigration/Settlement □ Communication □ Education □ Exploration □Health □Law/Government □Military □ Natural Resources ☐ Planning/Development ☐ Religion/Spirituality ☐ Social/Cultural □Transportation □Other: 35T ☐ Science/Technology Applicable National Register (NR) Criteria: $\Box A$ Associated with events that have made a significant contribution to the broad pattern of our history $\Box B$ Associated with the lives of persons significant in our past Embodies the distinctive characteristics of a type, period or method of construction or represents the work of a $\boxtimes C$ master, or possesses high artistic value, or represents a significant and distinguishable entity whose components lack individual distinctions Has yielded, or is likely to yield, information important in prehistory of history $\Box D$ Areas of Significance: Architecture, Commerce Period(s) of Significance: N/A Level of Significance: □ National □State □Local Integrity: ⊠Location ⊠Design **⊠**Materials **⊠Workmanship** Setting **⊠** Association Non-historic building maintains original architectural integrity Integrity notes: Individually Eligible? □Yes $\boxtimes No$ □Undetermined Within Potential NR District? □Yes $\boxtimes No$ □Undetermined Is Property Contributing? □Yes $\square$ No □Undetermined **Priority:** Building will not be NRHP-eligible until □High □Medium ⊠Low Explain: (see manual for definitions) Other Information Is prior documentation available □Yes $\boxtimes No$ □Unknown Type: □HABS □Other □ Survey for this resource?

### **Questions?**

**Contact Survey Coordinator** History Programs Division, Texas Historical Commission 512/463-5853 history@thc.state.tx.us

version 3/2013

**Documentation details** 



TEXAS HISTORICAL COMM	SSION
-----------------------	-------

TICTODIC	DECOLIDATE	CTIDATEST	EODM
IISTURIU	RESOURCES	SURVEY	rukw

HISTORIC RESOURCES SURVET FORM					
PROJECT#	35T	Local ID	01078313		
County	TARRANT	City	FORT WORTH		
Address	2350 N. Main Street				

SECTION 1						
Basic Inventory						
Current Name Geronimo's						
Historic Name 35T						
Owner Information:						
1	Status 35T					
Address 2356 N. Main Street	City Fort Worth					
State Texas Z	Zip 76164					
Geographic Location: Latitude: 32.787549	Longitude:97.349032					
Legal Description (Lot/Block) Lot 19 & 20/Block 217						
Addition/Subdivision Googins Subdivision	Year 35T					
Property Type: ⊠Building □Structure □Object □Site □	District					
Current Designations:						
⊠NR District (Is property contributing?  ⊠Yes  □No)						
□NHL □NR □RTHL □OTHM □HTC □SAL □	□Local □Other35T					
Architect: 35T Box	Architect: 35T Builder: 35T					
Construction Date: 1908 □Actual ⊠Estimated	Source: Tarrant County Tax Records, Historic Resources					
Survey: Fort Worth, Near North Side and West Side, Westover H	lills (1988)					
Function						
Current Use: □ Agriculture ☑ Commerce/trade □	Defense □Domestic □Educational					
_	Recreation/Culture □Religious □Social					
□Vacant □Other: 35T	<b>G</b>					
Historic Use: □ Agriculture □ Commerce/trade □	Defense □Domestic □Educational					
☐Government ☐Healthcare ☐Industry/Processing ☐	Recreation/Culture □Religious ⊠Social					
□Vacant □Other: 35T						
Image Information						
Recorded by: KIP WRIGHT	Date Recorded: AUGUST 2015					
Photo Data: ID# 35T To: 35T	Primary Image ID: 35T					



#### **TEXAS HISTORICAL COMMISSION** HISTORIC RESOURCES SURVEY FORM PROJECT# Local ID 01078313 35T TARRANT County City FORT WORTH 2350 N. Main Street Address **SECTION 2 Architectural Description** General Architectural Description: 2-story, 3-bay brick commercial building. Corbelling above first and second stories. Narrow, 2-story windows with cast-stone lintels. Parapet topped with terra-cotta tile coping. Cast-iron eyelets remain on building for porch-roof suspension rods. Street-level storefront has been heavily modified with stucco, Faux Frontier wood cladding, and aluminum siding. ☐ Relocated, specify date, former location 35T and information of interest: Stylistic Influence(s) □Log traditional □ Shingle ☐Gothic Revival ☐ Pueblo Revival □International ☐Greek Revival ☐ Romanesque Revival □Tudor Revival ☐ Spanish Colonial □ Post-war Modern □Italianate ☐ Folk Victorian ☐ Neo-Classical □ Prairie □Ranch ☐ Second Empire ☐Beaux Arts □ Craftsman ☐ Colonial Revival □Eastlake ☐ Renaissance Revival ☐Mission ☐ Art Deco ☐ No Style $\square$ Other □Queen Anne ☐ Exotic Revival □Monterey □Moderne **Structural Details Roof Form** □Gable □Shed □Hipped □Gambrel □Mansard □ Pyramidal Other: 35T **Roof Materials** □Wood shingles □Tile □ Composition Shingles □Metal □Other: 35T **Wall Materials** ⊠Brick □Stucco □Stone ☐Wood shingles □Loa ☐Terra Cotta □ Concrete ☐Metal: □Wood Siding ☐ Siding: Other 35T □Glass □Asbestos □Vinyl □Other: 35T Windows □Fixed □ Double Hung ☐Wood Sash ⊠Metal Sash □ Casement □ Sliding □ Decorative Screenwork Other: Casement **Doors (Primary Entrance)** ☐ Double door $\square$ With transom ☐Single door □With sidelights □Other: 35T Plan □L-plan □T-plan ☐ Modified L-plan $\square$ 2-room □ Open ☐ Center Passage □Bungalow □Shotgun □Irregular ☐ Four Square ⊠Rectangular □Other35T # of Stories: Basement: □None □ Partial □Full Chimneys Specify # 0 □Interior □ Exterior □Other: 35T □Brick □Stone □Stucco ☐ Corbelled Caps **PORCHES/CANOPIES** ☐Flat Roof ☐ Hipped Roof ☐Gable Roof Form: ☐ Shed Roof ⊠Inset Other: Awning Support: ☐Wood posts (plain) □Wood posts (turned) ☐ Masonry pier ☐ Fabricated metal ☐Box columns ☐Classical columns ☐ Tapered box supports ☐ Suspension cables ☐Suspension rods □ Spindlework □ Jigsawn trim □Other: 35T Materials: ⊠Metal □Wood □Fabric □Other35T Ancillary Buildings (specify # and type) Garage 35T Barn 35T Shed 35T Other: 35T Landscape/Site Features ⊠ Sidewalks □ Terracing □Drives □Well/cistern □Gardens □Other: 35T □Other materials: 35T □Stone $\square$ Wood □ Concrete □Brick Landscape Notes: 35T

## **TEXAS HISTORICAL COMMISSION** HISTORIC RESOURCES SURVEY FORM PROJECT# Local ID 01078313 TARRANT City FORT WORTH County 2350 N. Main Street Address **SECTION 3 Historical Information Associated Historical Context:** □Agriculture □Arts ⊠ Commerce □ Communication □ Education □ Exploration □Health ☐ Immigration/Settlement ☐ Planning/Development □Law/Government □Military □ Natural Resources ☐ Religion/Spirituality Social/Cultural □Other: 35T ☐Science/Technology □Transportation Applicable National Register (NR) Criteria: Associated with events that have made a significant contribution to the broad pattern of our history □В Associated with the lives of persons significant in our past Embodies the distinctive characteristics of a type, period or method of construction or represents the work of a $\boxtimes C$ master, or possesses high artistic value, or represents a significant and distinguishable entity whose components lack individual distinctions $\Box D$ Has yielded, or is likely to yield, information important in prehistory of history Areas of Significance: Architecture, Commerce, Social History Period(s) of Significance: 1908-1962 Level of Significance: ⊠National □State □Local ⊠Location Integrity: ⊠Design **⊠Workmanship** Setting Building has moderate level of integrity Integrity notes: Individually Eligible? □Yes $\boxtimes No$ □Undetermined Within Potential NR District? ⊠Yes $\square$ No □Undetermined Is Property Contributing? ⊠Yes □No □Undetermined Example of commercial building erected near Stockyards to provide goods and **Priority:** $\boxtimes$ High □Medium Low Explain: services to those residing or working in (see manual for definitions) burgeoning area. Top floor served as union hall (1949-1974). **Other Information** Is prior documentation available ⊠Yes □No □Unknown Type: □HABS ⊠Survey □Other for this resource?

Historic Resources Survey: Fort Worth, Near North Side and West Side, Westover Hills (1988),

## **Ouestions?**

Documentation details

Contact Survey Coordinator History Programs Division, Texas Historical Commission 512/463-5853 history@thc.state.tx.us version 3/2013

Site #174



## TEXAS HISTORICAL COMMISSION HISTORIC RESOURCES SURVEY FORM Local ID PROJECT# 01078305 TARRANT FORT WORTH County City Address 2356 N. Main Street **SECTION 1 Basic Inventory Current Name** Motor Supply & Brake Service Historic Name Owner Information: **Jack Walters** Name Status 2356 N. Main Street Address City Fort Worth State Texas Zip 76164 Geographic Location: Latitude: 32,787689 -97.349028 Longitude: Legal Description (Lot/Block) Lots 17 & 18/Block 217 Addition/Subdivision Googins Subdivision 35T Year Property Type: ⊠Building □Structure □Object □Site □ District **Current Designations:** $\boxtimes$ NR District (Is property contributing? $\boxtimes$ Yes $\square$ No) $\square$ NHL $\square$ NR $\square$ RTHL $\Box$ OTHM □HTC $\square$ SAL □Local □Other35T Architect: 35T Builder: 35T **Construction Date:** ⊠Estimated Source: Tarrant County Tax Records, Historic Resources 1945 □Actual Survey: Fort Worth, Near North Side and West Side, Westover Hills (1988) **Function Current Use:** □Agriculture □ Commerce/trade □ Domestic □ Educational □ Defense □Government ☐ Industry/Processing □Healthcare ☐ Recreation/Culture ☐ Religious □ Social

□Defense

☐ Recreation/Culture

□ Domestic

□ Religious

□ Educational

□ Social

□Other: 35T

□Agriculture

□Healthcare

□Other: 35T

ID# 35T

⊠Commerce/trade

☐ Industry/Processing

⊠Vacant **Historic Use:** 

□Vacant

□Government

Recorded by: Photo Data:

Image Information



#### TEXAS HISTORICAL COMMISSION HISTORIC RESOURCES SURVEY FORM PROJECT# 35T Local ID 01078305 County TARRANT City FORT WORTH Address 2356 N. Main Street **SECTION 2 Architectural Description** General Architectural Description: 1-story, 3-bay, white glazed-brick building with center-bay garage door. Rear elevation is red brick with segmental arch windows, suggesting that the building core is older than 1945. Windows and doors covered with boards. Aluminum overhead garage door. □ Relocated, specify date, former location 35T and information of interest: Stylistic Influence(s) ☐ Pueblo Revival □Log traditional □ Shinale ☐Gothic Revival □International ☐Greek Revival ☐Romanesque Revival ☐Tudor Revival ☐ Spanish Colonial ☐ Post-war Modern □Italianate ☐ Folk Victorian □ Neo-Classical □Prairie □Ranch ☐ Second Empire □ Colonial Revival ☐Beaux Arts □ Craftsman □ Commercial Style □Eastlake ☐ Renaissance Revival ☐Mission ☐ Art Deco □ Queen Anne ☐ Exotic Revival □Monterey □Moderne □ Other **Structural Details Roof Form** □Gable □Hipped □Gambrel □Shed □ Pyramidal □Mansard Other: 35T **Roof Materials** ☐Wood shingles □Tile □ Composition Shingles □Metal □Other: 35T **Wall Materials** ⊠Brick ☐Wood shingles □Terra Cotta □ Concrete □Stucco □Stone Log ☐Metal: □Wood Siding ☐ Siding: Other 35T □Glass □Asbestos □Vinyl □Other: 35T Windows □Fixed □ Double Hung □Wood Sash ☐ Metal Sash □ Casement □Sliding ☐ Decorative Screenwork Other: Covered with boards **Doors (Primary Entrance)** □ Double door ⊠Single door □With sidelights □Other: 35T Plan □T-plan ☐ Center Passage □L-plan ☐ Modified L-plan $\square$ 2-room □ Open □Bungalow □ Shotgun ☐ Four Square □Irregular ⊠Rectangular □Other35T # of Stories: Basement: □None □Partial □Full Chimneys Specify # 0 □ Interior □ Exterior □Brick ☐ Corbelled Caps □Other: 35T □Stone □Stucco PORCHES/CANOPIES ☐Flat Roof Form: ☐ Shed Roof ☐ Hipped Roof ☐Gable Roof **⊠Other:** NONE □Inset Support: □Wood posts (turned) ☐ Fabricated metal □Wood posts (plain) ☐ Masonry pier ☐Box columns ☐ Classical columns ☐ Tapered box supports ☐ Suspension cables ☐Suspension rods □ Spindlework □Jigsawn trim □Other: N/A Materials: □Metal $\square$ Wood □Fabric ⊠Other N/A

Shed 35T

□Gardens

□ Other materials: 35T

□Well/cistern

□Brick

Other: 35T

□Other: 35T

Ancillary Buildings (specify # and type)

□Terracing

 $\square$ Wood

Barn 35T

□Drives

□ Concrete

Garage 35T

Sidewalks

□Stone

Landscape/Site Features

Landscape Notes: 35T

## **TEXAS HISTORICAL COMMISSION** HISTORIC RESOURCES SURVEY FORM Local ID PROJECT# 01078305 TARRANT County FORT WORTH City 2356 N. Main Street Address **SECTION 3 Historical Information Associated Historical Context:** □Agriculture □Arts **⊠**Commerce ☐ Immigration/Settlement □ Communication □ Education □ Exploration □Health □Law/Government □Military □ Natural Resources ☐ Planning/Development ☐ Religion/Spirituality ☐ Social/Cultural □Transportation □Other: 35T ☐ Science/Technology Applicable National Register (NR) Criteria: $\boxtimes \mathsf{A}$ Associated with events that have made a significant contribution to the broad pattern of our history $\Box B$ Associated with the lives of persons significant in our past Embodies the distinctive characteristics of a type, period or method of construction or represents the work of a $\boxtimes C$ master, or possesses high artistic value, or represents a significant and distinguishable entity whose components lack individual distinctions Has yielded, or is likely to yield, information important in prehistory of history $\Box D$ Areas of Significance: Architecture, Commerce Period(s) of Significance: 1945-1962 Level of Significance: □State □Local Integrity: ⊠Location ⊠Design **⊠**Materials **⊠Workmanship** Setting Building has fair level of integrity Integrity notes: Individually Eligible? □Yes $\boxtimes No$ □Undetermined Within Potential NR District? ⊠Yes □No □Undetermined Is Property Contributing? ⊠Yes $\square$ No □Undetermined Example of small commercial building erected near Stockyards to provide goods **Priority:** ⊠High □Medium □Low Explain: and services to those residing or working (see manual for definitions) in burgeoning area. Other Information Is prior documentation available ⊠Yes □Unknown $\square$ No Type: □ HABS □ Other ⊠Survey for this resource? Historic Resources Survey: Fort Worth, Near North Side and West Side, Westover Hills (1988),

## **Questions?**

Documentation details

Contact Survey Coordinator
History Programs Division, Texas Historical Commission
512/463-5853
history@thc.state.tx.us
version 3/2013

Site #175



		TEXAS HISTORICAL COMMISSION	
		HISTORIC RESOURCES SURVEY FORM	
PROJECT #	35T	Local ID	01078291
County	TARRANT	City	FORT WORTH
Address	2358 N. Main Street		
<b>SECTION 1</b>			
Basic Inver	ntory		

SECTION 1	
Basic Inventory	
Current Name Ponder Boot Company	
Historic Name Alderson Millinery Shop	
Owner Information:	
Name Jack Walters	Status 35T
Address 2356 N. Main Street	City Fort Worth
State Texas	Zip 76164
Geographic Location: Latitude: 32.787783	Longitude: -97.349023
Legal Description (Lot/Block) Lot 16/Block 217	
Addition/Subdivision Googins Subdivision	Year 35T
Property Type: ⊠Building □Structure □Object □Site	□District
Current Designations:	
□NHL □NR □RTHL □OTHM □HTC □SAL	□Local □Other35T
Architect: 35T	Builder: 35T
Construction Date: 1924 ⊠Actual □Estimate	d Source: Historic Resources Survey: Fort Worth, Near
North Side and West Side, Westover Hills (1988)	
Function	
Current Use: ☐ Agriculture ☐ Commerce/trade	□Defense □Domestic □Educational
□Government □Healthcare □Industry/Processing	□Recreation/Culture □Religious □Social
□Vacant □Other: 35T	-
Historic Use: ☐ Agriculture ☐ Commerce/trade	□Defense □Domestic □Educational
□Government □Healthcare □Industry/Processing	□Recreation/Culture □Religious □Social
□Vacant □Other: 35T	
Image Information	
Recorded by: KIP WRIGHT	Date Recorded: AUGUST 2015
Photo Data: ID# 35T To: 35T	Primary Image ID: 35T



#### **TEXAS HISTORICAL COMMISSION** HISTORIC RESOURCES SURVEY FORM PROJECT# Local ID 01078291 35T TARRANT County City FORT WORTH 2358 N. Main Street Address **SECTION 2 Architectural Description** General Architectural Description: 1-story, 1-bay brick building with corbelled parapet roof and frieze, with glazed brick in frieze. Bay enclosed with glass block prior to 1988 □ Relocated, specify date, former location 35T and information of interest: Stylistic Influence(s) □Log traditional ☐Gothic Revival □ Shinale ☐ Pueblo Revival □International ☐Greek Revival ☐ Romanesque Revival □Tudor Revival ☐ Spanish Colonial ☐ Post-war Modern □Italianate ☐ Folk Victorian □ Neo-Classical □ Prairie □Ranch ☐ Second Empire ☐ Colonial Revival ☐Beaux Arts □ Craftsman □Eastlake ☐ Renaissance Revival ☐Mission ☐ Art Deco ☐ No Style □Queen Anne ☐ Exotic Revival □Monterey □Moderne □Other **Structural Details** Roof Form □Gable □Hipped □Gambrel □ Shed □Mansard □ Pyramidal Other: 35T **Roof Materials** □Wood shingles □Tile □Composition Shingles □Metal □Other: 35T Wall Materials ⊠Brick □Stucco □Stone ☐Wood shingles Log □Terra Cotta □ Concrete ☐ Siding: Other 35T ☐Metal: □Wood Siding □ Glass □Asbestos □Vinyl □Other: 35T Windows ⊠Fixed □ Double Hung ☐Wood Sash ☐ Metal Sash □ Casement □ Decorative Screenwork Other: 35T □ Sliding **Doors (Primary Entrance)** ⊠Single door ☐ Double door □With sidelights □With transom □Other: 35T Plan □L-plan □T-plan ☐ Modified L-plan $\square$ 2-room ☐ Center Passage □ Open □Bungalow □Shotgun □Irregular ☐ Four Square ⊠ Rectangular □Other35T # of Stories: Basement: □None □ Partial □Full Chimneys Specify # 0 □Interior □ Exterior □Brick □Stone □Stucco ☐ Corbelled Caps □Other: 35T PORCHES/CANOPIES Form: ☐ Shed Roof ☐Flat Roof ☐ Hipped Roof ☐ Gable Roof □Inset **⊠Other:** NONE Support: □Wood posts (plain) □Wood posts (turned) ☐ Fabricated metal ☐ Masonry pier ☐Box columns □Classical columns ☐ Tapered box supports ☐ Suspension cables ☐Suspension rods □ Spindlework □ Jigsawn trim ⊠Other: N/A Materials: □Metal $\square$ Wood □Fabric ⊠Other N/A Ancillary Buildings (specify # and type) Garage 35T Barn 35T Other: 35T Shed 35T Landscape/Site Features ⊠ Sidewalks □ Drives □Well/cistern □Gardens □Other: 35T □ Terracing □Stone $\square$ Wood □ Concrete □Brick □Other materials: 35T

Landscape Notes: 35T

## **TEXAS HISTORICAL COMMISSION** HISTORIC RESOURCES SURVEY FORM PROJECT# Local ID 01078291 TARRANT City FORT WORTH County 2358 N. Main Street Address **SECTION 3 Historical Information Associated Historical Context:** □Agriculture □Arts ⊠ Commerce □ Communication □ Education □ Exploration □Health ☐ Immigration/Settlement ☐ Planning/Development □Law/Government □Military □ Natural Resources ☐ Religion/Spirituality ☐ Social/Cultural □Other: 35T ☐ Science/Technology □Transportation Applicable National Register (NR) Criteria: Associated with events that have made a significant contribution to the broad pattern of our history □В Associated with the lives of persons significant in our past Embodies the distinctive characteristics of a type, period or method of construction or represents the work of a $\boxtimes C$ master, or possesses high artistic value, or represents a significant and distinguishable entity whose components lack individual distinctions Has yielded, or is likely to yield, information important in prehistory of history $\Box D$ Areas of Significance: Architecture, Commerce Period(s) of Significance: 1924-1962 Level of Significance: ⊠National □State □Local Integrity: ⊠Location ⊠Design **⊠Workmanship** Setting Integrity notes: 35T Individually Eligible? ⊠Yes □No □Undetermined Within Potential NR District? ⊠Yes $\square$ No □Undetermined Is Property Contributing? ⊠Yes □No □Undetermined Example of small commercial building Priority: erected near Stockyards to provide goods $\boxtimes$ High □Medium □Low Explain: (see manual for definitions) and services to those residing or working in burgeoning area. Other Information Is prior documentation available □HABS ⊠Yes □No □Unknown Type: ⊠Survey □ Other for this resource? Historic Resources Survey: Fort Worth, Near North Side and West Side, Westover Hills (1988),

## **Ouestions?**

Documentation details

Contact Survey Coordinator History Programs Division, Texas Historical Commission 512/463-5853 history@thc.state.tx.us

Site #176

version 3/2013



		HISTORIC RESOUL	RCES SURV	VEY FORM		
PROJECT# 35T				Local	D 01078275	
	RANT			Ci	ty FORT WORT	ГН
Address 2400	N. Main Street					
SECTION 1						
Basic Inventory						
Current Name	35T					
Historic Name	Mitchell's Stor	e/Jacobson's Bargain Hou	use			
Owner Informatio						
Name Jack V	Valters		Status	35T		
Address 2356 I	N. Main Street		City	Fort Worth		
State Texas	1		Zip	76164		
Geographic Loc		32.787984		_ Longitude:	-97.34902	9
Legal Description	(Lot/Block) Lot	ts 12, 13, 14/Block 217				
Addition/Subdivis	ion Googins Sul	bdivision			Year	35T
Property Type:	⊠Building □Stru	ıcture □Object □Site	□ District			
<b>Current Designa</b>	tions:	•				
⊠NR District (Is	property contribut	ing? ⊠Yes □No)				
□NHL □NR	□RTHL □OT	=	□Local	□Other35T		
Architect: 35T			Builder: 3	35T		
Construction Da	te: 1946	⊠Actual □Estimat	ted Tarrar	nt County Tax	Records, Tarra	ant County Historic
Resources Surve	y: Fort Worth, Nea	r North Side and West Sid	de, Westove	er Hills (1988)		•
Function						
Current Use:	□Agriculture	⊠Commerce/trade	□Defense	9	□Domestic	□Educational
□Government	□Healthcare	□ Industry/Processing	□Recreat	ion/Culture	□Religious	□Social
□Vacant	□Other: 35T					
Historic Use:	□Agriculture	⊠Commerce/trade	□Defense	)	□Domestic	□Educational

☐ Recreation/Culture

□Religious

□Social

☐ Industry/Processing

□Government

Recorded by: Photo Data:

Image Information


□Vacant

□Healthcare

□Other: 35T

KIP WRIGHT

ID# 35T



#### **TEXAS HISTORICAL COMMISSION** HISTORIC RESOURCES SURVEY FORM PROJECT# Local ID 01078275 35T TARRANT County City FORT WORTH 2400 N. Main Street Address **SECTION 2 Architectural Description** General Architectural Description: 1-story, 3-bay brick commercial building with yellow brick façade and red brick sides. Mostly-intact 3-part storefront with large display windows. Inset entrance. Blue architectural glass above windows and entrance. Shed porch with corrugated metal roof. Carved and turned-post wood supports. Faux Frontier wood-framed windows. □ Relocated, specify date, former location 35T and information of interest: Stylistic Influence(s) □Log traditional □ Shingle ☐Gothic Revival ☐ Pueblo Revival □International ☐Greek Revival ☐ Romanesque Revival □Tudor Revival ☐ Spanish Colonial ☐ Post-war Modern □Italianate ☐ Folk Victorian ☐ Neo-Classical □ Prairie □Ranch ☐ Second Empire ☐Beaux Arts □ Craftsman □ Commercial Style ☐ Colonial Revival □Eastlake ☐ Renaissance Revival ☐Mission ☐ Art Deco □Moderne $\square$ Other □Queen Anne ☐ Exotic Revival □Monterey **Structural Details Roof Form** □Gable □Shed □Hipped □Gambrel □Mansard □ Pyramidal Other: 35T **Roof Materials** □Wood shingles □Tile □Composition Shingles □Metal □Other: 35T **Wall Materials** ⊠Brick □ Stucco □Stone ☐Wood shingles □Loa □Terra Cotta □ Concrete ☐Metal: □Wood Siding ☐ Siding: Other 35T □Glass □Asbestos □Vinyl □Other: 35T Windows ⊠Fixed □ Double Hung ☐Wood Sash ☐ Metal Sash □ Casement □ Sliding □ Decorative Screenwork Other: 35T **Doors (Primary Entrance)** □ Double door ☐Single door ⊠With transom □With sidelights □Other: 35T Plan □L-plan □T-plan ☐ Modified L-plan □2-room □ Open ☐ Center Passage □Bungalow □Shotgun □Irregular ☐ Four Square ⊠Rectangular □Other35T # of Stories: Basement: □None □ Partial □Full Chimneys Specify # 0 □Interior □ Exterior □Other: 35T □Brick □Stone □Stucco ☐ Corbelled Caps **PORCHES/CANOPIES** ☐Flat Roof ☐ Hipped Roof ☐Gable Roof Form: ⊠Inset ☐Other: 35T Support: ☐Wood posts (plain) ⊠Wood posts (turned) ☐ Masonry pier ☐ Fabricated metal ☐Box columns ☐Classical columns ☐ Tapered box supports ☐ Suspension cables ☐Suspension rods □ Spindlework □ Jigsawn trim ⊠Other: Carved Materials: ⊠Metal $\boxtimes$ Wood □Fabric □Other35T Ancillary Buildings (specify # and type) Garage 35T Barn 35T Shed 35T Other: 35T Landscape/Site Features Sidewalks □ Terracing □Drives □Well/cistern □Gardens □Other: 35T □Other materials: 35T □Stone $\square$ Wood □ Concrete □Brick Landscape Notes: 35T

## **TEXAS HISTORICAL COMMISSION** HISTORIC RESOURCES SURVEY FORM Local ID PROJECT# 01078275 TARRANT FORT WORTH County 2400 N. Main Street Address **SECTION 3 Historical Information Associated Historical Context:** □Agriculture □Arts **⊠**Commerce ☐ Immigration/Settlement □ Communication □ Education □ Exploration □Health □Law/Government □Military □ Natural Resources ☐ Planning/Development ☐ Religion/Spirituality ☐ Social/Cultural □Transportation □Other: 35T ☐ Science/Technology Applicable National Register (NR) Criteria: $\boxtimes \mathsf{A}$ Associated with events that have made a significant contribution to the broad pattern of our history $\Box B$ Associated with the lives of persons significant in our past Embodies the distinctive characteristics of a type, period or method of construction or represents the work of a $\boxtimes C$ master, or possesses high artistic value, or represents a significant and distinguishable entity whose components lack individual distinctions Has yielded, or is likely to yield, information important in prehistory of history $\Box D$ Areas of Significance: Architecture, Commerce Period(s) of Significance: 1946-1962 Level of Significance: □State □Local Integrity: ⊠Location ⊠Design **⊠**Materials **⊠Workmanship** Setting **⊠** Association High level of integrity Integrity notes: Individually Eligible? ⊠Yes $\square$ No □Undetermined Within Potential NR District? ⊠Yes □No □Undetermined Is Property Contributing? ⊠Yes $\square$ No □Undetermined Very good example of small commercial building erected near Stockyards to **Priority:** ⊠High □Medium □Low Explain: provide goods and services to those (see manual for definitions) residing or working in burgeoning area. Other Information Is prior documentation available ⊠Yes $\square$ No □Unknown Type: □HABS Other Survey for this resource? Tarrant County Historic Resources Survey: Fort Worth, Near North Side and West Side, Documentation details

## **Questions?**

Contact Survey Coordinator History Programs Division, Texas Historical Commission 512/463-5853


Westover Hills (1988), Site #177



history@thc.state.tx.us version 3/2013

		TEXAS HISTORICAL COMMISSION	
	H	IISTORIC RESOURCES SURVEY FORM	
PROJECT #	35T	Local ID	41679393
County	TARRANT	City	FORT WORTH
Address	2401 N. Main Street		
<b>SECTION 1</b>			

SECTION 1	
Basic Inventory	
Current Name New Isis Theater	
Historic Name New Isis Theater	
Owner Information:	
Name Larry White Jr.	Status 41679393
Address 200 Bailey Avenue #300	City Fort Worth
State Texas	Zip 76107
Geographic Location: Latitude: 32.788207	Longitude:97.349280
Legal Description (Lot/Block) Lot 1R1/Block 20	
Addition/Subdivision M G Ellis Addition	Year 35T
Property Type: ⊠Building □Structure □Object □Site	□ District
Current Designations:	
⊠NR District (Is property contributing?  ⊠Yes  □No)	
□NHL □NR □RTHL □OTHM □HTC □SAL	□Local □Other35T
Architect: 35T	Builder: B. B. Adams
Construction Date: 1935 ⊠Actual □Estimate	d Source: Tarrant County Historic Resources Survey: Fort
Worth, Near North Side and West Side, Westover Hills (1988)	
Function	
Current Use: ☐ Agriculture ☐ Commerce/trade ☐	□ Defense □ Domestic □ Educational
□Government □Healthcare □Industry/Processing □	□Recreation/Culture □Religious □Social
⊠Vacant □Other: 35T	-
Historic Use: ☐ Agriculture ☐ Commerce/trade ☐	□Defense □Domestic □Educational
□Government □Healthcare □Industry/Processing □	⊠Recreation/Culture □Religious □Social
□Vacant □Other: 35T	
Image Information	
Recorded by: KIP WRIGHT	Date Recorded: AUGUST 2015
Photo Data: ID# 35T To: 35T	Primary Image ID: 35T



#### TEXAS HISTORICAL COMMISSION HISTORIC RESOURCES SURVEY FORM Local ID 41679393 PROJECT# 35T TARRANT City FORT WORTH County 2401 N. Main Street Address **SECTION 2 Architectural Description** General Architectural Description: 2-story 5-bay stuccoed-brick sided, reinforced-concrete movie theater with steppedparapet roof. Façade features a parapet with blue and orange porcelain-enameled metal coping, vertical neon sign, and canopy. Green and yellow tile sheath street-level storefront. Commercial spaces flank lobby entrance. Some 1950s Faux Frontier wood siding remains at street level ☐ Additions, modifications, specify dates: ☐ Relocated, specify date, former location 35T and information of interest: Stylistic Influence(s) □Log traditional ☐Gothic Revival ☐ Pueblo Revival □International □ Shinale ☐ Greek Revival ☐ Romanesque Revival □Tudor Revival ☐ Spanish Colonial ☐ Post-war Modern □Italianate ☐ Folk Victorian □ Neo-Classical □ Prairie Ranch ☐ Second Empire □ Craftsman □ Commercial Style □ Colonial Revival ☐Beaux Arts □Eastlake ☐ Renaissance Revival ☐Mission ⊠Art Deco ☐ No Style ☐ Exotic Revival □Moderne □Other □Queen Anne □Monterey Structural Details **Roof Form** □Gable □Hipped □Gambrel □Shed □Mansard □ Pyramidal Other: 35T **Roof Materials** ☐Wood shingles □Tile ☐ Composition Shingles □Metal □Other: 35T **Wall Materials** ☐Terra Cotta □ Concrete □Brick ⊠ Stucco □Stone ☐Wood shingles Log ☐ Siding: Other 35T □Glass ☐Metal: □Wood Siding □Asbestos □Vinyl ⊠Other: Tile **Windows** □Fixed ⊠Wood Sash ☐Metal Sash □ Casement □Sliding □ Decorative Screenwork Other: 35T **Doors (Primary Entrance)** ☐Single door ☐ Double door ☐With transom ☐With sidelights ⊠Other: Covered Plan □L-plan □T-plan ☐ Modified L-plan $\square$ 2-room □ Open ☐ Center Passage □Bungalow □ Shotgun □Four Square □Irregular ⊠Rectangular □Other35T # of Stories: 2 □None □Partial □Full Basement: Chimneys Specify #0 □Interior □ Exterior ☐ Corbelled Caps □Other: 35T □Brick □Stone □Stucco **PORCHES/CANOPIES** Form: ☐ Shed Roof ☐ Hipped Roof ☐ Gable Roof □Inset ☐Other: 35T Support: ☐Wood posts (plain) □Wood posts (turned) ☐ Masonry pier ☐Box columns □Classical columns ☐ Tapered box supports Suspension cables ☐ Suspension rods □ Spindlework □ Jigsawn trim □Other: 35T Materials: ⊠Metal $\square$ Wood □Fabric □Other35T Ancillary Buildings (specify # and type) Shed 35T Garage 35T Barn 35T Other: 35T Landscape/Site Features ⊠Sidewalks □ Terracing □Drives □Well/cistern □Other: 35T □Gardens □Stone $\square$ Wood □ Concrete □Brick ☐ Other materials: 35T

Landscape Notes: 35T

## **TEXAS HISTORICAL COMMISSION** HISTORIC RESOURCES SURVEY FORM PROJECT# Local ID 41679393 TARRANT City FORT WORTH County Address 2401 N. Main Street **SECTION 3 Historical Information Associated Historical Context:** □Arts ⊠ Commerce □Agriculture □ Communication □ Education □ Exploration □Health ☐ Immigration/Settlement ☐ Planning/Development □Law/Government □Military □ Natural Resources ☐ Religion/Spirituality ☐ Social/Cultural ☐ Science/Technology □Transportation Applicable National Register (NR) Criteria: Associated with events that have made a significant contribution to the broad pattern of our history $\Box B$ Associated with the lives of persons significant in our past Embodies the distinctive characteristics of a type, period or method of construction or represents the work of a master, or possesses high artistic value, or represents a significant and distinguishable entity whose components $\boxtimes C$ lack individual distinctions $\Box D$ Has yielded, or is likely to yield, information important in prehistory of history Areas of Significance: Architecture, Commerce, Entertainment/Recreation Period(s) of Significance: 1935-1962 Level of Significance: □Local **⊠**National □State Integrity: ⊠Location ⊠Design □Materials **⊠Workmanship** High level of integrity despite deterioration Integrity notes: Individually Eliqible? ⊠Yes □No □Undetermined Within Potential NR District? ⊠Yes □No □Undetermined Is Property Contributing? ⊠Yes □No □Undetermined Single-screen movie theater erected to **Priority:** ⊠High □Medium □Low Explain: provide entertainment to those residing or (see manual for definitions) working in developed Stockyards area. Other Information Is prior documentation available ⊠Yes $\square$ No □Unknown Type: □HABS ⊠Survey □Other for this resource? Tarrant County Historic Resources Survey: Fort Worth, Near North Side and West Side,

## **Ouestions?**

Contact Survey Coordinator
History Programs Division, Texas Historical Commission
512/463-5853

Westover Hills (1988), Site #178

history@thc.state.tx.us

**Documentation details** 

version 3/2013



# TEXAS HISTORICAL COMMISSION HISTORIC RESOURCES SURVEY FORM Local ID 04666453 City FORT WORTH

SECTION 1	
Basic Inventory	
Current Name The Dove Lease	
Historic Name Stock Yards Tire Shop	
Owner Information:	
Name Timothy & Emilie Love	Status 35T
Address 2406 N. Main Street	City Fort Worth
State Texas	Zip 76164
Geographic Location: Latitude: 32.788113	Longitude:97.349023
Legal Description (Lot/Block) Lot 11 & 12/Block 217	
Addition/Subdivision Googins Subdivision	Year 35T
Property Type: ⊠Building □Structure □Object □Site	□ District
Current Designations:	
⊠NR District (Is property contributing? □Yes □No)	
□NHL □NR □RTHL □OTHM □HTC □SAL	□Local □Other35T
Architect: 35T	Builder: 35T
Construction Date: 1928 □ Actual ☑ Estimate	d Source: Tarrant County Historic Resources Survey: Fort
Worth, Near North Side and West Side, Westover Hills (1988)	
Function	
Current Use: ☐ Agriculture ☐ Commerce/trade ☐	□Defense □Domestic □Educational
□Government □Healthcare □Industry/Processing □	□Recreation/Culture □Religious □Social
□Vacant □Other: 35T	•
Historic Use: ☐ Agriculture ☐ Commerce/trade ☐	□Defense □Domestic □Educational
□Government □Healthcare □Industry/Processing □	□Recreation/Culture □Religious □Social
□Vacant □Other: 35T	·
Image Information	
Recorded by: KIP WRIGHT	Date Recorded: AUGUST 2015
Photo Data: ID# 35T To: 35T	Primary Image ID: 35T

PROJECT # 35T

County Address TARRANT

2402 N. Main Street



#### **TEXAS HISTORICAL COMMISSION** HISTORIC RESOURCES SURVEY FORM PROJECT# Local ID 04666453 35T TARRANT County City FORT WORTH 2402 N. Main Street Address **SECTION 2 Architectural Description** General Architectural Description: 1-story, 3-bay brick building; parapet has cast-stone coping. Original 3-part storefront with transom lights in first and third bays above large display windows. Brick has been painted. Cloth canopies added. Rebuilt center bay, which was probably a garage door, consists of rustic, wood, board-and-batten, double doors. ☐ Relocated, specify date, former location 35T and information of interest: Stylistic Influence(s) □Log traditional □ Shingle ☐Gothic Revival ☐ Pueblo Revival □International ☐Greek Revival ☐ Romanesque Revival □Tudor Revival ☐ Spanish Colonial ☐ Post-war Modern ☐ Folk Victorian □ Prairie Ranch □Italianate □ Neo-Classical ☐ Second Empire □ Craftsman □ Commercial Style ☐ Colonial Revival ☐Beaux Arts □Eastlake ☐ Renaissance Revival ☐Mission ☐ Art Deco $\square \, Other$ □Queen Anne ☐ Exotic Revival □Monterey □Moderne **Structural Details Roof Form** □Gable □Shed □Hipped □Gambrel □Mansard □ Pyramidal Other: 35T **Roof Materials** □Wood shingles □Tile □Composition Shingles □Metal □Other: 35T **Wall Materials** ⊠Brick □ Stucco □Stone ☐Wood shingles □Loa □Terra Cotta □ Concrete ☐Metal: □Wood Siding ☐ Siding: Other 35T □Glass □Asbestos □Vinyl □Other: 35T Windows ⊠Fixed □ Double Hung ☐Wood Sash ☐ Metal Sash □ Casement □ Sliding □ Decorative Screenwork Other: 35T Doors (Primary Entrance) □ Double door $\square$ With transom ⊠Single door □With sidelights □Other: 35T Plan □L-plan □T-plan ☐ Modified L-plan □2-room □ Open ☐ Center Passage □Bungalow □Shotgun □Irregular ☐ Four Square ⊠Rectangular □Other35T # of Stories: Basement: □None □ Partial □Full Chimneys Specify # 0 □Interior □ Exterior □Brick □Stone □Stucco ☐ Corbelled Caps □Other: 35T **PORCHES/CANOPIES** ☐Flat Roof ☐ Hipped Roof ☐ Gable Roof Form: ☐ Shed Roof □Inset Support: ☐Wood posts (plain) □Wood posts (turned) ☐ Masonry pier ☐ Fabricated metal ☐Box columns ☐Classical columns ☐ Tapered box supports ☐ Suspension cables ☐Suspension rods □ Spindlework □ Jigsawn trim □Other: 35T Materials: ⊠Metal □Wood ⊠Fabric □Other35T Ancillary Buildings (specify # and type) Garage 35T Barn 35T Shed 35T Other: 35T Landscape/Site Features Sidewalks □ Terracing □ Drives □Well/cistern □Gardens □Other: 35T □Other materials: 35T □Stone $\square$ Wood □ Concrete □Brick Landscape Notes: 35T

## **TEXAS HISTORICAL COMMISSION** HISTORIC RESOURCES SURVEY FORM PROJECT# Local ID 04666453 TARRANT City FORT WORTH County 2402 N. Main Street Address **SECTION 3 Historical Information Associated Historical Context:** □Agriculture □Arts ⊠ Commerce □ Communication □ Education □ Exploration □Health ☐ Immigration/Settlement ☐ Planning/Development □Law/Government □Military □ Natural Resources ☐ Religion/Spirituality ☐ Social/Cultural ☐ Science/Technology □Transportation ☐Other: 35T Applicable National Register (NR) Criteria: Associated with events that have made a significant contribution to the broad pattern of our history $\Box B$ Associated with the lives of persons significant in our past Embodies the distinctive characteristics of a type, period or method of construction or represents the work of a master, or possesses high artistic value, or represents a significant and distinguishable entity whose components $\boxtimes C$ lack individual distinctions $\Box D$ Has yielded, or is likely to yield, information important in prehistory of history Areas of Significance: Architecture, Commerce Period(s) of Significance: 1928-1962 Level of Significance: **⊠**National □State □Local Integrity: ⊠Location ⊠Design **⊠**Materials **⊠Workmanship** □ Setting High level of integrity Integrity notes: Individually Eliqible? ⊠Yes □No □Undetermined Within Potential NR District? ⊠Yes □No □Undetermined Is Property Contributing? ⊠Yes □No □Undetermined Excellent example of small commercial Priority: building erected near Stockyards to $\boxtimes$ High □Medium Low Explain: (see manual for definitions) provide goods and services to those residing or working in burgeoning area. **Other Information** Is prior documentation available □HABS ⊠Yes □No □Unknown Type: ⊠Survey □ Other for this resource? Historic Resources Survey: Fort Worth, Near North Side and West Side, Westover Hills (1988),

# **Questions?**

Documentation details

Contact Survey Coordinator History Programs Division, Texas Historical Commission 512/463-5853 history@thc.state.tx.us version 3/2013

Site #179



			TEXAS HISTORI		лміс	NOIS			
PROJECT#	35T		HISTORIC RESOU	RCES SU	UKV.	EY FORM Local	ID 01078259		
County	TARRA	ANT					City FORT WC		
Address	2404 N	I. Main Street							
SECTION 1									
Basic Inven	torv								
Current Nam		The Loneson	ne Dove Bistro						
Historic Nam			mmercial Building						
Owner Inforn	nation		<u> </u>						
		ard Properties, Ir		Statu		35T			
		alley View Drive		City		Fort Worth			
State T <b>Geographic</b>	exas	tion: Latitude	: 32.788221	Zip		76116 Longitude:	-97.3490	007	
Legal Descri			ot 10 & 11/Block 217			Longitude.	-97.5490	007	
Addition/Sub		·					Year	35T	
			ucture □Object □Site	□Dist	rict				
Current Des	ignati	ons:	•						
⊠NR Distric	t (Is p	property contribu	ıting? ⊠Yes □No)						
□NHL □I	NR	□RTHL □O	THM □HTC □SAL	□Loc	cal	□Other35T	-		
Architect: 3	5T			Builde	er: 3	5T			
Constructio			□Actual ⊠Estima		urce	: Tarrant Co	unty Historic	Resources Surve	ey: Fort
	North	Side and West	Side, Westover Hills (1988)	)					
Function									
Current Use		□Agriculture	⊠Commerce/trade	□Defe			□Domestic		onal
□Governme		□Healthcare	☐ Industry/Processing	⊔Recr	eatio	on/Culture	□Religious	□Social	
□Vacant		Other: 35T							
Historic Use		□Agriculture	⊠Commerce/trade	□Defe		(Olt	□ Domestic	□Educati	onal
□Governme		☐ Healthcare	☐ Industry/Processing	⊔Reci	reatio	on/Culture	□Religious	□Social	
□Vacant		□Other: 35T							
Image Inforu Recorded by		P WRIGHT			Data	Pacardad: A	UGUST 201	<u> </u>	
Photo Data:		# 35T	To: 35T			ary Image ID		<u> </u>	
r noto Data.	10.	7 00 1	10.001		11111	ary image ib	. 001		
				per charge of		THE REAL PROPERTY.			



#### **TEXAS HISTORICAL COMMISSION** HISTORIC RESOURCES SURVEY FORM PROJECT# Local ID 01078259 35T TARRANT County City FORT WORTH 2404 N. Main Street Address **SECTION 2 Architectural Description** General Architectural Description: 1-story, 2-bay brick building with flat, parapet roof; brick cornice with dentils, and caststone trim. Original 4-light transom lights over display windows. The building's two storefronts have been renovated recently with fixed, muntined windows, Faux Frontier wood board-and-batten doors and cloth canopies. ☐ Relocated, specify date, former location 35T and information of interest: Stylistic Influence(s) □Log traditional □ Shingle ☐Gothic Revival ☐ Pueblo Revival □International ☐Greek Revival ☐ Romanesque Revival □Tudor Revival ☐ Spanish Colonial ☐ Post-war Modern □Italianate ☐ Folk Victorian ☐ Neo-Classical □ Prairie Ranch ☐ Second Empire ☐Beaux Arts □ Craftsman ☐ Colonial Revival □Eastlake ☐ Renaissance Revival ☐Mission ☐ Art Deco ☐ No Style $\square$ Other □Queen Anne ☐ Exotic Revival □Monterey □Moderne **Structural Details Roof Form** □Gable □Shed □Hipped □Gambrel □Mansard □ Pyramidal Other: 35T **Roof Materials** □Wood shingles □Tile □Composition Shingles □Metal □Other: 35T **Wall Materials** ⊠Brick □ Stucco □Stone ☐Wood shingles □Loa □Terra Cotta □ Concrete ☐Metal: □Wood Siding ☐ Siding: Other 35T □Glass □Asbestos □Vinyl □Other: 35T Windows ⊠Fixed □ Double Hung ⊠Wood Sash ☐Metal Sash □ Casement □ Sliding □ Decorative Screenwork Other: 35T **Doors (Primary Entrance)** ☐ Double door ⊠Single door ☐With transom □With sidelights □Other: 35T Plan □L-plan □T-plan ☐ Modified L-plan □2-room □ Open ☐ Center Passage □Bungalow □Shotgun □Irregular ☐ Four Square ⊠Rectangular □Other35T # of Stories: Basement: □None □ Partial □Full Chimneys Specify # 0 □Interior □ Exterior □Other: 35T □Brick □Stone □Stucco ☐ Corbelled Caps **PORCHES/CANOPIES** ☐Flat Roof ☐ Hipped Roof ☐ Gable Roof Form: ☐ Shed Roof □Inset Support: ☐Wood posts (plain) □Wood posts (turned) ☐ Masonry pier ☐ Fabricated metal ☐Box columns ☐Classical columns ☐ Tapered box supports ☐ Suspension cables ☐Suspension rods □ Spindlework □ Jigsawn trim □Other: 35T Materials: ⊠Metal □Wood ⊠Fabric □Other35T Ancillary Buildings (specify # and type) Garage 35T Barn 35T Shed 35T Other: 35T Landscape/Site Features Sidewalks □ Terracing □Drives □Well/cistern □Gardens □Other: 35T □Other materials: 35T □Stone $\square$ Wood □ Concrete □Brick Landscape Notes: 35T

## **TEXAS HISTORICAL COMMISSION** HISTORIC RESOURCES SURVEY FORM PROJECT# Local ID 01078259 TARRANT City FORT WORTH County 2404 N. Main Street Address **SECTION 3 Historical Information Associated Historical Context:** □Agriculture □Arts ⊠ Commerce □ Communication □ Education □ Exploration □Health ☐ Immigration/Settlement ☐ Planning/Development □Law/Government □Military □ Natural Resources ☐ Religion/Spirituality ☐ Social/Cultural ☐ Science/Technology □Transportation ☐Other: 35T Applicable National Register (NR) Criteria: Associated with events that have made a significant contribution to the broad pattern of our history $\Box B$ Associated with the lives of persons significant in our past Embodies the distinctive characteristics of a type, period or method of construction or represents the work of a master, or possesses high artistic value, or represents a significant and distinguishable entity whose components $\boxtimes C$ lack individual distinctions $\Box D$ Has yielded, or is likely to yield, information important in prehistory of history Areas of Significance: Architecture, Commerce Period(s) of Significance: 1921-1962 Level of Significance: **⊠**National □State □Local Integrity: ⊠Location ⊠Design **⊠**Materials **⊠Workmanship** □ Setting High level of integrity Integrity notes: Individually Eliqible? ⊠Yes □No □Undetermined Within Potential NR District? ⊠Yes □No □Undetermined Is Property Contributing? ⊠Yes □No □Undetermined Excellent example of small commercial Priority: building erected near Stockyards to $\boxtimes$ High □Medium Low Explain: (see manual for definitions) provide goods and services to those residing or working in burgeoning area. Other Information Is prior documentation available ⊠Yes □No □Unknown Type: □HABS ⊠Survey □ Other for this resource? Tarrant County Historic Resources Survey: Fort Worth, Near North Side and West Side,

# **Questions?**

Documentation details

Contact Survey Coordinator History Programs Division, Texas Historical Commission 512/463-5853 history@thc.state.tx.us version 3/2013

Westover Hills (1988), Site #180



1	
ı	
F	
١	
ľ	
Δ	
۲	
ς	
ı	
H	
II	
Ç	
3	
Т	
r	
١	
Ę	
9	
ľ	
٥	
7	
Δ	
I	
۲	
ĭ	
۲	
1	
١.	
Λ	
١	
u	
II	
L	
3	
ς	
I	
ſ	
N	
١	
П	

## HISTORIC RESOURCES SURVEY FORM

PROJECT#	35T	Local ID	41679407
County	TARRANT	City	FORT WORTH
Address	2405 N. Main Street		

SECTION 1	
Basic Inventory	
Current Name Lazy J Ranch Wear	
Historic Name 35T	
Owner Information:	
Name 2405 North Main LLC	Status
Address 202 Douglas Avenue	City Woodway
State Texas	Zip 76712
Geographic Location: Latitude: 32.788354	Longitude:97.349279
Legal Description (Lot/Block) Lot 1R2/Block 20	
Addition/Subdivision M G Ellis Addition	Year 35T
Property Type: ⊠Building □Structure □Object □Site □	□District
Current Designations:	
⊠NR District (Is property contributing? □Yes ⊠No)	
□NHL □NR □RTHL □OTHM □HTC □SAL	□Local □Other35T
Architect: 35T	Builder: 35T
Construction Date: 1916 ⊠Actual □Estimated	d Tarrant County Tax Records
Function	
Current Use: ☐ Agriculture ☐ Commerce/trade ☐	□Defense □Domestic □Educational
□Government □Healthcare □Industry/Processing □	□Recreation/Culture □Religious □Social
□Vacant □Other: 35T	·
Historic Use: ☐ Agriculture ☐ Commerce/trade ☐	□Defense □Domestic □Educational
□Government □Healthcare □Industry/Processing □	□Recreation/Culture □Religious □Social
□Vacant □Other: 35T	
Image Information	
Recorded by: KIP WRIGHT	Date Recorded: AUGUST 2015
Photo Data: ID# 35T To: 35T	Primary Image ID: 35T



#### TEXAS HISTORICAL COMMISSION HISTORIC RESOURCES SURVEY FORM PROJECT# 35T Local ID 41679407 County TARRANT City FORT WORTH Address 2405 N. Main Street **SECTION 2 Architectural Description** General Architectural Description: 1-story 3-bay brick building. Top half has been stuccoed. Large display windows and inset doorway with awning. Neon sign with "Lazy J" in center of facade. Original brick work is evident on rear of building. including filled-in segmental arch windows. Historic façade has either been removed or covered. Historic material visible in rear of building. □ Relocated, specify date, former location 35T and information of interest: Stylistic Influence(s) □Log traditional ☐Gothic Revival ☐ Pueblo Revival □International □ Shingle ☐Greek Revival ☐ Romanesque Revival □Tudor Revival ☐ Spanish Colonial ☐ Post-war Modern □Italianate ☐ Folk Victorian □ Neo-Classical □Prairie □Ranch ☐ Second Empire □ Colonial Revival ☐Beaux Arts □ Craftsman □ Commercial Style □Eastlake ☐ Renaissance Revival ☐Mission ☐ Art Deco □Queen Anne ☐ Exotic Revival □Monterey □Moderne □Other Structural Details **Roof Form** □Gable □Hipped □Gambrel □Shed □Mansard □Pyramidal Other: 35T **Roof Materials** □Composition Shingles □Other: 35T ☐Wood shingles □Tile □Metal **Wall Materials** ⊠Brick ⊠Stucco □Stone ☐Wood shingles □Log □Terra Cotta □ Concrete ☐ Siding: Other 35T ☐Metal: ⊠Wood Siding □Glass □Asbestos □Vinyl □Other: 35T Windows ⊠Fixed ☐ Double Hung □Wood Sash □ Casement □Slidina ☐ Decorative Screenwork Other: 35T **Doors (Primary Entrance)** ☐Single door ⊠ Double door □With transom ☐With sidelights □Other: 35T Plan □L-plan □T-plan ☐ Modified L-plan $\square$ 2-room □ Open ☐ Center Passage □ Bungalow □ Shotgun □Irregular ☐ Four Square ⊠ Rectangular □Other35T # of Stories: Basement: □None □Partial □Full Chimneys Specify # 0 □Interior □ Exterior □Brick □Stone □Stucco ☐ Corbelled Caps □Other: 35T **PORCHES/CANOPIES** ☐Shed Roof ☐Flat Roof ☐ Hipped Roof ☐Gable Roof Form: ⊠Inset Other: Awning □Wood posts (turned) Support: ☐Wood posts (plain) ☐ Masonry pier ☐ Fabricated metal ☐Box columns ☐Classical columns ☐ Tapered box supports ☐ Suspension cables □ Jigsawn trim □Other: 35T ☐Suspension rods ☐ Spindlework ⊠Metal $\boxtimes \mathsf{Wood}$ □Other35T Materials: ⊠Fabric Ancillary Buildings (specify # and type) Garage 35T Barn 35T Shed 35T Other: 35T Landscape/Site Features

□Well/cistern

Brick

□Gardens

□Other materials: 35T

□Other: 35T

⊠Sidewalks

Landscape Notes: 35T

□Stone

□Terracing

 $\square$ Wood

□Drives

□ Concrete

### **TEXAS HISTORICAL COMMISSION** HISTORIC RESOURCES SURVEY FORM Local ID PROJECT# 41679407 TARRANT County FORT WORTH City 2405 N. Main Street Address **SECTION 3 Historical Information Associated Historical Context:** □Agriculture □Arts **⊠**Commerce ☐ Immigration/Settlement □ Communication □ Education □ Exploration □Health □Law/Government □Military □ Natural Resources ☐ Planning/Development ☐ Religion/Spirituality ☐ Social/Cultural □Transportation □Other: 35T ☐ Science/Technology Applicable National Register (NR) Criteria: $\boxtimes \mathsf{A}$ Associated with events that have made a significant contribution to the broad pattern of our history $\Box B$ Associated with the lives of persons significant in our past Embodies the distinctive characteristics of a type, period or method of construction or represents the work of a $\boxtimes C$ master, or possesses high artistic value, or represents a significant and distinguishable entity whose components lack individual distinctions Has yielded, or is likely to yield, information important in prehistory of history $\Box D$ Areas of Significance: Architecture, Commerce Period(s) of Significance: 1916-1962 Level of Significance: □State □Local Integrity: ⊠Location □ Design □ Materials □Workmanship Setting □ Feeling □ Association Integrity notes: Very low integrity due to non-historic alterations Individually Eligible? □Yes $\boxtimes No$ □Undetermined Within Potential NR District? ⊠Yes □No □Undetermined Is Property Contributing? □Yes $\boxtimes No$ □Undetermined **Priority:** Severely-altered historic commercial □High □Medium ⊠Low Explain: (see manual for definitions) building. Other Information Is prior documentation available □Yes $\boxtimes No$ □Unknown Type: □HABS □Other □ Survey for this resource?

## **Questions?**

Contact Survey Coordinator History Programs Division, Texas Historical Commission 512/463-5853

35T

history@thc.state.tx.us

Documentation details

version 3/2013



1	
ı	
Н	
X	
Δ	
ς	
Н	
ıs	
T(	
JΕ	
1	
$^{\circ}$	
Δ	
CI	
ገ	
M	
I٨	
Ш	
S	
S	
Ю	
М	

HISTORIC	RESOURCES	CHRVEV	FORM

HISTORIC RESOURCES SURVET FORM					
PROJECT #	35T	Local ID	01078240		
County	TARRANT	City	FORT WORTH		
Address	2408-2414 N. Main Street				

SECTION 1					
Basic Inventory					
Current Name 35T					
Historic Name Stockyards Lodge No. 1244					
Owner Information:					
Name Stockyards Lodge	Status 35T				
Address 2101 Indian Creek Drive	City Fort Worth				
State Texas	Zip 76107				
Geographic Location: Latitude: 32.788386	Longitude:97.349004				
Legal Description (Lot/Block) Lot 7, 8, 9/Block 217					
Addition/Subdivision Googins Subdivision	Year 35T				
Property Type: ⊠Building □Structure □Object □Site	□ District				
Current Designations:					
⊠NR District (Is property contributing?  ⊠Yes □No)					
□NHL □NR □RTHL □OTHM □HTC □SAL	□Local □Other35T				
Architect: 35T	Builder: 35T				
Construction Date: 1910 □Actual ⊠Estima	ated Source: Tarrant County Historic Resources Survey: Fort				
Worth, Near North Side and West Side, Westover Hills (1988	3)				
Function					
Current Use: ☐ Agriculture ☐ Commerce/trade	□ Defense □ Domestic □ Educational				
☐Government ☐Healthcare ☐Industry/Processing	□Recreation/Culture □Religious □Social				
⊠Vacant □Other: 35T	•				
Historic Use: □ Agriculture □ Commerce/trade	□Defense □Domestic □Educational				
☐Government ☐Healthcare ☐Industry/Processing	□Recreation/Culture □Religious ⊠Social				
□Vacant □Other: 35T					
Image Information					
Recorded by: KIP WRIGHT	Date Recorded: AUGUST 2015				
Photo Data: ID# 35T To: 35T	Primary Image ID: 35T				



#### **TEXAS HISTORICAL COMMISSION** HISTORIC RESOURCES SURVEY FORM PROJECT# Local ID 01078240 35T TARRANT City FORT WORTH County 2408-2414 N. Main Street Address **SECTION 2 Architectural Description** General Architectural Description: 2-story, 5-bay brick building with Mission-style parapet. End bays have entranceways below round-arch transoms. Served as Masonic hall until 1927-1935. Facade remodeled ca. 1927 to incorporate three cast-stone Masonic medallions? Three, large first-floor bays enclosed with board-and-batten siding prior to 1988 ☐ Relocated, specify date, former location and information of interest: Stylistic Influence(s) □Log traditional □ Shingle ☐Gothic Revival ☐ Pueblo Revival □International ☐Greek Revival ☐Romanesque Revival ☐Tudor Revival ☐ Spanish Colonial ☐ Post-war Modern ☐ Folk Victorian □ Prairie □Italianate □ Neo-Classical Ranch ☐ Second Empire □Colonial Revival ☐Beaux Arts □ Craftsman ☐ Commercial Style $\square$ No Style ☐ Art Deco □Eastlake ☐ Renaissance Revival **⊠** Mission □Queen Anne ☐ Exotic Revival □Monterey □Moderne □Other **Structural Details Roof Form** □Gable □Hipped □Gambrel □Shed ☐ Flat w/ parapet □Mansard □ Pyramidal Other: No roof **Roof Materials** ☐Wood shingles □Tile □Composition Shingles □Metal □Other: 35T **Wall Materials** ⊠Brick ☐Wood shingles ☐Terra Cotta □Stucco □Stone □Log □ Concrete ☐Metal: ☐Wood Siding ☐ Siding: Other 35T □Glass □Asbestos □VinvI □Other: 35T Windows □Fixed ☐Wood Sash □ Double Hung ☐ Metal Sash □ Casement □ Sliding □ Decorative Screenwork Other: Windows covered with boards **Doors (Primary Entrance)** □ Double door ⊠Single door ☐With transom ☐With sidelights □Other: 35T Plan □L-plan □T-plan ☐ Modified L-plan $\square$ 2-room ☐ Center Passage □Shotgun □ Open □Bungalow ☐Four Square □Irregular ⊠Rectangular □Other35T # of Stories: □None □Partial □Full 2 Basement: Chimneys Specify # 0 □Interior □ Exterior □Brick □Stone □Stucco ☐ Corbelled Caps □Other: 35T **PORCHES/CANOPIES** ☐Flat Roof ☐ Hipped Roof ☐Gable Roof ⊠Other: None Form: ☐ Shed Roof □Inset □Wood posts (plain) Support: □Wood posts (turned) ☐ Masonry pier ☐ Fabricated metal ☐Box columns ☐Classical columns ☐ Tapered box supports ☐ Suspension cables ☐Suspension rods □Spindlework □Jigsawn trim ⊠Other: N/A Materials: □Metal $\square$ Wood □Fabric ⊠Other N/A **Ancillary Buildings (specify # and type)** Garage 35T Barn 35T Shed 35T Other: Landscape/Site Features **⊠**Sidewalks □ Terracing □Drives □Well/cistern □Gardens □Other: 35T □Stone $\square$ Wood □ Concrete □Brick □Other materials: 35T

Landscape Notes: 35T

## **TEXAS HISTORICAL COMMISSION** HISTORIC RESOURCES SURVEY FORM PROJECT# Local ID 01078240 TARRANT City FORT WORTH County 2408-2414 N. Main Street Address **SECTION 3 Historical Information Associated Historical Context:** □Agriculture □Arts ⊠ Commerce □ Communication □ Education □ Exploration □Health ☐ Immigration/Settlement ☐ Planning/Development □Law/Government □Military □ Natural Resources ☐ Religion/Spirituality Social/Cultural □Other: 35T ☐ Science/Technology □Transportation Applicable National Register (NR) Criteria: Associated with events that have made a significant contribution to the broad pattern of our history □В Associated with the lives of persons significant in our past Embodies the distinctive characteristics of a type, period or method of construction or represents the work of a $\boxtimes C$ master, or possesses high artistic value, or represents a significant and distinguishable entity whose components lack individual distinctions $\Box D$ Has yielded, or is likely to yield, information important in prehistory of history Areas of Significance: Architectural, Commerce, Social History Period(s) of Significance: 1910-1962 Level of Significance: ⊠National □State □Local ⊠Location Integrity: □ Design □Materials **⊠Workmanship** Setting Interior is gutted, no roof, front and side walls intact. Low integrity Integrity notes: Individually Eliqible? □Yes $\boxtimes No$ □Undetermined Within Potential NR District? ⊠Yes $\square$ No □Undetermined Is Property Contributing? ⊠Yes □No □Undetermined Low integrity, but located near core of historic district. Front and side facades Priority: $\boxtimes$ High □Medium Low Explain: (see manual for definitions) are intact. Potential to be landmark building. Other Information Is prior documentation available □HABS ⊠Yes □No □Unknown Type: ⊠Survey □ Other for this resource? Tarrant County Historic Resources Survey: Fort Worth, Near North Side and West Side,

## **Ouestions?**

Documentation details

Contact Survey Coordinator History Programs Division, Texas Historical Commission 512/463-5853 history@thc.state.tx.us

Westover Hills (1988), Site #181

version 3/2013



		TEXAS HISTOR	ICAL COMMISS	SION		
		HISTORIC RESOU	RCES SURVE	EV FORM		
PROJECT#	35T	HISTORIC RESOC.	RCLSSCRVI	Local I	D 00829218	
County	TARRANT			Ci		Н
Address _	2409 N. Main Street					
SECTION 1						
Basic Inven	tory					
Current Nam		Saloon				
Historic Nam						
Owner Inforn	nation:					
	J Hester and Joe B	Johnson	Status			
	10 Main Street		,	ort Worth		
	exas		Zip 7	76102		
Geographic				Longitude:	-97.349275	)
		_ot 3/Block 20				
Addition/Sub					Year	35T
	<b>pe:</b> □Building □S	tructure □Object □Site	□District			
Current Des						
⊠NR District	(Is property contrib	outing? □Yes ⊠No)				
	NR □RTHL □	OTHM □HTC □SAL		□Other35T		
Architect: 3	5T		Builder: 35	Τ		
Constructio	n Date: 1916	□Actual □Estima	ted Source:	Tarrant Cou	nty Tax Record	ds
Function						
Current Use	: □ Agriculture	⊠ Commerce/trade	□Defense		□Domestic	□ Educational
□Governme	nt □Healthcare	□Industry/Processing	□Recreatio	n/Culture	□Religious	□Social
□Vacant	□Other: 35T					
Historic Use	:   Agriculture	⊠Commerce/trade	□Defense		□Domestic	□Educational
□Governme	J	☐ Industry/Processing	□Recreatio	n/Culture	□Religious	□Social
□Vacant	□Other: 35T			.,		
Image Inform						
Recorded by			Date I	Recorded: Al	JGUST 2015	
Photo Data:	ID# 35T	To: 35T		ry Image ID:		
				100	==\	
				/AMAN	-	
			A THE RESIDENCE OF THE PARTY OF	Constitution of the second	-	
		THE RESERVE THE PROPERTY SHOWING		Guntal.		
		表面 医一位原 化二二			- 4	
					-	
		SALOON	STOCKYARD SA	LOON		
		FIGHT WITH PHIL  SEMENT FOR PHILLIP  COMBOY UP  COMBOY UP	FIGHT WITH PHIL BENEFIT FOR PHILLIP SUMDAY AND 2	ALLEY		
		COMBOA IND	COWBOY UP			
			1			

#### **TEXAS HISTORICAL COMMISSION** HISTORIC RESOURCES SURVEY FORM PROJECT# Local ID 00829218 35T TARRANT County City FORT WORTH 2409 N. Main Street Address **SECTION 2 Architectural Description** General Architectural Description: 1-story 3-bay brick building. Center of façade has marquee and neon sign, the latter of which portrays a sleeping person wearing a sombrero. Top half of facade is stuccoed; bottom half has received Faux Frontier treatment with weathered wood siding, shed porch with wood shingles, and ☐ Additions, modifications, specify dates: swinging saloon doors. ☐ Relocated, specify date, former location 35T and information of interest: Stylistic Influence(s) □Log traditional □ Shingle ☐Gothic Revival ☐ Pueblo Revival □International ☐Greek Revival ☐ Romanesque Revival □Tudor Revival ☐ Spanish Colonial ☐ Post-war Modern □Italianate ☐ Folk Victorian ☐ Neo-Classical □ Prairie □Ranch ☐ Second Empire ☐Beaux Arts □ Craftsman □Commercial Style ☐ Colonial Revival □Eastlake ☐ Renaissance Revival ☐Mission ☐ Art Deco $\square$ Other □Queen Anne ☐ Exotic Revival □Monterey □Moderne **Structural Details Roof Form** □Gable □Shed □Hipped □Gambrel □Mansard □ Pyramidal Other: 35T **Roof Materials** ☐Wood shingles □Tile □ Composition Shingles □Metal □Other: 35T **Wall Materials** ⊠Brick ⊠Stucco □Stone ☐Wood shingles □Loa □Terra Cotta □ Concrete ☐Metal: ☐ Siding: Other 35T □Glass □Asbestos □Vinyl □Other: 35T Windows ⊠Fixed □ Double Hung ☐Wood Sash ⊠Metal Sash □ Casement □ Sliding □ Decorative Screenwork Other: 35T **Doors (Primary Entrance)** ☐ Double door $\square$ With transom ⊠Single door ☐With sidelights Plan □L-plan □T-plan ☐ Modified L-plan □2-room □ Open ☐ Center Passage □Bungalow □Shotgun □Irregular ☐ Four Square ⊠Rectangular □Other35T # of Stories: Basement: □None □ Partial □Full Chimneys Specify # 0 □Interior □ Exterior □Other: 35T □Brick □Stone □Stucco ☐ Corbelled Caps **PORCHES/CANOPIES** ☐Flat Roof ☐ Hipped Roof ☐ Gable Roof Form: □Inset ☐Other: 35T Support: ⊠Wood posts (plain) □Wood posts (turned) ☐ Masonry pier ☐ Fabricated metal ☐Box columns ☐Classical columns ☐ Tapered box supports ☐ Suspension cables ☐Suspension rods □ Spindlework □ Jigsawn trim □Other: 35T Materials: □Metal $\boxtimes$ Wood □Fabric □Other35T Ancillary Buildings (specify # and type) Garage 35T Barn 35T Shed 35T Other: 35T Landscape/Site Features Sidewalks □ Terracing □ Drives □Well/cistern □Gardens □Other: 35T □Other materials: 35T □Stone $\square$ Wood □ Concrete □Brick Landscape Notes: 35T

## **TEXAS HISTORICAL COMMISSION** HISTORIC RESOURCES SURVEY FORM PROJECT# Local ID 00829218 TARRANT City FORT WORTH County 2409 N. Main Street Address **SECTION 3 Historical Information Associated Historical Context:** □Agriculture □Arts □ Communication □ Education □ Exploration □Health ☐ Immigration/Settlement ☐ Planning/Development □Law/Government □Military □ Natural Resources ☐ Religion/Spirituality ☐ Social/Cultural ☐ Science/Technology □Transportation ☐Other: 35T Applicable National Register (NR) Criteria: Associated with events that have made a significant contribution to the broad pattern of our history $\Box B$ Associated with the lives of persons significant in our past Embodies the distinctive characteristics of a type, period or method of construction or represents the work of a master, or possesses high artistic value, or represents a significant and distinguishable entity whose components $\boxtimes C$ lack individual distinctions Has yielded, or is likely to yield, information important in prehistory of history $\Box D$ Areas of Significance: Architecture, Commerce Period(s) of Significance: 1916-1962 Level of Significance: □Local **⊠**National □State Integrity: ⊠Location □ Design □ Materials □ Workmanship Setting □ Association □ Feeling Integrity notes: Low integrity Individually Eliqible? □Yes $\boxtimes No$ □Undetermined Within Potential NR District? ⊠Yes □No □Undetermined Is Property Contributing? □Yes $\boxtimes No$ □Undetermined Priority: Severely-altered historic commercial $\square$ Medium $\boxtimes Low$ Explain: □High (see manual for definitions) building. Other Information Is prior documentation available □Other □Yes $\boxtimes No$ □Unknown Type: □HABS □Survey for this resource? 35T

# **Questions?**

Contact Survey Coordinator History Programs Division, Texas Historical Commission 512/463-5853

history@thc.state.tx.us

Documentation details

version 3/2013



TEXAS HISTORICAL COMMISSION								
HISTORIC RESOURCES SURVEY FORM								
PROJECT#	35T					Local ID	00829226	
County	TARRANT					City	FORT WORTH	
Address	2411 N. Mair	n Street						
SECTION 1								
<b>Basic Inver</b>	ntory							
Current Nan	ne Pl	R's Saloon			•			
Historic Nan	me 35	5T						

SECTION 1					
Basic Inventory					
Current Name PR's Saloon					
Historic Name 35T					
Owner Information:					
Name Alberts Texas Properties LLC					
Address 20747 Lowena Court			Saratoga		
State California		Zip	95070		
<del>-</del> -	32.788553		_ Longitude:	-97.34925	4
	B/Block 20				
Addition/Subdivision M G Ellis Addi	ition			Year	35T
Property Type: ⊠Building □Struct	ture □Object □Site	□District			
Current Designations:					
⊠NR District (Is property contributing)	g? ⊠Yes □No)				
□NHL □NR □RTHL □OTH	IM □HTC □SAL	□Local	☐Other35T		
Architect: 35T		Builder:	35T		
Construction Date: 1914	⊠Actual □Estimat	ed Sourc	e: Tarrant Co	unty Tax Recor	ds ds
Function					
Current Use: ☐ Agriculture ☐	⊠Commerce/trade	□Defense	9	□Domestic	□Educational
□Government □Healthcare □	☐Industry/Processing	□Recreat	ion/Culture	□Religious	□Social
□Vacant □Other: 35T	,			-	
Historic Use: ☐ Agriculture ☐	⊠Commerce/trade	□Defense	Э	□Domestic	□Educational
□Government □Healthcare □	☐Industry/Processing	□Recreat	ion/Culture	□Religious	□Social
□Vacant □Other: 35T				_	
Image Information					
Recorded by: KIP WRIGHT		Dat	e Recorded: A	UGUST 2015	
Photo Data: ID# 35T	To: 35T	Prin	nary Image ID:	: 35T	



#### **TEXAS HISTORICAL COMMISSION** HISTORIC RESOURCES SURVEY FORM PROJECT# Local ID 00829226 35T TARRANT County City FORT WORTH 2411 N. Main Street Address **SECTION 2 Architectural Description** General Architectural Description: 2-story, 5-bay brown brick building with corbelled frieze course, ornate brick window surrounds with flat arches, pressed-metal cornice, and cast-stone cartouche on center of parapet roof. Street level retains diamond-muntined transom lights. Street-level storefront has been remodeled with windows and wood panels, ☐ Additions, modifications, specify dates: pre-1988. □ Relocated, specify date, former location 35T and information of interest: Stylistic Influence(s) □Log traditional □ Shingle ☐Gothic Revival ☐ Pueblo Revival □International ☐Greek Revival ☐ Romanesque Revival ☐Tudor Revival ☐ Spanish Colonial ☐ Post-war Modern □Italianate ☐ Folk Victorian ☐ Neo-Classical □ Prairie □Ranch ☐ Second Empire ☐Beaux Arts □ Craftsman ☐ Colonial Revival □Eastlake ☐ Renaissance Revival ☐Mission ☐ Art Deco ☐ No Style $\square \, Other$ □Queen Anne ☐ Exotic Revival □Monterey □Moderne **Structural Details Roof Form** □Gable □Shed □Hipped □Gambrel □Mansard □ Pyramidal Other: 35T **Roof Materials** ☐Wood shingles □Tile □ Composition Shingles □Metal □Other: 35T **Wall Materials** ⊠Brick □Stucco □Stone ☐Wood shingles □Loa □Terra Cotta □ Concrete ☐Metal: ☐ Siding: Other 35T □Glass □Asbestos □Vinyl □Other: 35T Windows □Fixed ⊠Wood Sash ☐ Metal Sash □ Casement □ Sliding □ Decorative Screenwork Other: 35T **Doors (Primary Entrance)** ⊠ Double door ⊠With transom Single door ☐With sidelights Plan □L-plan □T-plan ☐ Modified L-plan □2-room □ Open ☐ Center Passage □Bungalow □Shotgun □Irregular ☐ Four Square ⊠Rectangular □Other35T # of Stories: Basement: □None □ Partial □Full Chimneys Specify # 0 □Interior □ Exterior □Other: 35T □Brick □Stone □Stucco ☐ Corbelled Caps **PORCHES/CANOPIES** ☐ Hipped Roof ☐ Gable Roof Form: ☐ Shed Roof □Inset ☐Other: 35T Support: ☐Wood posts (plain) □Wood posts (turned) ☐ Masonry pier ☐ Fabricated metal ☐Box columns ☐Classical columns ☐ Tapered box supports ☐ Suspension cables Suspension rods □ Spindlework □ Jigsawn trim □Other: 35T Materials: ⊠Metal $\boxtimes$ Wood □Fabric □Other35T Ancillary Buildings (specify # and type) Garage 35T Barn 35T Shed 35T Other: 35T Landscape/Site Features ⊠ Sidewalks □ Terracing □Drives □Well/cistern □Gardens □Other: 35T □Other materials: 35T □Stone $\square$ Wood □ Concrete □Brick Landscape Notes: 35T

## **TEXAS HISTORICAL COMMISSION** HISTORIC RESOURCES SURVEY FORM PROJECT# Local ID 00829226 TARRANT City FORT WORTH County Address 2411 N. Main Street **SECTION 3 Historical Information Associated Historical Context:** □Agriculture □Arts ⊠ Commerce □ Communication □ Education □ Exploration □Health ☐ Immigration/Settlement ☐ Planning/Development □Law/Government □Military □ Natural Resources ☐ Religion/Spirituality ☐ Social/Cultural ☐ Science/Technology □Transportation ☐Other: 35T Applicable National Register (NR) Criteria: Associated with events that have made a significant contribution to the broad pattern of our history $\Box B$ Associated with the lives of persons significant in our past Embodies the distinctive characteristics of a type, period or method of construction or represents the work of a master, or possesses high artistic value, or represents a significant and distinguishable entity whose components $\boxtimes C$ lack individual distinctions $\Box D$ Has yielded, or is likely to yield, information important in prehistory of history Areas of Significance: Architecture, Commerce 35T Period(s) of Significance: 1914-1962 Level of Significance: **⊠**National □State □Local Integrity: ⊠Location ⊠Design **⊠**Materials **⊠Workmanship Excellent integrity** Integrity notes: Individually Eliqible? ⊠Yes □No □Undetermined Within Potential NR District? ⊠Yes □No □Undetermined Is Property Contributing? ⊠Yes □No □Undetermined Excellent example of early building Priority: erected in Stockyards commercial district $\boxtimes$ High □Medium Low Explain: (see manual for definitions) to provide goods and services to those residing or working in burgeoning area. Other Information Is prior documentation available ⊠Yes □No □Unknown Type: □HABS ⊠Survey □ Other for this resource? Tarrant County Historic Resources Survey: Fort Worth, Near North Side and West Side,

## **Questions?**

Documentation details

Contact Survey Coordinator History Programs Division, Texas Historical Commission 512/463-5853

Westover Hills (1988), Site #182




history@thc.state.tx.us version 3/2013

Г	
H	
э	
X	
Λ	
۲	
ς.	
H	
Ш	
9	
ı	
(	
)	
ŀ	
1	
ľ	
н	
Δ	
П	
c	
C	
)]	
۷	
И	
V	
1	
S	
ĸ	
ч	
ľ	
0	
Ν	
ı	
ı.	

# HISTORIC RESOURCES SURVEY FORM

PROJECT#	35T	Local ID	00892963
County	TARRANT	City	FORT WORTH
Address	2453 N. Main Street		

SECTION 1					
Basic Inventory					
Current Name Leddy Boots and Saddles					
Historic Name O'Keefe-Long Commercial Building					
Owner Information:					
Name Franklin-Leddy Corp.	Status 35T				
Address 2455 M. Main Street	City Fort Worth				
State Texas	Zip 76164				
Geographic Location: Latitude: 32.789025	Longitude:97.349264				
Legal Description (Lot/Block) Lot B, I, J/Block 20					
Addition/Subdivision Exchange Subdivision	Year 35T				
Property Type: ⊠Building □Structure □Object □Site □	□District				
Current Designations:					
⊠NR District (Is property contributing?  ⊠Yes  □No)					
□NHL □NR □RTHL □OTHM □HTC □SAL	□Local □Other35T				
Architect: 35T	Builder: 35T				
Construction Date: 1910 ⊠Actual □Estimated	Source: Tarrant County Historic Resources Survey: Fort				
Worth, Near North Side and West Side, Westover Hills (1988)					
Function					
Current Use: ☐ Agriculture ☐ Commerce/trade ☐	□Defense □Domestic □Educational				
□Government □Healthcare □Industry/Processing □	□Recreation/Culture □Religious □Social				
□Vacant □Other: 35T	•				
Historic Use: ☐ Agriculture ☐ Commerce/trade ☐	□Defense □Domestic □Educational				
□Government □Healthcare □Industry/Processing □	□Recreation/Culture □Religious □Social				
□Vacant □Other: 35T					
Image Information					
Recorded by: KIP WRIGHT	Date Recorded: AUGUST 2015				
Photo Data: ID# 35T To: 35T	Primary Image ID: 35T				



#### TEXAS HISTORICAL COMMISSION HISTORIC RESOURCES SURVEY FORM PROJECT# 35T Local ID 00892963 County TARRANT City FORT WORTH Address 2453 N. Main Street **SECTION 2 Architectural Description** General Architectural Description: 2-story, 6-bay brick commercial building with stepped parapet. Pressed metal cornice. Double-hung sash windows on second story have transoms. Corner entrance with cast-iron fluted Doric porch support. mosaic-tile floored stoop, and cast-iron step. Faux Frontier first-floor storefront and wood canopy added in 1958. Two neon signs, one in shape of boot, adorn corner of building. Tiled storefront with large display windows facing N. Main Street is later remodel. ☐ Relocated, specify date, former location 35T and information of interest: Stylistic Influence(s) □Log traditional ☐Gothic Revival ☐ Pueblo Revival □International □ Shingle ☐ Greek Revival ☐ Romanesque Revival □Tudor Revival ☐ Spanish Colonial ☐ Post-war Modern □Italianate ☐ Folk Victorian ☐ Neo-Classical □Prairie □Ranch ☐ Second Empire □ Colonial Revival ☐Beaux Arts □ Craftsman □Eastlake ☐ Renaissance Revival ☐Mission ☐ Art Deco ☐ No Style □Queen Anne ☐ Exotic Revival □Monterey □Moderne □Other Structural Details **Roof Form** □Gable □Hipped □Gambrel □Shed □Mansard □Pyramidal Other: 35T **Roof Materials** ☐Wood shingles □Tile □ Composition Shingles □Metal ☐Other: 35T **Wall Materials** ⊠Brick □Stucco □Stone ☐Wood shingles □Log □Terra Cotta □ Concrete ☐ Siding: Other 35T ☐Metal: ☐Wood Siding □Glass □Asbestos □Vinyl □Other: 35T Windows Fixed □Wood Sash ☐ Metal Sash □ Casement □Slidina ☐ Decorative Screenwork Other: 35T **Doors (Primary Entrance)** ☐Single door ☐ Double door □With transom ☐With sidelights □Other: 35T Plan □L-plan □T-plan ☐ Modified L-plan □2-room □ Open ☐ Center Passage □Bungalow ☐ Shotgun □Irregular ☐ Four Square ⊠ Rectangular □Other35T # of Stories: Basement: □None □Partial □Full Chimneys Specify # 0 □Interior □ Exterior □Brick □Stone □Stucco ☐ Corbelled Caps □Other: 35T **PORCHES/CANOPIES** ⊠Shed Roof ☐Flat Roof ☐ Hipped Roof ☐Gable Roof □Other: 35T Form: □Inset ⊠Wood posts (turned) Support: ⊠Wood posts (plain) ☐ Masonry pier ☐ Fabricated metal ☐Box columns ☐ Tapered box supports ☐ Suspension cables □ Jigsawn trim ☐Suspension rods ☐ Spindlework $\boxtimes \mathsf{Wood}$ □Other35T Materials: ⊠Metal □Fabric

Shed 35T

□Gardens

□Other materials: 35T

□Well/cistern

□Brick

Other: 35T

□Other: 35T

Ancillary Buildings (specify # and type)

□Terracing

 $\square$ Wood

Barn 35T

□Drives

Landscape Notes: Raised sidewalks with concrete steps. Brick planter.

□ Concrete

Garage 35T

⊠Sidewalks

□Stone

Landscape/Site Features

## **TEXAS HISTORICAL COMMISSION** HISTORIC RESOURCES SURVEY FORM Local ID PROJECT# 00892963 TARRANT County FORT WORTH City 2453 N. Main Street Address **SECTION 3 Historical Information Associated Historical Context:** □Agriculture □Arts **⊠**Commerce ☐ Immigration/Settlement □ Communication □ Education □ Exploration □Health □Law/Government □Military □ Natural Resources ☐ Planning/Development ☐ Religion/Spirituality ☐ Social/Cultural □Transportation □Other: 35T ☐ Science/Technology Applicable National Register (NR) Criteria: $\boxtimes \mathsf{A}$ Associated with events that have made a significant contribution to the broad pattern of our history $\Box B$ Associated with the lives of persons significant in our past Embodies the distinctive characteristics of a type, period or method of construction or represents the work of a $\boxtimes C$ master, or possesses high artistic value, or represents a significant and distinguishable entity whose components lack individual distinctions Has yielded, or is likely to yield, information important in prehistory of history $\Box D$ Areas of Significance: Architecture, Commerce Period(s) of Significance: 1910-1962 Level of Significance: □State □Local Integrity: ⊠Location **⊠**Materials **⊠Workmanship** Setting **⊠** Association High level of integrity Integrity notes: Individually Eligible? ⊠Yes □No □Undetermined Within Potential NR District? ⊠Yes □No □Undetermined Is Property Contributing? ⊠Yes $\square$ No □Undetermined Excellent example of early building erected in Stockyards commercial district **Priority:** ⊠High □Medium □Low Explain: to provide goods and services to those (see manual for definitions) residing or working in burgeoning area. Other Information Is prior documentation available ⊠Yes $\square$ No □Unknown Type: □HABS Other Survey for this resource? Tarrant County Historic Resources Survey: Fort Worth, Near North Side and West Side, Documentation details

## **Questions?**


**Contact Survey Coordinator** History Programs Division, Texas Historical Commission 512/463-5853 history@thc.state.tx.us

Westover Hills (1988), Site #183.

version 3/2013



#### TEXAS HISTORICAL COMMISSION HISTORIC RESOURCES SURVEY FORM PROJECT# Local ID 00829234 City FORT WORTH TARRANT County 2457 N. Main Street Address **SECTION 1 Basic Inventory** Leddy Boots & Saddles **Current Name** Historic Name Louis Lehman's Dry Goods Co. Owner Information: Franklin-Leddy Corp. 00829234 Name Status Address 2455 N. Main Street City Fort Worth State Texas Zip 76164 Geographic Location: Latitude: 32.789229 Longitude: -97.349262 Legal Description (Lot/Block) Lot 9/Block 20 Addition/Subdivision M G Ellis Addition 35T Year **Property Type:** ⊠Building □Structure □Object □Site □ District **Current Designations:** $\boxtimes$ NR District (Is property contributing? $\boxtimes$ Yes $\square$ No) $\square$ NHL $\square$ NR □RTHL $\Box$ OTHM □HTC $\square$ SAL □Local □Other35T Architect: 35T Builder: Muse & Gurley **Construction Date:** 1919 □ Estimated Source: Tarrant County Historic Resources Survey: Fort □Actual Worth, Near North Side and West Side, Westover Hills (1988) **Function Current Use:** □Agriculture □ Commerce/trade □Defense □ Domestic □ Educational □Government □Healthcare □ Industry/Processing ☐ Recreation/Culture Religious □ Social □Other: 35T □Vacant **Historic Use:** □Agriculture ⊠Commerce/trade □Defense □ Domestic □ Educational □Government □Healthcare ☐ Industry/Processing □ Recreation/Culture □ Religious □ Social



Date Recorded: AUGUST 2015

□Vacant

Photo Data:

Image Information
Recorded by: KIP

□Other: 35T

KIP WRIGHT

ID# 35T

#### TEXAS HISTORICAL COMMISSION HISTORIC RESOURCES SURVEY FORM PROJECT# Local ID 00829234 35T TARRANT City FORT WORTH County 2457 N. Main Street Address **SECTION 2 Architectural Description** General Architectural Description: Two-story, two-bay brick commercial building with stepped parapet, cast-stone coping. First floor storefront octagon window and permastone cladding added in 1951, ☐ Additions, modifications, specify dates: Faux Frontier wood-shingle shed porch roof added late 1950s ☐ Relocated, specify date, former location 35T and information of interest: Stylistic Influence(s) ☐Log traditional □Shingle ☐Gothic Revival ☐ Pueblo Revival □International ☐Greek Revival ☐ Romanesque Revival □Tudor Revival ☐ Spanish Colonial ☐ Post-war Modern □Italianate ☐ Folk Victorian □ Neo-Classical □Prairie □Ranch □ Craftsman □ Commercial Style ☐ Second Empire □ Colonial Revival □ Beaux Arts □Fastlake ☐Renaissance Revival ☐ Mission ☐ Art Deco ☐ No Style □Queen Anne ☐ Exotic Revival □Monterey □Moderne ⊠Other **Structural Details Roof Form** □Gable $\square$ Gambrel □Hipped □Shed □Mansard □ Pyramidal Other: 35T **Roof Materials** ☐Wood shingles □Tile □Composition Shingles □Metal □Other: 35T **Wall Materials** ⊠Brick □Stucco □Stone ☐Wood shingles □Log ☐Terra Cotta □ Concrete ☐ Siding: Other Permastone □Glass □VinvI ☐Metal: □Wood Siding □Asbestos □Other: 35T Windows ⊠Fixed □ Double Hung ⊠Wood Sash ☐ Metal Sash □ Casement ☐ Decorative Screenwork Other: 35T □ Sliding **Doors (Primary Entrance)** ⊠Single door ☐ Double door ☐With transom ☐With sidelights □Other: 35T Plan □L-plan □T-plan ☐ Modified L-plan □2-room □ Open □ Center Passage Bungalow □Shotgun □Irregular ☐ Four Square ⊠Rectangular □Other35T # of Stories: Basement: □None □ Partial □Full Chimnevs Specify # 0 □Interior □ Exterior □Other: 35T □Brick □Stone □ Stucco ☐ Corbelled Caps **PORCHES/CANOPIES** ☐ Hipped Roof Form: Shed Roof ☐Flat Roof ☐Gable Roof □Inset □Other: 35T Support: ⊠Wood posts (plain) □Wood posts (turned) ☐ Masonry pier ☐ Fabricated metal ☐Box columns ☐ Classical columns ☐ Tapered box supports ☐ Suspension cables ☐Suspension rods ☐ Spindlework □ Jigsawn trim □Other: 35T Materials: $\boxtimes \mathsf{Wood}$ □Fabric □Other Wood shingle roof □Metal Ancillary Buildings (specify # and type) Garage 35T Barn 35T Shed 35T Other: 35T Landscape/Site Features Sidewalks □ Terracing □Drives □Well/cistern □Gardens □Other: 35T □Stone $\square$ Wood □ Concrete □Brick □Other materials: 35T

Landscape Notes: Raised sidewalks with steps

### **TEXAS HISTORICAL COMMISSION** HISTORIC RESOURCES SURVEY FORM Local ID PROJECT# 00829234 TARRANT County FORT WORTH City 2457 N. Main Street Address **SECTION 3 Historical Information Associated Historical Context:** □Agriculture □Arts **⊠**Commerce ☐ Immigration/Settlement □ Communication □ Education □ Exploration □Health □Law/Government □Military □ Natural Resources ☐ Planning/Development ☐ Religion/Spirituality ☐ Social/Cultural □Transportation □Other: 35T ☐ Science/Technology Applicable National Register (NR) Criteria: $\boxtimes \mathsf{A}$ Associated with events that have made a significant contribution to the broad pattern of our history $\Box B$ Associated with the lives of persons significant in our past Embodies the distinctive characteristics of a type, period or method of construction or represents the work of a $\boxtimes C$ master, or possesses high artistic value, or represents a significant and distinguishable entity whose components lack individual distinctions Has yielded, or is likely to yield, information important in prehistory of history $\Box D$ Areas of Significance: Architecture, Commerce Period(s) of Significance: 1919-1962 Level of Significance: □State □Local Integrity: ⊠Location ⊠Design **⊠**Materials **⊠Workmanship** □ Setting **⊠** Association High level of integrity Integrity notes: Individually Eligible? ⊠Yes $\square$ No □Undetermined Within Potential NR District? ⊠Yes □No □Undetermined Is Property Contributing? ⊠Yes $\square$ No □Undetermined Excellent example of commercial building erected near Stockyards to provide goods **Priority:** ⊠High □Medium □Low Explain: and services to those residing or working (see manual for definitions) in burgeoning area. Other Information Is prior documentation available ⊠Yes □Unknown $\square$ No Type: □HABS ⊠Other ■ ⊠Survey for this resource? Tarrant County Historic Resources Survey: Fort Worth, Near North Side and West Side,

Westover Hills (1988), Survey site #184. WWW.fortwortharchitecture.com.

## **Questions?**

Documentation details

Contact Survey Coordinator History Programs Division, Texas Historical Commission 512/463-5853



history@thc.state.tx.us version 3/2013

		TEVAS LISTODI	CAL COMMI	NOISS				
TEXAS HISTORICAL COMMISSION								
HISTORIC RESOURCES SURVEY FORM  PROJECT # 35T Local ID 01078399								
	Inty TARRANT City					TH		
Address 2458 N. Main Street								
SECTION 1								
Basic Invento	ry							
Current Name	Cattlemen's S	Steak House						
Historic Name	Cattlemen's S	Steak House						
Owner Informa								
	tlemens Holding Co	Inc	Status	E . ( )M . dl				
Address 245 State Tex	8 N. Main Street		City Zip	Fort Worth 76164				
Geographic L		32.789374	ΖΙΡ	Longitude:	-97.34901	6		
Legal Descript		ot 41a, 42a, 43, 44/Block 21	18	_ Longitude.	37.04001	0		
Addition/Subdi	`				Year	35T		
Property Type	e: ⊠Building □Str		□District					
<b>Current Desig</b>		•						
⊠NR District	(Is property contribu	ting? ⊠Yes □No)						
□NHL □NF	R □RTHL □O	THM □HTC □SAL	□Local	□Other35	Γ			
Architect: 35T			Builder:	35T				
Construction	<b>Date:</b> 1946	□Actual □Estimat	ed Tarra	nt County Tax	Records			
Function								
Current Use:	□Agriculture	□ Commerce/trade	□Defense		□Domestic	□Educational		
□Government		□ Industry/Processing	Recreat	tion/Culture	Religious	□Social		
□Vacant	□Other: 35T							
Historic Use: ☐ Agriculture ☐ Commerce/trade ☐ De					□Domestic	□Educational		
□Government		□ Industry/Processing	□Recrea	tion/Culture	□Religious	□Social		
□Vacant	☐Other: 35T							
Image Information								
Recorded by: KIP WRIGHT Date Recorded: AUG								
Photo Data: ID# 35T To: 35T Primary Image ID: 35T								
STEAR HOUSE								

#### TEXAS HISTORICAL COMMISSION HISTORIC RESOURCES SURVEY FORM PROJECT# 35T Local ID 01078399 County TARRANT City FORT WORTH Address 2458 N. Main Street **SECTION 2 Architectural Description** General Architectural Description: 1-story building with weathered board-and-batten siding, flat roof with parapet, fullfacade hipped-roof porch. Marquee sign on center of facade is surmounted with large model of steer. 2-story 3-bay Faux-Frontier style addition on north side of building, which □ Additions, modifications, specify dates: serves as delivery entrance, has fake front and 2-story full-façade porch □ Relocated, specify date, former location 35T and information of interest: Stylistic Influence(s) □Log traditional □ Shingle ☐Gothic Revival ☐ Pueblo Revival □ International ☐Greek Revival ☐ Romanesque Revival □Tudor Revival ☐ Spanish Colonial □ Post-war Modern □Italianate ☐ Folk Victorian □ Neo-Classical □Prairie □Ranch ☐ Second Empire □ Colonial Revival ☐Beaux Arts □ Craftsman □ Commercial Style □Eastlake ☐ Renaissance Revival ☐Mission ☐ Art Deco ☐ No Style □Queen Anne ☐ Exotic Revival □Monterey □Moderne ⊠Other **Structural Details Roof Form** □Hipped □ Pyramidal □Gable □Gambrel □Shed □Mansard Other: 35T **Roof Materials** □Tile □Composition Shingles □Other: 35T ☐Wood shingles □Metal **Wall Materials** □Brick ☐Wood shingles □Terra Cotta □ Concrete □Stucco □Stone □Log ☐Metal: ☐ Siding: Other 35T □Glass □Asbestos □Vinyl □Other: 35T **Windows** ⊠Fixed ⊠Wood Sash ☐Metal Sash □ Casement □ Decorative Screenwork □ Sliding Other: 35T **Doors (Primary Entrance)** ⊠Single door ☐ Double door ☐With transom □With sidelights □Other: 35T Plan □L-plan □T-plan ☐ Modified L-plan □2-room □ Open ☐ Center Passage □Bungalow Shotaun □Irregular ☐ Four Square ⊠Rectangular □Other35T # of Stories: 1 Basement: □None □Partial □Full Chimneys Specify # 0 □ Exterior □ Interior □Brick □Stone □Stucco ☐ Corbelled Caps □Other: 35T **PORCHES/CANOPIES** Form: ☐Shed Roof ☐Flat Roof ⊠Hipped Roof ☐Gable Roof □Inset □Other: 35T Support: ⊠Wood posts (plain) □Wood posts (turned) ☐ Masonry pier ☐ Fabricated metal ☐Box columns ☐ Tapered box supports ☐ Classical columns ☐ Suspension cables

□ Jigsawn trim

☐Other35T

□Other: 35T

## □Metal **Ancillary Buildings (specify # and type)**

□ Spindlework

 $\boxtimes \mathsf{Wood}$ 

Shed 35T Other: 35T Garage 35T Barn 35T

□Fabric

## Landscape/Site Features

 Sidewalks □Other: 35T □ Terracing □Drives □Well/cistern □Gardens □Stone  $\square$ Wood □Other materials: 35T □ Concrete □Brick

Landscape Notes: 35T

☐Suspension rods

Materials:

### TEXAS HISTORICAL COMMISSION HISTORIC RESOURCES SURVEY FORM Local ID PROJECT# 01078399 TARRANT FORT WORTH County City 2458 N. Main Street Address **SECTION 3 Historical Information Associated Historical Context:** □Agriculture □Arts **⊠**Commerce ☐ Immigration/Settlement □ Communication □ Education □ Exploration □Health □Law/Government □Military □ Natural Resources ☐ Planning/Development ☐ Religion/Spirituality ☐ Social/Cultural □Other: 35T ☐ Science/Technology □Transportation Applicable National Register (NR) Criteria: $\boxtimes \mathsf{A}$ Associated with events that have made a significant contribution to the broad pattern of our history $\Box B$ Associated with the lives of persons significant in our past Embodies the distinctive characteristics of a type, period or method of construction or represents the work of a $\boxtimes C$ master, or possesses high artistic value, or represents a significant and distinguishable entity whose components lack individual distinctions Has yielded, or is likely to yield, information important in prehistory of history $\Box D$ Areas of Significance: Architecture, Commerce Period(s) of Significance: 35T Level of Significance: ⊠National □State □Local Integrity: ⊠Location ⊠Design ⊠Workmanship Setting **⊠** Association High level of integrity Integrity notes: Individually Eligible? ⊠Yes □No □Undetermined Within Potential NR District? ⊠Yes □No □Undetermined Is Property Contributing? ⊠Yes $\square$ No □Undetermined This landmark restaurant in Stockyards may be the instigator of the Faux Frontier **Priority:** ⊠High □Medium □Low Explain: style treatment many buildings, historic (see manual for definitions) and non-historic, have received in area. Other Information Is prior documentation available □Yes $\boxtimes N_0$ □Unknown Type: □HABS □Survey □Other for this resource?

## **Ouestions?**

Documentation details

Contact Survey Coordinator History Programs Division, Texas Historical Commission 512/463-5853 history@thc.state.tx.us

35T



## TEXAS HISTORICAL COMMISSION HISTORIC RESOURCES SURVEY FORM PROJECT# Local ID 00829242 TARRANT City FORT WORTH County 2463 N. Main Street Address **SECTION 1 Basic Inventory Current Name Rios Interiors** Historic Name 35T Owner Information: Name Rios Interiors Inc. Status Address 2465 N. Main Street City Fort Worth State Texas Zip 76164 Geographic Location: Latitude: 32.789481 Longitude: -97.349272 Legal Description (Lot/Block) Lots 10, 11/Block 20 35T Addition/Subdivision M G Ellis Year Property Type: ⊠Building □Structure □Object □Site □ District **Current Designations:** $\square$ NR District (Is property contributing? $\square$ Yes $\square$ No) $\square$ NHL $\square$ NR $\square$ RTHL $\Box$ HTC $\square$ SAL □Local □Other35T Architect: 35T Builder: 35T **Construction Date:** 1934 ⊠Actual □ Estimated Tarrant County Tax Records **Function Current Use:** □ Domestic □ Educational □Agriculture ⊠Commerce/trade □Defense □Government □Healthcare ☐ Industry/Processing ☐ Recreation/Culture ☐ Religious □Social □Other: 35T □Vacant **Historic Use:** □Agriculture ⊠Commerce/trade □Defense □Domestic □ Educational □Healthcare ☐ Industry/Processing ☐ Recreation/Culture □Government ☐ Religious □ Social □Vacant □Other: 35T Image Information Date Recorded: AUGUST 2015 KIP WRIGHT Recorded by: Photo Data: ID# 35T To: 35T Primary Image ID: 35T

#### TEXAS HISTORICAL COMMISSION HISTORIC RESOURCES SURVEY FORM PROJECT# 35T Local ID 00829242 County TARRANT City FORT WORTH Address 2463 N. Main Street **SECTION 2 Architectural Description** General Architectural Description: 1-story 5-bay brick building. Faux Frontier façade with portions of narrow-gauge yellowbrick facing visible, and some terra-cotta tile visible below windows. Faux Frontier façade at street level includes weathered board-and-batten □ Additions, modifications, specify dates: siding and wood-frame porch with flat roof supported by wood posts □ Relocated, specify date, former location 35T and information of interest: Stylistic Influence(s) □Log traditional □ Shingle ☐Gothic Revival ☐ Pueblo Revival □ International ☐Greek Revival ☐ Romanesque Revival □Tudor Revival ☐ Spanish Colonial ☐ Post-war Modern □Italianate ☐ Folk Victorian □ Neo-Classical □Prairie □Ranch ☐ Second Empire □ Colonial Revival ☐Beaux Arts □ Craftsman □ Commercial Style □Eastlake ☐ Renaissance Revival ☐Mission ☐ Art Deco ⊠No Style □Queen Anne ☐ Exotic Revival □Monterey □Moderne □Other **Structural Details Roof Form** $\square$ Pyramidal □Hipped □Gable □Gambrel □Shed □Mansard Other: 35T **Roof Materials** □Tile □Composition Shingles □Other: 35T ☐Wood shingles □Metal **Wall Materials** □ Concrete ⊠Brick □Stone □Terra Cotta □Stucco ☐Wood shingles □Log ☐Metal: □Wood Siding ☐ Siding: Other 35T □Glass □Asbestos □Vinyl □Other: 35T **Windows** ⊠Fixed ☐Wood Sash ⊠Metal Sash □ Casement □ Double Hung □ Sliding □ Decorative Screenwork Other: 35T **Doors (Primary Entrance)** ☐Single door ☐ Double door ☐With transom □With sidelights □Other: 35T Plan □L-plan □T-plan ☐ Modified L-plan □2-room □ Open ☐ Center Passage □Bungalow Shotaun ☐Four Square □Irregular ⊠Rectangular □Other35T # of Stories: 1 Basement: □None □Partial □Full Chimneys Specify # 0 □ Exterior □ Interior □Brick □Stone □Stucco ☐ Corbelled Caps □Other: 35T **PORCHES/CANOPIES** Form: ☐Shed Roof ☐ Hipped Roof ☐Gable Roof □Inset □Other: 35T ☐Wood posts (turned) Support: ⊠Wood posts (plain) ☐ Masonry pier ☐ Fabricated metal ☐Box columns ☐ Classical columns ☐ Tapered box supports ☐ Suspension cables □Other: 35T ☐Suspension rods □ Spindlework □ Jigsawn trim Materials: $\boxtimes \mathsf{Wood}$ □Other35T □Metal □Fabric **Ancillary Buildings (specify # and type)**

Shed 35T

□Gardens

□Other materials: 35T

□Well/cistern

□Brick

Barn 35T

□Drives

□ Concrete

Garage 35T

Sidewalks

□Stone

Landscape/Site Features

Landscape Notes: 35T

□ Terracing

 $\square$ Wood

Other: 35T

□Other: 35T

TEXAS HISTORICAL COMMISSION								
HISTORIC RESOURCES SURVEY FORM								
PROJEC	CT# 35T					Local ID 008292	42	
County	TARRANT					City FORT W		
Address	2463 N. Main Street					• —		
SECTION 3								
	ical Information							
	iated Historical Conte	_		⊠ Architecture	□Arts		⊠Commerce	
		Education		□Exploration	□Hea		☐ Immigration/Settlement	
		Military		□Natural Resourc		nning/Development	☐ Religion/Spirituality	
	33	Social/Cultural		□ Transportation	□Othe	er: 35T		
Applicable National Register (NR) Criteria:								
	A Associated with events that have made a significant contribution to the broad pattern of our history							
⊔B	□B Associated with the lives of persons significant in our past  Embodies the distinctive characteristics of a type, period or method of construction or represents the work of a							
$\boxtimes C$	master, or possesses h		e, or re	epresents a signi	icant and d	istinguisnable enti	ty whose components	
lack individual distinctions  □D Has yielded, or is likely to yield, information important in prehistory of history								
□D Areas	•	•			story or riist	ory		
35T	of Significance.	Architecture, Co	mmerc	;e				
	I(s) of Significance:	1934-1962						
			□State		ocal			
Integri	ity:	⊠Location		⊠Design	$\Box N$	laterials	⊠Workmanship	
⊠Setti	•	⊠Feeling		⊠Association			·	
Integri	ity notes:	Moderate le	vel of i	ntegrity				
Individ	dually Eligible?	□Yes	⊠No	Undeterm	ined			
Within	Potential NR District?	⊠Yes	□No	□Undeterm	ined			
Is Pro	perty Contributing?	⊠Yes	$\square$ No	□Undeterm	ined			
							le of commercial building	
Priority:   ✓ Gas manual for definitions   ✓ High   ✓ M			□Med	lium □Low	Explain:		ckyards to provide goods	
(see manual for definitions)		_ IVICO				nose residing or working		
Othor	in developed area.  Other Information							
Is prior documentation available								
•	for this resource?							

# **Questions?**

Documentation details

Contact Survey Coordinator History Programs Division, Texas Historical Commission 512/463-5853 history@thc.state.tx.us version 3/2013

35T



### TEXAS HISTORICAL COMMISSION HISTORIC RESOURCES SURVEY FORM PROJECT# Local ID 00829250 TARRANT City FORT WORTH County 2467 N. Main Street Address **SECTION 1 Basic Inventory Current Name** Knuckle-up Tattoo Historic Name 35T Owner Information: Kidwill Keith A Name Status Address Po Box 4491 City Fort Worth State Texas Zip 76164 Geographic Location: Latitude: 32.789716 Longitude: -97.349576 Legal Description (Lot/Block) Lot 12, Block 20 M.G. Ellis Addition 35T Addition/Subdivision Year **Property Type:** ⊠Building □Structure □Object □Site □ District **Current Designations:** $\square$ NR District (Is property contributing? $\square$ Yes $\square$ No) $\square$ NHL $\square$ NR $\square$ RTHL $\square$ OTHM □HTC $\square$ SAL □Local □Other35T Architect: 35T Builder: 35T **Construction Date:** 1951 ⊠Actual □ Estimated Tarrant County Tax Records Function **Current Use:** □ Domestic □ Educational □Agriculture ⊠Commerce/trade □Defense □Government □Healthcare ☐ Industry/Processing ☐ Recreation/Culture ☐ Religious □Social □Other: 35T □Vacant

□Defense

☐ Recreation/Culture

□Domestic

□ Religious

Date Recorded: NOVEMBER 2015

□ Educational

□ Social

**Historic Use:** 

Recorded by: Photo Data:

□Vacant

□Government

Image Information

□Agriculture

□Healthcare


□Other: 35T

KIP WRIGHT

ID# 35T

⊠Commerce/trade

☐ Industry/Processing



#### **TEXAS HISTORICAL COMMISSION** HISTORIC RESOURCES SURVEY FORM PROJECT# Local ID 00829250 35T TARRANT City FORT WORTH County 2467 N. Main Street Address **SECTION 2 Architectural Description** General Architectural Description: 2-story brick building with first-floor enclosed porch, second-story porch with shed roof. Brick and terra-cotta block veneer and board-and-batten siding. Original brick building has been partially encapsulated in wood siding, porches. ☐ Relocated, specify date, former location 35T and information of interest: Stylistic Influence(s) □Log traditional ☐Gothic Revival □ Shinale ☐ Pueblo Revival □International ☐Greek Revival ☐ Romanesque Revival ☐ Spanish Colonial ☐ Post-war Modern □Tudor Revival □Italianate ☐ Folk Victorian □ Neo-Classical □Prairie □Ranch $\square \mathsf{Craftsman}$ □ Commercial Style ☐ Second Empire ☐ Colonial Revival ☐Beaux Arts □Eastlake ☐ Renaissance Revival ☐Mission ☐ Art Deco ⊠No Style □Queen Anne ☐ Exotic Revival □Monterey □Moderne □Other **Structural Details** Roof Form □Gable □Hipped □Gambrel □Shed □Mansard □ Pyramidal Other: 35T **Roof Materials** □Wood shingles □Tile □ Composition Shingles □Metal □Other: 35T Wall Materials ⊠Brick □Stucco □Stone ☐Wood shingles Log □ Concrete ☐ Siding: Other 35T ☐Metal: □ Glass □Asbestos □Vinyl □Other: 35T **Windows** □Fixed □ Casement □ Sliding □ Decorative Screenwork Other: 35T **Doors (Primary Entrance)** ⊠Single door ☐ Double door □With sidelights ☐With transom □Other: 35T Plan □L-plan □T-plan ☐ Modified L-plan $\square$ 2-room ☐ Center Passage □ Open □Bungalow □Shotgun □Irregular ☐ Four Square ⊠ Rectangular □Other35T # of Stories: Basement: □None □ Partial □Full 2 Chimneys Specify # 0 □Interior □ Exterior □Brick □Stone □Stucco ☐ Corbelled Caps □Other: 35T PORCHES/CANOPIES Form: ☐ Shed Roof ☐ Hipped Roof ☐ Gable Roof □Inset □Other: 35T Support: ⊠Wood posts (plain) □Wood posts (turned) ☐ Fabricated metal ☐ Masonry pier ☐Box columns □Classical columns ☐ Tapered box supports ☐ Suspension cables ☐Suspension rods □ Spindlework □ Jigsawn trim □Other: 35T Other35T Materials: ⊠Metal $\boxtimes$ Wood □Fabric Ancillary Buildings (specify # and type) Garage 35T Barn 35T Other: 35T Shed 35T Landscape/Site Features ⊠ Sidewalks □Drives □Well/cistern □Gardens □Other: 35T □ Terracing □Stone $\square$ Wood □ Concrete □Brick □Other materials: 35T

Landscape Notes: 35T

### **TEXAS HISTORICAL COMMISSION** HISTORIC RESOURCES SURVEY FORM PROJECT# Local ID 00829250 TARRANT City FORT WORTH County 2467 N. Main Street Address **SECTION 3 Historical Information Associated Historical Context:** □Agriculture □Arts ⊠ Commerce □ Communication □ Education □ Exploration □Health ☐ Immigration/Settlement ☐ Planning/Development □Law/Government □Military □ Natural Resources ☐ Religion/Spirituality ☐ Social/Cultural ☐ Science/Technology □Transportation ☐Other: 35T Applicable National Register (NR) Criteria: Associated with events that have made a significant contribution to the broad pattern of our history □В Associated with the lives of persons significant in our past Embodies the distinctive characteristics of a type, period or method of construction or represents the work of a $\boxtimes C$ master, or possesses high artistic value, or represents a significant and distinguishable entity whose components lack individual distinctions Has yielded, or is likely to yield, information important in prehistory of history $\Box D$ Areas of Significance: Architecture, Commerce Period(s) of Significance: 1951-1962 Level of Significance: □Local **⊠**National □State Integrity: ⊠Location □ Design □ Materials □ Workmanship **⊠**Setting Integrity notes: Low integrity Individually Eliqible? □Yes $\boxtimes No$ □Undetermined Within Potential NR District? ⊠Yes □No □Undetermined Is Property Contributing? □Yes $\boxtimes No$ □Undetermined **Priority:** □Medium $\boxtimes Low$ Historic building with heavy alterations. □High Explain: (see manual for definitions) Other Information Is prior documentation available □Unknown □Yes $\boxtimes No$ Type: □HABS □Survey □ Other for this resource?

## **Ouestions?**

Documentation details

Contact Survey Coordinator History Programs Division, Texas Historical Commission 512/463-5853 history@thc.state.tx.us version 3/2013

35T



### TEXAS HISTORICAL COMMISSION HISTORIC RESOURCES SURVEY FORM PROJECT# Local ID 35T City FORT WORTH County 2600 Block N Main Street (Entry Columns) Address **SECTION 1 Basic Inventory** Stockyards Entry Columns **Current Name** Historic Name Stockyards Entry Columns Owner Information: Name City of Fort Worth Status 35T 1000 Throckmorton Street Fort Worth Address City Texas State Zip 76101 Geographic Location: Latitude: 32.792855 Longitude: -97.349118 Legal Description (Lot/Block) Public right-of-way 35T Addition/Subdivision Year **Property Type:** □Building □Structure ⊠Object □Site □ District **Current Designations:** $\boxtimes$ NR District (Is property contributing? $\boxtimes$ Yes $\square$ No) $\square$ NHL $\square$ NR $\square$ RTHL $\square$ OTHM □HTC $\square$ SAL □Local □Other35T Architect: 35T Builder: 35T **Construction Date:** 35T □Actual □ Estimated Source: **Function Current Use:** □ Domestic □ Educational □Agriculture □Commerce/trade □Defense □Government □Healthcare ☐ Industry/Processing ☐ Recreation/Culture ☐ Religious □Social

□Defense

☐ Recreation/Culture

□Domestic

☐ Religious

□ Educational

□ Social

□ Commerce/trade

☐ Industry/Processing

□Agriculture

□Healthcare

ID# 35T


□Vacant **Historic Use:** 

□Vacant

□Government

Recorded by: Photo Data:

Image Information



#### **TEXAS HISTORICAL COMMISSION** HISTORIC RESOURCES SURVEY FORM Local ID 35T PROJECT# 35T TARRANT City FORT WORTH County 2600 Block N Main Street (Entry Columns) Address **SECTION 2 Architectural Description** General Architectural Description: Decorative reinforced-concrete columns on brick bases with wrought-iron details flank N. Main Street. ☐ Additions, modifications, specify dates: ☐ Relocated, specify date, former location 35T and information of interest: Stylistic Influence(s) □Log traditional ☐Gothic Revival ☐ Pueblo Revival □ Shinale □International ☐Greek Revival ☐ Romanesque Revival ☐ Spanish Colonial ☐ Post-war Modern □Tudor Revival □Italianate ☐ Folk Victorian □ Neo-Classical □Prairie □Ranch □ Craftsman □ Commercial Style ☐ Second Empire ☐ Colonial Revival ☐Beaux Arts □Eastlake ☐ Renaissance Revival ☐Mission ☐ Art Deco ⊠No Style □Queen Anne ☐ Exotic Revival □Monterey □Moderne □Other **Structural Details** Roof Form $\square$ Hipped ☐ Flat w/ parapet □Gable □Gambrel □Shed □Mansard □ Pyramidal Other: N/A **Roof Materials** □Wood shingles □Tile □Composition Shingles □Metal ⊠Other: N/A Wall Materials □Brick □Stucco □Stone ☐Wood shingles Log □Terra Cotta □ Concrete ☐ Siding: Other 35T ☐Metal: □Wood Siding □ Glass □Asbestos □Vinyl ⊠Other: N/A Windows □Fixed □ Double Hung ☐Wood Sash ☐ Metal Sash □ Casement □ Decorative Screenwork □ Sliding Other: N/A **Doors (Primary Entrance)** ☐Single door ☐ Double door □With sidelights ☐With transom ⊠Other: N/A Plan □L-plan □T-plan ☐ Modified L-plan $\square$ 2-room ☐ Center Passage □ Open □Bungalow □Shotgun □Irregular ☐ Four Square □Rectangular ⊠Other N/A # of Stories: N/A Basement: □None □ Partial □Full Chimneys Specify # 0 □Interior □ Exterior □Brick □Stone □Stucco ☐ Corbelled Caps □Other: 35T PORCHES/CANOPIES Form: ☐ Shed Roof □Flat Roof ☐ Hipped Roof ☐ Gable Roof □Inset ⊠Other: None Support: □Wood posts (plain) □Wood posts (turned) ☐ Fabricated metal ☐ Masonry pier ☐Box columns □Classical columns ☐ Tapered box supports ☐ Suspension cables ☐Suspension rods □ Spindlework □ Jigsawn trim ⊠Other: N/A Materials: □Metal $\square$ Wood □Fabric ⊠Other N/A Ancillary Buildings (specify # and type) Garage 35T Barn 35T Shed 35T Other: None Landscape/Site Features ⊠ Sidewalks □Drives □Well/cistern □Gardens □Other: 35T □ Terracing

□Stone

Landscape Notes: 35T

 $\square$ Wood

□ Concrete

□Brick

□Other materials: 35T

### **TEXAS HISTORICAL COMMISSION** HISTORIC RESOURCES SURVEY FORM PROJECT# Local ID City FORT WORTH TARRANT County 2600 Block N Main Street (Entry Columns) Address **SECTION 3 Historical Information Associated Historical Context:** □Agriculture ⊠Architecture □Arts □ Commerce □ Communication □ Education □ Exploration □Health ☐ Immigration/Settlement ☐ Planning/Development □Law/Government □Military □ Natural Resources ☐ Religion/Spirituality ☐ Social/Cultural ☐ Science/Technology □Transportation ☐Other: 35T Applicable National Register (NR) Criteria: Associated with events that have made a significant contribution to the broad pattern of our history □В Associated with the lives of persons significant in our past Embodies the distinctive characteristics of a type, period or method of construction or represents the work of a $\boxtimes C$ master, or possesses high artistic value, or represents a significant and distinguishable entity whose components lack individual distinctions Has yielded, or is likely to yield, information important in prehistory of history $\Box D$ Areas of Significance: Architecture Period(s) of Significance: Up to 1962 Level of Significance: ⊠National □State □Local ⊠Location Integrity: ⊠Design **⊠**Materials **⊠Workmanship ⊠**Setting **⊠** Association Columns have high level of integrity Integrity notes: Individually Eliqible? □Yes $\boxtimes No$ □Undetermined Within Potential NR District? ⊠Yes $\square$ No □Undetermined Is Property Contributing? ⊠Yes □No □Undetermined **Priority:** These two columns match entry columns □Medium □Low Explain: $\boxtimes$ High (see manual for definitions) in 2200 block of N. Main St Other Information Is prior documentation available $\square$ Yes □Unknown □Other $\boxtimes No$ Type: □HABS □Survey for this resource?

## **Ouestions?**

Documentation details

Contact Survey Coordinator History Programs Division, Texas Historical Commission 512/463-5853 history@thc.state.tx.us version 3/2013



TEXAS HISTORIO	ICAL COMMISSION
	RCES SURVEY FORM
PROJECT # 35T County TARRANT	Local ID 35T City FORT WORTH
County TARRANT Address 2600 Block N Main Street (Piers and Retaining Walls)	City FORT WORTH
SECTION 1	
Basic Inventory	
Current Name Piers and Retaining Walls	
Historic Name Piers and Retaining Walls	
Owner Information:	
Name City of Fort Worth	Status 35T
Address 1000 Throckmorton Street	City Fort Worth
State Texas	Zip 76101
Geographic Location: Latitude: 32.792549	Longitude: -97.348987
Legal Description (Lot/Block) Public right-of-way	
Addition/Subdivision	Year 35T
Property Type: □Building □Structure □Object □Site	□District
Current Designations:	
□NHL □NR □RTHL □OTHM □HTC □SAL	□Local □Other35T
Architect: 35T	Builder: 35T
Construction Date: 35T □Actual □Estimate	ted Source:
Function	
Current Use: ☐ Agriculture ☐ Commerce/trade	□ Defense □ Domestic □ Educational
□Government □Healthcare □Industry/Processing	□Recreation/Culture □Religious □Social
□Vacant	<u> </u>
Historic Use: ☐ Agriculture ☐ Commerce/trade	□ Defense □ Domestic □ Educational
☐Government ☐Healthcare ☐Industry/Processing	□Recreation/Culture □Religious □Social
□Vacant □Other: Decorative and structural elements	•
Image Information	
Recorded by: KIP WRIGHT	Date Recorded: AUGUST 2015
Photo Data: ID# 35T To: 35T	Primary Image ID: 35T



#### **TEXAS HISTORICAL COMMISSION** HISTORIC RESOURCES SURVEY FORM Local ID 35T PROJECT# 35T TARRANT City FORT WORTH County 2600 Block N Main Street (Piers and Retaining Walls) Address **SECTION 2 Architectural Description** General Architectural Description: Piers and retaining walls extend along east side of 2600 block of N. Main Street. Pattern in poured concrete consists of diamond inset in rectangular frame. ☐ Additions, modifications, specify dates: □ Relocated, specify date, former location 35T and information of interest: Stylistic Influence(s) □Log traditional ☐Gothic Revival □ Pueblo Revival □ Shinale □International ☐Greek Revival ☐ Romanesque Revival ☐ Spanish Colonial ☐ Post-war Modern □Tudor Revival □Italianate ☐ Folk Victorian □ Neo-Classical □Prairie □Ranch $\square \mathsf{Craftsman}$ □ Commercial Style ☐ Second Empire ☐ Colonial Revival ☐Beaux Arts □Eastlake ☐ Renaissance Revival ☐Mission ☐ Art Deco ⊠No Style □Queen Anne ☐ Exotic Revival □Monterey □Moderne □Other **Structural Details** Roof Form ☐ Flat w/ parapet □Gable □Hipped □Gambrel □Shed □Mansard □ Pyramidal Other: N/A **Roof Materials** □Wood shingles □Tile □Composition Shingles □Metal ⊠Other: N/A Wall Materials □Brick □Stucco □Stone ☐Wood shingles Log □Terra Cotta □ Concrete ☐ Siding: Other 35T ☐Metal: □Wood Siding □ Glass □Asbestos □Vinyl ⊠Other: N/A Windows □Fixed □ Double Hung ☐Wood Sash ☐ Metal Sash □ Casement □ Decorative Screenwork □ Sliding Other: N/A **Doors (Primary Entrance)** ☐Single door ☐ Double door □With sidelights ☐With transom ⊠Other: N/A Plan □L-plan □T-plan ☐ Modified L-plan $\square$ 2-room ☐ Center Passage □Shotgun □ Open □Bungalow □Irregular ☐ Four Square □Rectangular ⊠Other N/A # of Stories: N/A Basement: □None □ Partial □Full Chimneys Specify # 0 □Interior □ Exterior □Brick □Stone □Stucco ☐ Corbelled Caps □Other: 35T PORCHES/CANOPIES Form: ☐ Shed Roof □Flat Roof ☐ Hipped Roof ☐ Gable Roof □Inset ⊠Other: None Support: □Wood posts (plain) □Wood posts (turned) ☐ Fabricated metal ☐ Masonry pier ☐ Suspension cables ☐Box columns □Classical columns ☐ Tapered box supports ⊠Other: N/A ☐Suspension rods □ Spindlework □ Jigsawn trim ⊠Other N/A Materials: □Metal $\square$ Wood □Fabric Ancillary Buildings (specify # and type) Garage 35T Barn 35T Shed 35T Other: None Landscape/Site Features ⊠ Sidewalks □Drives □Well/cistern □Gardens □Other: 35T □ Terracing

□Stone

Landscape Notes: 35T

 $\square$ Wood

□ Concrete

□Brick

□Other materials: 35T

### **TEXAS HISTORICAL COMMISSION** HISTORIC RESOURCES SURVEY FORM PROJECT# Local ID City FORT WORTH TARRANT County 2600 Block N Main Street (Piers and Retaining Walls) Address **SECTION 3 Historical Information Associated Historical Context:** □Agriculture ⊠Architecture □Arts □ Commerce □ Communication □ Education □ Exploration □Health ☐ Immigration/Settlement ☐ Planning/Development □Law/Government □Military □ Natural Resources ☐ Religion/Spirituality ☐ Social/Cultural ☐ Science/Technology □Transportation ☐Other: 35T Applicable National Register (NR) Criteria: Associated with events that have made a significant contribution to the broad pattern of our history $\Box B$ Associated with the lives of persons significant in our past Embodies the distinctive characteristics of a type, period or method of construction or represents the work of a master, or possesses high artistic value, or represents a significant and distinguishable entity whose components $\boxtimes C$ lack individual distinctions Has yielded, or is likely to yield, information important in prehistory of history $\Box D$ Areas of Significance: Architecture Period(s) of Significance: Up to 1962 Level of Significance: ⊠National □State □Local Integrity: ⊠Location **⊠**Materials **⊠** Association Structures have good level of integrity Integrity notes: Individually Eliqible? □Yes $\boxtimes No$ □Undetermined Within Potential NR District? ⊠Yes □No □Undetermined Is Property Contributing? ⊠Yes □No □Undetermined Retaining walls and piers are visible **Priority:** remains of historic infrastructure of ⊠High □Medium Low Explain: (see manual for definitions) Stockyards area Other Information Is prior documentation available □Yes $\boxtimes No$ □Unknown Type: □HABS □Survey □Other for this resource?

## **Questions?**

Documentation details

Contact Survey Coordinator History Programs Division, Texas Historical Commission 512/463-5853 history@thc.state.tx.us version 3/2013



### TEXAS HISTORICAL COMMISSION HISTORIC RESOURCES SURVEY FORM PROJECT# Local ID 00833053 TARRANT City FORT WORTH County 2601 N. Main Street Address **SECTION 1 Basic Inventory** Lusky's/Ryon's **Current Name** D. Hart & Sons Livestock Co. Historic Name Owner Information: Luskey Brothers Inv 00833053 Name Status Address 2601 N. Main Street City Fort Worth State Texas Zip 76164 Geographic Location: Latitude: 32.791846 Longitude: -97.349242 Legal Description (Lot/Block) Lot A/Block 40 35T Addition/Subdivision M G Ellis Year **Property Type:** ⊠Building □Structure □Object □Site □ District **Current Designations:** $\boxtimes$ NR District (Is property contributing? $\boxtimes$ Yes $\square$ No) $\square$ NHL $\square$ NR □RTHL $\Box$ OTHM □HTC $\square$ SAL □Local □Other35T Architect: 35T Builder: 35T **Construction Date:** 1915 Source: Tarrant County Historic Resources Survey: Fort □Actual Worth, Near North Side and West Side, Westover Hills (1988) **Function Current Use:** □Agriculture □ Commerce/trade □Defense □ Domestic □ Educational □Government □Healthcare ☐ Industry/Processing ☐ Recreation/Culture Religious □ Social □Other: 35T □Vacant **Historic Use:** □Agriculture ⊠Commerce/trade □Defense □ Domestic □ Educational ☐ Industry/Processing □Government □Healthcare □ Recreation/Culture □ Religious □ Social □Vacant □Other: 35T



Date Recorded: AUGUST 2015

Image Information
Recorded by: KIP

Photo Data:

KIP WRIGHT

ID# 35T

#### **TEXAS HISTORICAL COMMISSION** HISTORIC RESOURCES SURVEY FORM PROJECT# Local ID 00833053 35T County TARRANT City FORT WORTH 2601 N. Main Street Address **SECTION 2 Architectural Description** General Architectural Description: Two-story three-bay brick building. First story is stuccoed on south side with Faux Frontier cladding on front and north sides. Faux Frontier rusticated board-and-batten siding and window covers added in 1959 by Ryon's Saddle & Ranch Supply. Faux Frontier porch with wood- □ Additions, modifications, specify dates: shingle roof and tree-trunk supports. Large 1-story concrete-block and metalsided additions on rear. ☐ Relocated, specify date, former location 35T and information of interest: Stylistic Influence(s) □Log traditional □ Shingle ☐Gothic Revival ☐ Pueblo Revival □International ☐Greek Revival ☐ Romanesque Revival □Tudor Revival ☐ Spanish Colonial ☐ Post-war Modern ☐ Folk Victorian □ Prairie Ranch □Italianate □ Neo-Classical ☐ Second Empire ☐Beaux Arts □ Craftsman □ Commercial Style ☐ Colonial Revival □Eastlake ☐ Renaissance Revival ☐Mission ☐ Art Deco ☐ No Style ⊠Other □Queen Anne ☐ Exotic Revival □Monterey □Moderne **Structural Details** Roof Form □Gable □Shed □Hipped □Gambrel □Mansard □ Pyramidal Other: 35T **Roof Materials** ☐Wood shingles □Tile □Composition Shingles □Metal □Other: 35T **Wall Materials** ⊠Brick ⊠Stucco □Stone ☐Wood shingles □Loa □Terra Cotta □ Concrete ☐Metal: ☐ Siding: Other 35T □Glass □Asbestos □Vinyl ☐Other: 35T Windows ⊠Fixed ⊠Wood Sash ⊠Metal Sash □ Casement □ Sliding □ Decorative Screenwork Other: 35T **Doors (Primary Entrance)** ☐ Double door $\square$ With transom ⊠Single door □With sidelights □Other: 35T Plan □L-plan □T-plan ☐ Modified L-plan $\square$ 2-room □ Open ☐ Center Passage □Bungalow □Shotgun □Irregular ☐ Four Square ⊠Rectangular □Other35T # of Stories: Basement: □None □ Partial □Full Chimneys Specify # 0 □Interior □ Exterior □Other: 35T □Brick □Stone □Stucco ☐ Corbelled Caps **PORCHES/CANOPIES** ☐Flat Roof ☐ Gable Roof Form: ☐ Shed Roof □Inset ☐Other: 35T Support: ☐Wood posts (plain) □Wood posts (turned) ☐ Masonry pier ☐ Fabricated metal ☐Box columns ☐Classical columns ☐ Tapered box supports ☐ Suspension cables ☐Suspension rods □ Spindlework □ Jigsawn trim ⊠Other: Tree trunk porch supports Materials: □Metal $\boxtimes$ Wood □Fabric □Other35T Ancillary Buildings (specify # and type) Garage 35T Barn 35T Shed 35T Other: 35T Landscape/Site Features Sidewalks □ Terracing □ Drives □Well/cistern □Gardens □Other: 35T □Other materials: 35T □Stone $\square$ Wood □ Concrete □Brick Landscape Notes: 35T

### **TEXAS HISTORICAL COMMISSION** HISTORIC RESOURCES SURVEY FORM Local ID PROJECT# 00833053 County TARRANT FORT WORTH City 2601 N. Main Street Address **SECTION 3 Historical Information Associated Historical Context:** □Agriculture □Arts **⊠**Commerce ☐ Immigration/Settlement □ Communication □ Education □ Exploration □Health □Law/Government □Military □ Natural Resources ☐ Planning/Development ☐ Religion/Spirituality ☐ Social/Cultural □Transportation □Other: 35T ☐ Science/Technology Applicable National Register (NR) Criteria: $\boxtimes \mathsf{A}$ Associated with events that have made a significant contribution to the broad pattern of our history $\Box B$ Associated with the lives of persons significant in our past Embodies the distinctive characteristics of a type, period or method of construction or represents the work of a $\boxtimes C$ master, or possesses high artistic value, or represents a significant and distinguishable entity whose components lack individual distinctions Has yielded, or is likely to yield, information important in prehistory of history $\Box D$ Areas of Significance: Architecture, Commerce Period(s) of Significance: 1915-1962 Level of Significance: □State □Local Integrity: ⊠Location ⊠Design ☐ Materials **⊠Workmanship** Setting Building alterations result in moderate level of integrity Integrity notes: Individually Eligible? □Yes $\boxtimes No$ □Undetermined Within Potential NR District? ⊠Yes □No □Undetermined Is Property Contributing? ⊠Yes $\square$ No □Undetermined Early example of commercial building erected near Stockyards to provide goods **Priority:** ⊠High □Medium □Low Explain: and services to those residing or working (see manual for definitions) in burgeoning area Other Information Is prior documentation available ⊠Yes $\square$ No □Unknown Type: □ HABS □ Other Survey for this resource? Tarrant County Historic Resources Survey: Fort Worth, Near North Side and West Side,

## **Questions?**

Documentation details

Contact Survey Coordinator History Programs Division, Texas Historical Commission 512/463-5853

Westover Hills (1988), Site #185



history@thc.state.tx.us version 3/2013

		TEXAS HISTOR	ICAL COMM	SSION				
PROJECT # 35T  HISTORIC RESOURCES SURVEY FORM  Local ID 00833053								
County	TARRANT							
Address 2609 N. Main Street								
SECTION 1								
Basic Inven	torv							
Current Nam		 Pawn						
Historic Nam								
Owner Inforr								
Name L	uskey Brothers Inv		Status					
Address 2	601 N. Main Street		City	Fort Worth				
State T	exas		Zip	76164				
Geographic		ide: 32.792120		Longitude:	-97.34973	35		
0	ption (Lot/Block)	Lot A/Block 40						
Addition/Sub		s Addition			Year	35T		
		Structure □Object □Site	□ District					
<b>Current Des</b>								
	t (Is property contr	ributing? □Yes ⊠No)						
$\square$ NHL $\square$	NR □RTHL □	□OTHM □HTC □SAL	□Local	☐Other35	Γ			
Architect: 3	5T		Builder:	35T				
Construction	n Date: 1947	□Actual ⊠Estima	ited Tarra	nt County Tax	k Records			
Function								
Current Use	: □ Agriculture	⊠Commerce/trade	□Defens	e	□Domestic	□Educational		
□Governme	•	☐Industry/Processing	□Recrea	tion/Culture	□Religious	□Social		
□Vacant	□Other: 35T				J			
Historic Use		⊠Commerce/trade	□Defens	e	□Domestic	□Educational		
□Governme	3			tion/Culture	□Religious	□ Social		
□Vacant	☐Other: 35T	□ industry/r rocessing	□ITCCICa	tion/Outtaic	□1\cligious			
Image Infor								
Recorded by			Dat	e Recorded:	AUGUST 2015			
Photo Data:	ID# 35T	To: 35T		nary Image ID				
THOIO Data.	10# 001	10. 001	1111	nary image ic	7. 551			
				7				
				ſ				
NORTHSDE .								
PAWN								
					11			
	i i			Office				

#### TEXAS HISTORICAL COMMISSION HISTORIC RESOURCES SURVEY FORM PROJECT# 35T Local ID 00833053 County TARRANT City FORT WORTH Address 2609 N. Main Street **SECTION 2 Architectural Description** General Architectural Description: 1-story 3-bay concrete-block building with flat roof. Store has received Faux Frontier treatment on façade with weathered board-⊠Additions, modifications, specify dates: and-batten siding and full-façade corrugated-metal shed roof porch with treetrunk roof supports. □ Relocated, specify date, former location 35T and information of interest: Stylistic Influence(s) □Log traditional □ Shingle ☐Gothic Revival ☐ Pueblo Revival □International ☐Greek Revival ☐ Spanish Colonial □ Post-war Modern ☐ Romanesque Revival □Tudor Revival □Italianate ☐ Folk Victorian □ Neo-Classical □Prairie □Ranch ☐ Second Empire □Commercial Style □ Colonial Revival ☐Beaux Arts □ Craftsman □Eastlake ☐ Renaissance Revival ☐Mission ☐ Art Deco □Other □ Queen Anne ☐ Exotic Revival □Monterey □Moderne **Structural Details Roof Form** □Gable □Hipped □Gambrel □Shed □ Pyramidal □Mansard Other: 35T **Roof Materials** ☐Wood shingles □Tile □ Composition Shingles □Other: 35T □Metal **Wall Materials** □Brick □Terra Cotta **⊠** Concrete □Stucco □Stone ☐Wood shingles □Log ☐ Siding: Other 35T □Glass □Vinyl ☐Metal: □Asbestos □Other: 35T Windows ⊠Fixed □ Double Hung □Wood Sash □ Casement □ Slidina ☐ Decorative Screenwork Other: 35T **Doors (Primary Entrance)** ⊠ Double door ☐Single door □With transom □With sidelights □Other: 35T Plan □L-plan □T-plan ☐ Modified L-plan ☐ Center Passage □2-room □ Open □Bungalow ☐ Shotgun □Irregular ☐ Four Square ⊠Rectangular □Other35T # of Stories: Basement: □None □Partial □Full Chimneys Specify # 0 □ Interior □ Exterior □Other: 35T □Brick ☐ Corbelled Caps □Stone □ Stucco PORCHES/CANOPIES ☐Flat Roof ⊠Shed Roof ☐ Hipped Roof ☐ Gable Roof □Other: 35T Form: □Inset

#### Support: □Wood posts (turned) ☐ Fabricated metal □Wood posts (plain) ☐ Masonry pier ☐Box columns ☐ Classical columns ☐ Tapered box supports ☐ Suspension cables ☐Suspension rods □ Spindlework □ Jigsawn trim ⊠Other: Tree trunks Fabric Materials: ⊠Metal $\boxtimes \mathsf{Wood}$ □Other35T Ancillary Buildings (specify # and type) Garage 35T Barn 35T Other: 35T Shed 35T Landscape/Site Features Sidewalks □Terracing □ Drives □Well/cistern □Gardens □Other: 35T

□Other materials: 35T

Landscape Notes: 35T

 $\square$ Wood

□ Concrete

Brick

□Stone

#### **TEXAS HISTORICAL COMMISSION** HISTORIC RESOURCES SURVEY FORM Local ID PROJECT# 00833053 TARRANT County FORT WORTH City 2609 N. Main Street Address **SECTION 3 Historical Information Associated Historical Context:** □Agriculture □Arts **⊠**Commerce ☐ Immigration/Settlement □ Communication □ Education □ Exploration □Health □Law/Government □Military □ Natural Resources ☐ Planning/Development ☐ Religion/Spirituality ☐ Social/Cultural □Other: 35T ☐ Science/Technology □Transportation Applicable National Register (NR) Criteria: $\boxtimes \mathsf{A}$ Associated with events that have made a significant contribution to the broad pattern of our history $\Box B$ Associated with the lives of persons significant in our past Embodies the distinctive characteristics of a type, period or method of construction or represents the work of a $\boxtimes C$ master, or possesses high artistic value, or represents a significant and distinguishable entity whose components lack individual distinctions Has yielded, or is likely to yield, information important in prehistory of history $\Box D$ Areas of Significance: Architecture, Commerce Period(s) of Significance: 1947-1962 Level of Significance: □State □Local Integrity: ⊠Location ⊠Design ☐ Materials □Workmanship Setting **⊠** Association Front façade has lost integrity due to Faux Frontier remodel. Integrity notes: Individually Eligible? □Yes $\boxtimes No$ □Undetermined Within Potential NR District? ⊠Yes □No □Undetermined Is Property Contributing? □Yes $\boxtimes No$ □Undetermined **Priority:** □High □Medium ⊠Low Explain: Historic building has been heavily altered. (see manual for definitions) Other Information Is prior documentation available □Yes $\boxtimes No$ □Unknown Type: □HABS □Survey □Other for this resource? Documentation details 35T

## **Questions?**

Contact Survey Coordinator History Programs Division, Texas Historical Commission 512/463-5853

history@thc.state.tx.us

version 3/2013



		TEVAS HISTOR	ICAL COMM	ISSION			
TEXAS HISTORICAL COMMISSION HISTORIC RESOURCES SURVEY FORM							
PROJECT#	35T	HISTORIC RESOUR	KCES SUR	VEY FORM  Local I	ID 00833126		
County _	TARRANT				ity FORT WORTH		
Address _	2625 N. Main Street						
SECTION 1							
Basic Inven	tory						
Current Nam	e Unity One	Credit Union					
Historic Nam							
Owner Inform			<b>.</b> .	^ <del></del>			
	nity One Credit Uni		Status	35T			
	701 Burlington Blvd exas		City Zip	Fort Worth 76131			
Geographic		de: 32.792613	Ζιρ	Longitude:	-97.349235		
		Lot 7R/Block 40			07.010200		
Addition/Sub	` / _	Addition			Year 3	5T	
Property Ty	pe: ⊠Building □	Structure □Object □Site	Distric	t			
<b>Current Des</b>	ignations:						
⊠NR District	(Is property contr	ibuting? □Yes ⊠No)					
	NR □RTHL □	OTHM □HTC □SAL	□Local	□Other35T			
Architect: 3	5T		Builder:	35T			
Constructio	n Date: 2004	⊠Actual □Estima	ted Sour	ce: Tarrant Cou	inty Tax Records		
Function							
Current Use	0	⊠ Commerce/trade	□Defens	e	□Domestic	□Educational	
□Governme		□ Industry/Processing	□Recrea	tion/Culture	□Religious	□Social	
□Vacant	□Other: 35T						
Historic Use	•	⊠ Commerce/trade	□Defens		□Domestic	□Educational	
□Government □Healthcare □Industry/Processing □Recreation/Culture □Religious □Social						□Social	
□Vacant	□Other: 35T						
Image Inforr			T				
Recorded by: KIP WRIGHT Date Recorded: AUGUST 2015							
Photo Data:	ID# 35T	To: 35T	Prii	mary Image ID:	351		



#### TEXAS HISTORICAL COMMISSION HISTORIC RESOURCES SURVEY FORM PROJECT# 35T Local ID 00833126 County TARRANT City FORT WORTH Address 2625 N. Main Street **SECTION 2 Architectural Description** General Architectural Description: 1-story 3-bay Mission-style building. Façade features Mission-style parapet. North side has large arcaded entry-porch with fountain. Porch has cornice brackets and large Doric columns and pilasters. ☐ Additions, modifications, specify dates: 35T □ Relocated, specify date, former location 35T and information of interest: Stylistic Influence(s) □Log traditional □ Shingle ☐Gothic Revival ☐ Pueblo Revival □International ☐Greek Revival ☐Romanesque Revival ☐Tudor Revival ☐ Spanish Colonial □ Post-war Modern □Italianate ☐ Folk Victorian □ Neo-Classical □Prairie □Ranch ☐ Second Empire □ Colonial Revival ☐Beaux Arts □ Craftsman □ Commercial Style □Eastlake ☐ Renaissance Revival ⊠Mission ☐ Art Deco ☐ No Style □ Queen Anne ☐ Exotic Revival □Monterey □Moderne □ Other **Structural Details Roof Form** □Gable □Hipped □Gambrel □Shed □ Pyramidal □Mansard Other: 35T **Roof Materials** ☐Wood shingles ⊠Tile □ Composition Shingles □Metal □Other: 35T **Wall Materials** □Brick ☐Wood shingles □Terra Cotta □ Concrete ⊠Stucco □Stone □Log ☐Metal: □Wood Siding ☐ Siding: Other 35T □Glass □Asbestos □Vinyl □Other: 35T Windows ⊠Fixed □ Double Hung □Wood Sash □ Casement □Sliding ☐ Decorative Screenwork Other: 35T **Doors (Primary Entrance)** ☐Single door ⊠ Double door □With transom □With sidelights □Other: 35T Plan □T-plan ☐ Center Passage □L-plan ☐ Modified L-plan $\square$ 2-room □ Open □Bungalow □ Shotgun ☐ Four Square □Irregular ⊠Rectangular □Other35T # of Stories: Basement: □None □Partial □Full Chimneys Specify # 0 □ Interior □ Exterior □Other: 35T □Brick ☐ Corbelled Caps □Stone □Stucco PORCHES/CANOPIES ☐Flat Roof Form: Shed Roof ☐ Hipped Roof ☐Gable Roof □Other: 35T □Inset Support: □Wood posts (turned) ☐ Fabricated metal □Wood posts (plain) ☐ Masonry pier ☐Box columns ⊠Classical columns ☐ Tapered box supports ☐ Suspension cables

□ Jigsawn trim

Shed 35T

□Well/cistern

□Brick

⊠Other Stucco

⊠ Gardens

□Other: 35T

Other: 35T

□Other: 35T

☐ Other materials: Shrubbery

☐Suspension rods

Landscape/Site Features

Landscape Notes: 35T

□Metal

Ancillary Buildings (specify # and type)

□Terracing

 $\square$ Wood

Materials:

Garage 35T

Sidewalks

□Stone

□ Spindlework

Barn 35T

□Drives

□ Concrete

□Fabric

 $\square$ Wood

### **TEXAS HISTORICAL COMMISSION** HISTORIC RESOURCES SURVEY FORM Local ID PROJECT# 00833126 TARRANT County FORT WORTH City 2625 N. Main Street Address **SECTION 3 Historical Information Associated Historical Context:** □Agriculture □Arts **⊠** Commerce ☐ Immigration/Settlement □ Communication □ Education □ Exploration □Health □Law/Government □Military □ Natural Resources ☐ Planning/Development ☐ Religion/Spirituality ☐ Social/Cultural □Other: 35T ☐ Science/Technology □Transportation Applicable National Register (NR) Criteria: $\Box A$ Associated with events that have made a significant contribution to the broad pattern of our history $\Box B$ Associated with the lives of persons significant in our past Embodies the distinctive characteristics of a type, period or method of construction or represents the work of a $\boxtimes C$ master, or possesses high artistic value, or represents a significant and distinguishable entity whose components lack individual distinctions Has yielded, or is likely to yield, information important in prehistory of history $\Box D$ Areas of Significance: Architecture, Commerce Period(s) of Significance: N/A Level of Significance: □ National □State □Local Integrity: ⊠Location ⊠Design **⊠**Materials **⊠Workmanship** Setting Integrity notes: Building maintains high level of integrity Individually Eligible? □Yes $\boxtimes No$ □Undetermined Within Potential NR District? ⊠Yes □No □Undetermined Is Property Contributing? □Yes $\boxtimes No$ □Undetermined **Priority:** □High □Medium ⊠Low Explain: Building will be eligible for NRHP in 2054 (see manual for definitions) Other Information Is prior documentation available □Yes $\boxtimes No$ □Unknown Type: □HABS □Survey □Other for this resource?

## **Questions?**

Contact Survey Coordinator History Programs Division, Texas Historical Commission 512/463-5853 history@thc.state.tx.us

35T

instory & the state tx.us

Documentation details

version 3/2013



### TEXAS HISTORICAL COMMISSION HISTORIC RESOURCES SURVEY FORM PROJECT# Local ID 00833150 TARRANT City FORT WORTH County 2629 N. Main Street Address **SECTION 1 Basic Inventory Current Name** Los Vaqueros Restaurant D. Hart & Sons Livestock Co., Fort Worth Stock Yards Co. Historic Name Owner Information: Name Cisneros Restaurants Inc Status 00833150 Address 2629 N. Main Street City Fort Worth State Texas Zip 76164 Geographic Location: Latitude: 32.793219 Longitude: -97.349237 Legal Description (Lot/Block) Lots 10R, 11R, 12R/Block 40 Addition/Subdivision M G Ellis Addition 35T Year **Property Type:** ⊠Building □Structure □Object □ District **Current Designations:** $\boxtimes$ NR District (Is property contributing? $\boxtimes$ Yes $\square$ No) $\square$ NHL $\square$ NR □RTHL $\Box$ OTHM □HTC $\square$ SAL □Local □Other35T Architect: 35T Builder: 35T 1915 **Construction Date:** Source: Tarrant County Historic Resources Survey: Fort □Actual Worth, Near North Side and West Side, Westover Hills (1988) **Function Current Use:** □Agriculture □ Commerce/trade □Defense □ Domestic □ Educational □Government □Healthcare ☐ Industry/Processing ☐ Recreation/Culture Religious □ Social □Other: 35T □Vacant **Historic Use:** ⊠Agriculture ⊠Commerce/trade □Defense □ Domestic □ Educational □Government □Healthcare ☐ Industry/Processing ☐ Recreation/Culture □ Religious □ Social



Date Recorded: AUGUST 2015

□Other: 35T

KIP WRIGHT

ID# 35T

□Vacant

Photo Data:

Image Information
Recorded by: KIP

#### **TEXAS HISTORICAL COMMISSION** HISTORIC RESOURCES SURVEY FORM Local ID 00833150 PROJECT# 35T TARRANT City FORT WORTH County 2629 N. Main Street Address **SECTION 2 Architectural Description** General Architectural Description: Two story brick building constructed on concrete foundation. Ridges from 2x4 forms are visible in concrete foundation. Roof above second floor has been removed. Roof was removed prior to 1988. Building has been converted into restaurant ☐ Relocated, specify date, former location 35T and information of interest: Stylistic Influence(s) □Log traditional ☐Gothic Revival □ Shinale ☐ Pueblo Revival □International ☐Greek Revival ☐ Romanesque Revival □Tudor Revival ☐ Spanish Colonial ☐ Post-war Modern □Italianate ☐ Folk Victorian ☐ Neo-Classical □Prairie □Ranch □ Craftsman □ Commercial Style ☐ Second Empire ☐ Colonial Revival ☐Beaux Arts □Eastlake ☐ Renaissance Revival ☐Mission ☐ Art Deco ⊠No Style □Queen Anne ☐ Exotic Revival □Monterey □Moderne □Other **Structural Details** Roof Form □Hipped □Gambrel □Shed ☐ Flat w/ parapet □ Pyramidal □Gable □Mansard Other: Roof has been removed. Floor of second story is now roof because the second floor roof has been removed. **Roof Materials** □Wood shingles □Tile □ Composition Shingles □Metal □Other: 35T Wall Materials ⊠Brick □Stucco □Stone ☐Wood shingles Log □Terra Cotta □ Concrete ☐Wood Siding ☐ Siding: Other 35T ☐Metal: □ Glass □Asbestos □Vinyl □Other: 35T Windows □Fixed ☐Wood Sash ☐ Metal Sash **⊠** Casement □ Sliding □ Decorative Screenwork Other: 35T **Doors (Primary Entrance)** ⊠Single door □ Double door □With sidelights ☐With transom □Other: 35T Plan ⊠L-plan □T-plan ☐ Modified L-plan $\square$ 2-room ☐ Center Passage □Shotgun □ Open □Bungalow □Irregular ☐ Four Square □Rectangular □Other35T # of Stories: 2 Basement: □None □ Partial ⊠Full Chimneys Specify # 0 □Interior □ Exterior □Brick □Stone □Stucco ☐ Corbelled Caps □Other: 35T PORCHES/CANOPIES Form: ☐ Shed Roof ☐ Flat Roof ☐ Hipped Roof ⊠Gable Roof □Inset ⊠Other: Window awnings Support: ⊠Wood posts (plain) □Wood posts (turned) ☐ Fabricated metal ☐ Masonry pier ☐ Suspension cables ☐Box columns ☐Classical columns ☐ Tapered box supports ☐Suspension rods □ Spindlework □ Jigsawn trim □Other: 35T Materials: ⊠Fabric Other35T ⊠Metal $\square$ Wood Ancillary Buildings (specify # and type) Garage 35T Barn 35T Shed 35T Other: 35T Landscape/Site Features ⊠ Sidewalks □Drives □Well/cistern □Gardens □Other: 35T □ Terracing □Other materials: 35T □Stone $\square$ Wood □ Concrete □Brick

Landscape Notes: 35T

### TEXAS HISTORICAL COMMISSION HISTORIC RESOURCES SURVEY FORM Local ID PROJECT# 00833150 TARRANT FORT WORTH County City 2629 N. Main Street Address **SECTION 3 Historical Information Associated Historical Context:** □Arts **⊠**Commerce ☐ Immigration/Settlement □ Communication □ Education □ Exploration □Health □Law/Government □Military □ Natural Resources ☐ Planning/Development ☐ Religion/Spirituality ☐ Social/Cultural □Transportation □Other: 35T ☐ Science/Technology Applicable National Register (NR) Criteria: $\boxtimes \mathsf{A}$ Associated with events that have made a significant contribution to the broad pattern of our history $\Box B$ Associated with the lives of persons significant in our past Embodies the distinctive characteristics of a type, period or method of construction or represents the work of a $\boxtimes C$ master, or possesses high artistic value, or represents a significant and distinguishable entity whose components lack individual distinctions Has yielded, or is likely to yield, information important in prehistory of history $\Box D$ Areas of Significance: Agriculture, Architecture, Commerce Period(s) of Significance: 1915-1962 Level of Significance: □State □Local Integrity: ⊠Location ⊠Design **⊠**Materials **⊠Workmanship** □ Setting Integrity notes: Despite loss of second story roof, building has good integrity □Undetermined Individually Eligible? ⊠Yes □No Within Potential NR District? ⊠Yes □No □Undetermined Is Property Contributing? ⊠Yes $\square$ No □Undetermined Built as slaughterhouse, owners sought to **Priority:** be independent competitors to Stockyards ⊠High □Medium □Low Explain: (see manual for definitions) operation. Other Information Is prior documentation available ⊠Yes $\square$ No □Unknown Type: □HABS ⊠Survey □ Other for this resource? Tarrant County Historic Resources Survey: Fort Worth, Near North Side and West Side,

## **Ouestions?**

Documentation details

Contact Survey Coordinator History Programs Division, Texas Historical Commission 512/463-5853 history@thc.state.tx.us

Westover Hills (1988), Site #186



### TEXAS HISTORICAL COMMISSION HISTORIC RESOURCES SURVEY FORM PROJECT# Local ID 35T City FORT WORTH TARRANT County 2660 N Main Street (Piers) Address **SECTION 1 Basic Inventory Current Name** Piers Historic Name Piers Owner Information: City of Fort Worth 35T Name Status 1000 Throckmorton Street Fort Worth Address City State Texas Zip 76101 Geographic Location: Latitude: 32.793751 Longitude: -97.348989 Legal Description (Lot/Block) Public right-of-way Addition/Subdivision 35T Year **Property Type:** □Building □Structure ⊠Object □Site □ District **Current Designations:** $\boxtimes$ NR District (Is property contributing? $\boxtimes$ Yes $\square$ No) $\square$ NHL $\square$ NR $\Box$ RTHL $\square$ OTHM □HTC $\square$ SAL □Local □Other35T Architect: 35T Builder: 35T **Construction Date:** 35T □Actual □ Estimated Source: **Function Current Use:** □ Domestic □ Educational □Agriculture □Commerce/trade □Defense □Government □Healthcare ☐ Industry/Processing □ Recreation/Culture ☐ Religious □Social ⊠Other: Decorative/structural elements □Vacant **Historic Use:** □Agriculture □ Commerce/trade □Defense □Domestic □ Educational □Healthcare ☐ Industry/Processing ☐ Recreation/Culture □Government □ Religious □ Social □Vacant ⊠Other: Decorative/structural elements Image Information



Recorded by: Photo Data:

ID# 35T

#### **TEXAS HISTORICAL COMMISSION** HISTORIC RESOURCES SURVEY FORM Local ID 35T PROJECT# 35T TARRANT City FORT WORTH County 2660 N Main Street (Piers) Address **SECTION 2 Architectural Description** General Architectural Description: 2 concrete piers, which once served to support fencing along east side of N. Main Street, has inset diamond and rectangle shapes on east and west elevations. □ Relocated, specify date, former location 35T and information of interest: Stylistic Influence(s) □Log traditional ☐Gothic Revival □ Pueblo Revival □ Shinale □International ☐Greek Revival ☐ Romanesque Revival ☐ Spanish Colonial ☐ Post-war Modern □Tudor Revival □Italianate ☐ Folk Victorian □ Neo-Classical □Prairie □Ranch ☐ Second Empire ☐ Colonial Revival ☐Beaux Arts □ Craftsman ☐ Commercial Style □Eastlake ☐ Renaissance Revival ☐Mission ☐ Art Deco ⊠No Style □Queen Anne ☐ Exotic Revival □Monterey □Moderne □Other **Structural Details** Roof Form ☐ Flat w/ parapet □Gable □Hipped □Gambrel □Shed □Mansard □ Pyramidal Other: N/A **Roof Materials** □Wood shingles □Tile □Composition Shingles □Metal ⊠Other: N/A Wall Materials □Brick □Stucco □Stone ☐Wood shingles Log □Terra Cotta □ Concrete ☐ Siding: Other 35T ☐Metal: □Wood Siding □ Glass □Asbestos □Vinyl ⊠Other: N/A Windows □Fixed □ Double Hung ☐Wood Sash ☐ Metal Sash □ Casement □ Decorative Screenwork □ Sliding Other: N/A **Doors (Primary Entrance)** ☐With sidelights ☐Single door ☐ Double door ☐With transom ⊠Other: N/A Plan □L-plan □T-plan ☐ Modified L-plan $\square$ 2-room ☐ Center Passage □ Open □Bungalow □Shotgun □Irregular ☐ Four Square □Rectangular ⊠Other N/A # of Stories: N/A Basement: □None □ Partial □Full Chimneys Specify # 0 □Interior □ Exterior □Brick □Stone □Stucco ☐ Corbelled Caps □Other: 35T PORCHES/CANOPIES Form: ☐ Shed Roof □Flat Roof ☐ Hipped Roof ☐ Gable Roof □Inset ⊠Other: N/A Support: □Wood posts (plain) □Wood posts (turned) ☐ Fabricated metal ☐ Masonry pier ☐Box columns □Classical columns ☐ Tapered box supports ☐ Suspension cables ☐Suspension rods □ Spindlework □ Jigsawn trim ⊠Other: N/A Materials: □Metal $\square$ Wood □Fabric ⊠Other N/A Ancillary Buildings (specify # and type) Garage 35T Barn 35T Shed 35T Other: None Landscape/Site Features ☐ Sidewalks □ Drives □Well/cistern □Gardens □Other: 35T □ Terracing □Stone $\square$ Wood □ Concrete □Brick □Other materials: 35T

Landscape Notes: 35T

	TEX	AS HISTORICAL COMMIS	SION	
	HISTORI	C RESOURCES SURV	EY FORM	
PROJECT # 35T			Local ID	
County TARRANT			City FORT W	ORTH
Address 2660 N Main Street (Pie	ers)			
SECTION 3				
Historical Information				
Associated Historical Context	9	⊠Architecture	□Arts	☐ Commerce
	ducation	□Exploration	□Health	☐ Immigration/Settlement
	<i>l</i> ilitary	□Natural Resources	☐ Planning/Development	☐Religion/Spirituality
	Social/Cultural	□Transportation	☐Other: 35T	
Applicable National Register (	•			
⋈A Associated with events the second content of the second co	nat have made a si	ignificant contribution to	o the broad pattern of our	history
□B Associated with the lives	of persons signific	ant in our past		
Embodies the distinctive	characteristics of a	a type, period or metho	d of construction or repre	sents the work of a
⊠C master, or possesses hig	h artistic value, or	represents a significan	nt and distinguishable enti	ty whose components
lack individual distinction:	S			
□D Has yielded, or is likely to	yield, information	important in prehistory	of history	
Areas of Significance: Are	chitecture			
35T				
Period(s) of Significance:	35T			
Level of Significance:	⊠National	□State	□Local	
Integrity:	⊠Location	⊠Design	⊠Materials	⊠Workmanship
⊠Setting	⊠Feeling	⊠Association		·
Integrity notes:	35T			
Individually Eligible?	□Yes ⊠No	Undetermined	1	
Within Potential NR District?	⊠Yes □No			
Is Property Contributing?	⊠Yes □No			
Priority:			Piere are visible	remains of historic
(see manual for definitions)	⊠High □M	edium □Low Ex	plain: infrastructure of	
Other Information			mindott dottare or	<u> </u>
Is prior documentation availab	ole			
for this resource?	‴ □Yes ⊠N	lo □Unknown	Type: □HABS	□Survey □Other
i for this resource?				

# **Questions?**

Contact Survey Coordinator History Programs Division, Texas Historical Commission 512/463-5853 history@thc.state.tx.us version 3/2013



			TEXAS HISTORI	CAL COM	IMISSION		
			HISTORIC RESOUR	CES SI	RVEV FORM		
PROJECT#	35T		IIISTORIC RESOCI	ACES SC	Local	ID 01922858	
County	TARR	ANT				ity FORT WOR	TH
Address	233 N	E.23rd Street	<u> </u>				
SECTION 4							
SECTION 1 Basic Inve							
Current Na		35T					
Historic Nar		35T					
Owner Infor							
	Delia A			Status	3		
		Veber Street		City	Fort Worth		
State	Texas			Zip	76106		
Geographi	c Loca	tion: Latitude:	32.785854		Longitude:	-97.34695	55
Legal Desc	ription	(Lot/Block) Lot	1B, Block 167				
Addition/Su	bdivisi	on M.G. Ellis Ad	ddition			Year	35T
Property T	ype: 🛭	∃Building □Stru	cture □Object □Site	□Distr	ict		
<b>Current De</b>	signat	ions:					
□NR Distri	ct (Is	property contribut	ing? □Yes □No)				
□NHL □	∃NR	□RTHL □OT	HM □HTC □SAL	□Loc	al □Other35T		
Architect:	35T			Builde	r: 35T		
Constructi	on Dat	e: 1946	⊠Actual □Estimat	ed So	urce: Tarrant Co	unty Tax Reco	ords
Function		<u> </u>					
Current Us	e:	□Agriculture	□Commerce/trade	□Defe	nse	⊠Domestic	□Educational
□Governm		☐Healthcare	☐ Industry/Processing		eation/Culture	Religious	Social
□Vacant	0.10	□Other: 35T	addy/i redecoig			tong.out	_ <b>0</b> 00.a.
Historic Us		□Agriculture	□Commerce/trade	□Defe	200	⊠Domestic	□Educational
Governm		☐Healthcare			eation/Culture		Social
	ent	☐Other: 35T	☐ Industry/Processing	□ Reci	ealion/Culture	Religious	□Social
□Vacant Image Info	rmotic						
Recorded b		IP WRIGHT			ate Recorded: J	ANILADV 2016	
Photo Data	,	)# 35T	To: 35T		rimary Image ID:		)
PHOTO Data	. IL	# 331	10. 551		minary image ib.	331	7
	ALL	A MARIE DE		SOM			
				The second		X	
	H			1			
	No.			The same of the sa	The state of the s		
		TO		A			
	1-2			H-		VA VA	
	1						A Company of the Comp
					-		
	7/2			W. 151			
	A TO	A STREET			-		
				· jo			
		4					
		6-16		- A			
		Se of the last					
		The state of the s		W			

#### TEXAS HISTORICAL COMMISSION HISTORIC RESOURCES SURVEY FORM Local ID 01922858 PROJECT# 35T County TARRANT City FORT WORTH Address 233 NE.23rd Street **SECTION 2 Architectural Description** General Architectural Description: 1-story, 4-bay, front-gabled duplex with aluminum siding. □ Additions, modifications, specify dates: □ Relocated, specify date, former location Aluminum siding, replacement windows and information of interest: Stylistic Influence(s) ☐Log traditional □ Shingle ☐Gothic Revival ☐ Pueblo Revival □International ☐Greek Revival ☐Romanesque Revival □Tudor Revival ☐ Spanish Colonial ☐ Post-war Modern ☐ Folk Victorian □Prairie □Ranch □Italianate □ Neo-Classical □ Craftsman □ Commercial Style ☐ Second Empire □ Colonial Revival □ Beaux Arts □Eastlake ☐ Renaissance Revival ☐Mission ☐ Art Deco □Queen Anne ☐ Exotic Revival □Monterey □Moderne □Other **Structural Details Roof Form** ⊠Gable □Hipped □Gambrel □Shed ☐ Flat w/ parapet □Mansard □ Pyramidal Other: 35T **Roof Materials** □Wood shingles □Tile □Metal ⊠Other: 35T **Wall Materials** □Brick □ Stucco □Stone ☐Wood shingles □Log ☐Terra Cotta □ Concrete ⊠Metal: □Wood Siding ☐ Siding: Other 35T □Glass □Asbestos □Vinyl □Other: 35T **Windows** □Fixed ☐Wood Sash ☐Metal Sash □ Casement □ Sliding ☐ Decorative Screenwork Other: 35T **Doors (Primary Entrance)** Single door ☐ Double door □With transom □With sidelights □Other: 35T Plan □L-plan □T-plan ☐ Modified L-plan $\square$ 2-room □Open ☐ Center Passage □Bungalow □Shotgun ☐ Four Square $\boxtimes$ Rectangular □Irregular □Other __ Partial # of Stories: □Full Basement: □None 1 Chimneys Specify # 0 □Interior □ Exterior □Brick □Stone □Stucco ☐ Corbelled Caps □Other: 35T **PORCHES/CANOPIES** ⊠Shed Roof ☐Flat Roof ☐ Hipped Roof ☐Gable Roof Form: □Inset □Other: □Wood posts (turned) Support: ⊠Wood posts (plain) ☐ Masonry pier ☐ Fabricated metal ☐Box columns ☐ Classical columns ☐ Tapered box supports ☐ Suspension cables □Spindlework □ Jigsawn trim □Other: ☐ Suspension rods □Metal $\boxtimes$ Wood □Fabric □Other Materials: **Ancillary Buildings (specify # and type)** Garage 35T Barn 35T Shed 35T Other: 35T Landscape/Site Features **⊠**Sidewalks □Well/cistern □Gardens □Other: 35T □ Terracing □Drives $\square$ Wood □Other materials: 35T □Stone □ Concrete □Brick

#### **TEXAS HISTORICAL COMMISSION** HISTORIC RESOURCES SURVEY FORM PROJECT# Local ID 01922858 TARRANT City FORT WORTH County 233 NE.23rd Street Address **SECTION 3 Historical Information Associated Historical Context:** □Agriculture ⊠Architecture □Arts □ Commerce □ Education □ Communication □ Exploration □Health ☐ Immigration/Settlement ☐ Planning/Development ☐ Religion/Spirituality □Law/Government □Military □ Natural Resources ☐ Social/Cultural □Other: 35T ☐ Science/Technology □Transportation Applicable National Register (NR) Criteria: Associated with events that have made a significant contribution to the broad pattern of our history $\Box B$ Associated with the lives of persons significant in our past Embodies the distinctive characteristics of a type, period or method of construction or represents the work of a $\boxtimes C$ master, or possesses high artistic value, or represents a significant and distinguishable entity whose components lack individual distinctions Has yielded, or is likely to yield, information important in prehistory of history $\Box D$ Areas of Significance: Architecture Period(s) of Significance: 1946-1962 Level of Significance: ⊠National □State □Local Integrity: ⊠Location ⊠Design **⊠**Materials **⊠Workmanship** □ Setting □ Feeling House is in good condition Integrity notes: Individually Eligible? □Yes $\boxtimes No$ □Undetermined Within Potential NR District? ⊠Yes $\square$ No □Undetermined Is Property Contributing? ⊠Yes □No □Undetermined This home is example of post-WW2 **Priority:** housing constructed in vicinity of ⊠High □Medium Low Explain: (see manual for definitions) Stockyards Other Information Is prior documentation available □Yes $\boxtimes No$ □Unknown Type: □HABS □Survey □Other for this resource?

# **Questions?**

Documentation details

Contact Survey Coordinator History Programs Division, Texas Historical Commission 512/463-5853 history@thc.state.tx.us version 3/2013



	TEXAS HISTORICAL C	COMMISSION
	HISTORIC RESOURCES	SURVEY FORM
PROJECT#	35T	Local ID 01923013
County	TARRANT	City FORT WORTH
Address	241 NE.23rd Street	
SECTION 1		
Basic Inver	ntory	
Current Nan	•	
Historic Nan	,	
Owner Infor		
		atus
	3616 Weber St Cit	y Fort Worth
State	Texas Zip	
Geographic	<b>Location:</b> Latitude: <u>32.785996</u>	Longitude: -97.346801
•	ription (Lot/Block) Lot 7B, Block 168	
Addition/Sub	odivision M.G. Ellis Addition	Year 35T
	,	vistrict
Current Des		
□NR Distric	ct (Is property contributing? □Yes □No)	
$\square$ NHL $\square$	= = = =	_ocal □Other35T
Architect: 3	Bui	lder: 35T
Construction	on Date: 1991 ⊠Actual □Estimated	Source: Tarrant County Tax Records
Function		·
Current Use	e: □Agriculture ⊠Commerce/trade □De	efense □Domestic □Educational
□Governme	ent $\square$ Healthcare $\square$ Industry/Processing $\square$ Re	ecreation/Culture □Religious □Social
□Vacant	☐ Other: 35T	_
Historic Us	e: □Agriculture ⊠Commerce/trade □De	efense Domestic Deducational
□Governme	3	ecreation/Culture □Religious □Social
□Vacant	☐ Other: 35T	on outlon, outland Entengious Esselai
Image Infor		
Recorded by		Date Recorded: JANUARY 2016
Photo Data:	,	Primary Image ID: 35T
	DELIAS Reauty Salon 817-625-7820  Addis Toper Addis Toper Addis Toper	

ATTE IS

#### **TEXAS HISTORICAL COMMISSION** HISTORIC RESOURCES SURVEY FORM PROJECT# Local ID 01923013 35T TARRANT County City FORT WORTH Address 241 NE.23rd Street **SECTION 2 Architectural Description** General Architectural Description: 1-story concrete-block building with gable-on-hip roof. ☐ Additions, modifications, specify dates: □ Relocated, specify date, former location 35T and information of interest: Stylistic Influence(s) ☐Log traditional ☐Gothic Revival ☐ Pueblo Revival □ Shingle □International ☐Greek Revival ☐Romanesque Revival □Tudor Revival ☐ Spanish Colonial ☐ Post-war Modern ☐ Folk Victorian □Prairie □Ranch □Italianate □ Neo-Classical ☐ Second Empire □ Craftsman □ Commercial Style □ Colonial Revival □ Beaux Arts □Eastlake ☐ Renaissance Revival ☐Mission ☐ Art Deco □Queen Anne ☐ Exotic Revival □Monterey □Moderne □Other **Structural Details Roof Form** □Gable □Hipped □Gambrel □Shed ☐ Flat w/ parapet □Mansard □ Pyramidal Other: Gable-on-hip **Roof Materials** ☐Wood shingles □Tile □Metal ⊠Other: N/A **Wall Materials** □Brick □ Stucco □Stone ☐Wood shingles □Log ☐Terra Cotta **⊠** Concrete ☐ Siding: Other 35T ☐Metal: ☐Wood Siding □Glass □Asbestos □Vinyl □Other: 35T **Windows** □Fixed ⊠Wood Sash ☐ Metal Sash □ Casement □ Sliding ☐ Decorative Screenwork Other: 35T **Doors (Primary Entrance)** Single door ☐ Double door □With transom □With sidelights □Other: 35T Plan □L-plan □T-plan ☐ Modified L-plan $\square$ 2-room □Open ☐ Center Passage □Bungalow □Shotgun ☐ Four Square ⊠Rectangular □Irregular □Other __ Partial # of Stories: ⊠None □Full Basement: 1 Chimneys Specify # 0 □Interior □ Exterior □Brick □Stone □Stucco ☐ Corbelled Caps □Other: 35T **PORCHES/CANOPIES** ☐Shed Roof ☐Flat Roof ☐ Hipped Roof ☐Gable Roof ⊠Other: Integral Form: □Inset □Wood posts (plain) □Wood posts (turned) Support: ☐ Masonry pier ☐Box columns ☐ Classical columns ☐ Tapered box supports ☐ Suspension cables □Spindlework □ Jigsawn trim □Other: ☐ Suspension rods ⊠Other N/A ⊠Metal □Wood □Fabric Materials: **Ancillary Buildings (specify # and type)** Garage 35T Barn 35T Shed 35T Other: 35T Landscape/Site Features **⊠**Sidewalks □Well/cistern □Gardens □Other: 35T □ Terracing □Drives □Stone $\square$ Wood □Other materials: 35T □ Concrete □Brick

#### **TEXAS HISTORICAL COMMISSION** HISTORIC RESOURCES SURVEY FORM PROJECT# Local ID 01923013 TARRANT City FORT WORTH County 241 NE.23rd Street Address **SECTION 3 Historical Information Associated Historical Context:** □Agriculture □Arts ⊠ Commerce □ Communication □ Education □ Exploration □Health ☐ Immigration/Settlement ☐ Planning/Development □Law/Government □Military □ Natural Resources ☐ Religion/Spirituality ☐ Social/Cultural ☐ Science/Technology □Transportation ☐Other: 35T Applicable National Register (NR) Criteria: Associated with events that have made a significant contribution to the broad pattern of our history $\Box B$ Associated with the lives of persons significant in our past Embodies the distinctive characteristics of a type, period or method of construction or represents the work of a $\boxtimes C$ master, or possesses high artistic value, or represents a significant and distinguishable entity whose components lack individual distinctions Has yielded, or is likely to yield, information important in prehistory of history $\Box D$ Areas of Significance: Architecture, Commerce Period(s) of Significance: N/A Level of Significance: □Local □National □State ⊠Location Integrity: ⊠Design □ Materials **⊠Workmanship ⊠**Setting Good condition Integrity notes: ⊠No Individually Eliqible? □Yes □Undetermined Within Potential NR District? ⊠Yes □No □Undetermined Is Property Contributing? □Yes $\boxtimes No$ □Undetermined **Priority:** □Medium $\boxtimes Low$ Building will be NRHP eligible in 2041 □High Explain: (see manual for definitions) Other Information Is prior documentation available □Yes $\boxtimes No$ □Unknown Type: □HABS □ Other □Survey for this resource?

## **Ouestions?**

Documentation details

Contact Survey Coordinator History Programs Division, Texas Historical Commission 512/463-5853 history@thc.state.tx.us version 3/2013



			TEXAS HISTOR	ICAL COMMIS	SSION		
PROJECT #	35T TARRANT		HISTORIC RESOU	RCES SURV	Loca	I ID 35T City FORT WOR	TH
Address	500 Block NE.23rd	d Street (North	Side)				
SECTION 1							
Basic Inver		Dlant Entry (	Ptoirooo				
Current Nan Historic Nan		Plant Entry S Plant Entry S					
Owner Infor		Fiant Entry 3	StallCase				
	City of Fort Wort	h		Status			
	1000 Throckmor			City	Fort Worth		
	rexas	ton oncor		Zip	76101		
Geographic		atitude:	32.786006	p	Longitude:	-97.3422	01
• .	iption (Lot/Block		right-of-way				_
Addition/Sul		, <u> </u>	<u> </u>			Year	35T
Property Ty	<b>/pe:</b> □Building	⊠Structur	e □Object □Site	□District			
Current Des			•				
	ct (Is property o	contributing?	Yes □No)				
	NR □RTHL	□OTHM	□HTC □SAL	□Local	□Other35T	-	
Architect: 3				Builder: 3			
Construction			□Actual □Estima				
Function	J. Duto: 001			tou Court	<u>.                                    </u>		
Current Use	e:   Agricul	ture 🗆	Commerce/trade	□Defense	1	□Domestic	□Educational
□Governme	3		ndustry/Processing		ion/Culture	□Religious	□ Social
□Vacant		Decorative (	•		ion, Canaro	_1 toligious	
Historic Us			Commerce/trade	□Defense		□Domestic	□Educational
	3						
Governme			ndustry/Processing	□Recreat	ion/Culture	□Religious	□Social
□Vacant		Decorative (	element				
Image Infor		JT		Doto	Doordod, A	LICUST 2015	
Recorded by Photo Data:		11	To: 35T		ary Image ID	UGUST 2015	

#### **TEXAS HISTORICAL COMMISSION** HISTORIC RESOURCES SURVEY FORM PROJECT# Local ID 35T TARRANT City FORT WORTH County 500 Block NE.23rd Street (North Side) Address **SECTION 2 Architectural Description** General Architectural Description: Concrete welcoming-arms staircase with solid, inset panels and concrete balusters. Imprint of Swift monogram logo is visible in round center panel. ☐ Additions, modifications, specify dates: □ Relocated, specify date, former location 35T and information of interest: Stylistic Influence(s) □Log traditional ☐Gothic Revival □ Pueblo Revival □ Shinale □International ☐Greek Revival ☐ Romanesque Revival ☐ Spanish Colonial ☐ Post-war Modern □Tudor Revival □Italianate ☐ Folk Victorian □ Neo-Classical □Prairie □Ranch □ Craftsman □ Commercial Style ☐ Second Empire ☐ Colonial Revival ☐Beaux Arts □Eastlake ☐ Renaissance Revival ☐Mission ☐ Art Deco ⊠No Style □Queen Anne ☐ Exotic Revival □Monterey □Moderne □Other **Structural Details** Roof Form ☐ Flat w/ parapet □Gable □Hipped □Gambrel □Shed □Mansard □ Pyramidal Other: N/A **Roof Materials** □Wood shingles □Tile □Composition Shingles □Metal ⊠Other: N/A Wall Materials □Brick □Stucco □Stone ☐Wood shingles Log □Terra Cotta **⊠** Concrete ☐ Siding: Other 35T ☐Metal: □Wood Siding □ Glass □Asbestos □Vinyl □Other: 35T **Windows** □Fixed □ Double Hung ☐Wood Sash ☐ Metal Sash □ Casement □ Sliding □ Decorative Screenwork Other: N/A **Doors (Primary Entrance)** ☐Single door ☐ Double door □With sidelights ☐With transom ⊠Other: N/A Plan □L-plan □T-plan ☐ Modified L-plan $\square$ 2-room ☐ Center Passage □ Open □Bungalow □Shotgun □Irregular ☐ Four Square □Rectangular ⊠Other N/A # of Stories: N/A Basement: □None □ Partial □Full Chimneys Specify # 0 □Interior □ Exterior □Brick □Stone □Stucco ☐ Corbelled Caps □Other: 35T PORCHES/CANOPIES Form: ☐ Shed Roof □Flat Roof ☐ Hipped Roof ☐ Gable Roof □Inset ⊠Other: N/A Support: □Wood posts (plain) □Wood posts (turned) ☐ Fabricated metal ☐ Masonry pier ☐Box columns □Classical columns ☐ Tapered box supports ☐ Suspension cables ☐Suspension rods □ Spindlework □ Jigsawn trim ⊠Other: N/A ⊠Other N/A Materials: □Metal $\square$ Wood □Fabric Ancillary Buildings (specify # and type) Garage 35T Barn 35T Other: N/A Shed 35T Landscape/Site Features ⊠ Sidewalks □Drives □Well/cistern □Gardens □Other: 35T □ Terracing □Stone $\square$ Wood □ Concrete □Brick □Other materials: 35T

#### **TEXAS HISTORICAL COMMISSION** HISTORIC RESOURCES SURVEY FORM PROJECT# Local ID City FORT WORTH TARRANT County 500 Block NE.23rd Street (North Side) Address **SECTION 3 Historical Information Associated Historical Context:** □Agriculture ⊠Architecture □Arts ⊠ Commerce □ Communication □ Education □ Exploration □Health ☐ Immigration/Settlement ☐ Planning/Development □Law/Government □Military □ Natural Resources ☐ Religion/Spirituality ☐ Social/Cultural ☐ Science/Technology □Transportation ☐Other: 35T Applicable National Register (NR) Criteria: Associated with events that have made a significant contribution to the broad pattern of our history □В Associated with the lives of persons significant in our past Embodies the distinctive characteristics of a type, period or method of construction or represents the work of a $\boxtimes C$ master, or possesses high artistic value, or represents a significant and distinguishable entity whose components lack individual distinctions Has yielded, or is likely to yield, information important in prehistory of history $\Box D$ Areas of Significance: Architecture, Commerce 35T Period(s) of Significance: Up to 1962 Level of Significance: ⊠National □State □Local Integrity: ⊠Location ⊠Design **⊠Workmanship** □ Setting Integrity notes: 35T Individually Eliqible? ⊠Yes □No □Undetermined Within Potential NR District? ⊠Yes $\square$ No □Undetermined Is Property Contributing? ⊠Yes □No □Undetermined **Priority:** Staircase served as formal entrance to □Medium □Low Explain: $\boxtimes$ High (see manual for definitions) south side of Swift plant for over 50 years Other Information Is prior documentation available ⊠No □Unknown □Other □Yes Type: □HABS □Survey for this resource?

### **Ouestions?**

Documentation details

Contact Survey Coordinator History Programs Division, Texas Historical Commission 512/463-5853 history@thc.state.tx.us version 3/2013



		TEXAS HISTORIC	CAL COMMIS	SSION		
PROJECT # County Address	35T TARRANT 500 NE.23rd Street	HISTORIC RESOUR	CES SURV	Local	ID 03296849 City FORT WORTH	
SECTION 1						
Basic Inven	torv					
Current Nam		ch Stockvards				
Historic Nan		,				
Owner Infor	nation:					
Address 1	Cowtown Concessions, Inc. 01 W. Exchange Avenue exas		Status City Zip	Fort Worth 76164		
Geographic	Location: Latitude: 32	2.785846	•	Longitude:	-97.343858	
Legal Descr	ption (Lot/Block) Lot 1A	/Block 1		_		
Addition/Sub	odivision Ward-Achziger	Addition			Year 35	Τ
Property Ty	pe: □Building ⊠Structur	re □Object □Site	□District			
<b>Current Des</b>	signations:	•				
☐NR Distric	t (Is property contributing?	? □Yes □No)				
□NHL □	NR □RTHL □OTHM	I □HTC □SAL	□Local	□Other35T		
Architect: 3	5T		Builder: 3	35T		
Construction		□Actual □Estimate				
Function			<del>, , , , , , , , , , , , , , , , , , , </del>	<u>.                                    </u>		
Current Use  ☐Governme  ☐Vacant	ent ☐Healthcare ☐☐ ☐Other: 35T	Industry/Processing		ion/Culture	□Domestic □Religious	□ Educational □ Social
Historic Use			Defense		□Domestic	□Educational
<ul><li>□Governme</li><li>□Vacant</li></ul>	ent □Healthcare □ □Other: 35T	Industry/Processing	⊔Recreat	ion/Culture	□Religious	□Social
Image Infor						
Recorded by	r: KIP WRIGHT		Date	Recorded: A	UGUST 2015	
Photo Data:	ID# 35T	To: 35T	Prim	ary Image ID:	: 35T	
			Excepted Page			

#### **TEXAS HISTORICAL COMMISSION** HISTORIC RESOURCES SURVEY FORM PROJECT# Local ID 03296849 35T TARRANT County City FORT WORTH Address 500 NE.23rd Street **SECTION 2 Architectural Description** General Architectural Description: Brick wall with reinforced-concrete pilasters, concrete base and concrete caps. ☐ Additions, modifications, specify dates: □ Relocated, specify date, former location 35T and information of interest: Stylistic Influence(s) ☐Log traditional ☐Gothic Revival ☐ Pueblo Revival □ Shingle □International ☐Greek Revival ☐Romanesque Revival □Tudor Revival ☐ Spanish Colonial ☐ Post-war Modern ☐ Folk Victorian □Prairie □Ranch □Italianate □ Neo-Classical ☐ Second Empire □ Craftsman □ Commercial Style □ Colonial Revival □ Beaux Arts □Eastlake ☐ Renaissance Revival ☐Mission ☐ Art Deco □Queen Anne ☐ Exotic Revival □Monterey □Moderne □Other **Structural Details Roof Form** □Gable □Hipped □Gambrel □Shed ☐ Flat w/ parapet □Mansard □ Pyramidal Other: N/A **Roof Materials** □Wood shingles □Tile □Composition Shingles □Metal ⊠Other: N/A **Wall Materials** ⊠Brick □ Stucco □Stone ☐Wood shingles □Log ☐Terra Cotta **⊠** Concrete ☐Metal: □Wood Siding ☐ Siding: Other 35T □Glass □Asbestos □Vinyl □Other: 35T **Windows** □Fixed □ Double Hung ☐Wood Sash ☐ Metal Sash □ Casement □ Sliding ☐ Decorative Screenwork Other: N/A **Doors (Primary Entrance)** ☐Single door ☐ Double door □With transom □With sidelights ⊠Other: N/A Plan □L-plan □T-plan ☐ Modified L-plan $\square$ 2-room □ Open ☐ Center Passage □Bungalow □Shotgun ☐ Four Square □Rectangular □Irregular ⊠Other N/A □None __ Partial # of Stories: N/A □Full Basement: Chimneys Specify # 0 □Interior □ Exterior □Brick □Stone □Stucco ☐ Corbelled Caps □Other: 35T **PORCHES/CANOPIES** ☐Shed Roof ☐Flat Roof ☐ Hipped Roof ☐Gable Roof ⊠Other: N/A Form: □Inset □Wood posts (plain) □Wood posts (turned) Support: ☐ Masonry pier ☐ Fabricated metal ☐Box columns ☐ Classical columns ☐ Tapered box supports ☐ Suspension cables □Spindlework □ Jigsawn trim ⊠Other: N/A ☐ Suspension rods ⊠Other N/A □Metal □Wood □Fabric Materials: **Ancillary Buildings (specify # and type)** Garage 35T Barn 35T Shed 35T Other: N/A Landscape/Site Features **⊠**Sidewalks □Well/cistern □Gardens □Other: 35T □ Terracing □Drives □Stone $\square$ Wood □Other materials: 35T □ Concrete □Brick

#### **TEXAS HISTORICAL COMMISSION** HISTORIC RESOURCES SURVEY FORM PROJECT# Local ID 03296849 TARRANT City FORT WORTH County 500 NE.23rd Street Address **SECTION 3 Historical Information Associated Historical Context:** □Agriculture □Arts ⊠ Commerce □ Communication □ Education □ Exploration □Health ☐ Immigration/Settlement ☐ Planning/Development □Law/Government □Military □ Natural Resources ☐ Religion/Spirituality ☐ Social/Cultural ☐ Science/Technology □Transportation ☐Other: 35T Applicable National Register (NR) Criteria: Associated with events that have made a significant contribution to the broad pattern of our history □В Associated with the lives of persons significant in our past Embodies the distinctive characteristics of a type, period or method of construction or represents the work of a $\boxtimes C$ master, or possesses high artistic value, or represents a significant and distinguishable entity whose components lack individual distinctions Has yielded, or is likely to yield, information important in prehistory of history $\Box D$ Areas of Significance: Architecture, Commerce Period(s) of Significance: Up to 1962 Level of Significance: □Local **⊠**National □State ⊠Location Integrity: ⊠Design □Materials **⊠Workmanship ⊠**Setting **⊠** Association Concrete has had very serious spalling in some places. Wall is in fair to poor condition. Integrity notes: Individually Eliqible? □Yes $\boxtimes No$ □Undetermined Within Potential NR District? ⊠Yes $\square$ No □Undetermined Is Property Contributing? ⊠Yes □No □Undetermined Priority: Important visual element of historic □Medium □Low Explain: $\boxtimes$ High (see manual for definitions) streetscape. Other Information Is prior documentation available □Unknown □Other □Yes $\boxtimes No$ Type: □HABS □Survey for this resource?

## **Ouestions?**

Documentation details

Contact Survey Coordinator History Programs Division, Texas Historical Commission 512/463-5853 history@thc.state.tx.us version 3/2013



#### TEXAS HISTORICAL COMMISSION HISTORIC RESOURCES SURVEY FORM PROJECT# Local ID 00825441 City FORT WORTH TARRANT County 111 NW 24th Street Address **SECTION 1 Basic Inventory** PSP Professional Services, Inc. **Current Name** Stock Yards Station Branch Post Office Historic Name Owner Information: Name 2341 North Main LLC 35T Status Fort Worth Address 2341 N. Main Street City State Texas Zip 76164 Geographic Location: Latitude: 32.788001 Longitude: -97.349876 Legal Description (Lot/Block) Lot R3/Block 1 Addition/Subdivision M. G. Ellis Addition 35T Year

**Current Designations:**  $\boxtimes$ NR District (Is property contributing?  $\boxtimes$ Yes  $\square$ No)  $\square$ NHL  $\square$ NR  $\square$ RTHL  $\Box$ OTHM  $\Box$ HTC  $\square$ SAL □Local □Other35T Architect: A. J. Rife Construction Co. Builder: North Texas Steel Co. **Construction Date:** □ Estimated Source: Tarrant County Historic Resources Survey: Fort 1930 Worth, Near North Side and West Side, Westover Hills (1988) **Function** 

□ District

□Site

**Current Use:** □Agriculture □ Commerce/trade □Defense □ Domestic □ Educational □Government □Healthcare ☐ Industry/Processing □ Recreation/Culture Religious □ Social □Other: 35T □Vacant **Historic Use:** □Agriculture □Commerce/trade □Defense □ Domestic □ Educational ⊠Government □Healthcare ☐ Industry/Processing ☐ Recreation/Culture □ Religious □ Social □Vacant □Other: 35T

Image Information

**Property Type:** ⊠Building □Structure □Object

Recorded by: KIP WRIGHT Date Recorded: AUGUST 2015
Photo Data: ID# 35T To: 35T Primary Image ID: 35T



#### **TEXAS HISTORICAL COMMISSION** HISTORIC RESOURCES SURVEY FORM PROJECT# Local ID 00825441 35T TARRANT County City FORT WORTH Address 111 NW 24th Street **SECTION 2 Architectural Description** General Architectural Description: This 5-bay 1-story rectangular-plan brick building with 2-story rear section. Façade is completed in the Art Moderne style. 1975 ☐ Relocated, specify date, former location 35T and information of interest: Stylistic Influence(s) □Log traditional ☐Gothic Revival □ Pueblo Revival □ Shinale □International ☐Greek Revival ☐ Romanesque Revival ☐ Spanish Colonial ☐ Post-war Modern □Tudor Revival □Italianate ☐ Folk Victorian □ Neo-Classical □ Prairie □Ranch □ Craftsman □ Commercial Style ☐ Second Empire ☐ Colonial Revival ☐Beaux Arts □Eastlake ☐ Renaissance Revival ☐Mission ☐ Art Deco ☐ No Style □Queen Anne ☐ Exotic Revival □Monterey ⊠Moderne □Other **Structural Details** Roof Form □Gable □Hipped □Gambrel □Shed □Mansard □ Pyramidal Other: 35T **Roof Materials** □Wood shingles □Tile □Composition Shingles □Metal □Other: 35T Wall Materials ⊠Brick □Stucco □Stone ☐Wood shingles Log □Terra Cotta □ Concrete ☐ Siding: Other 35T ☐Metal: □Wood Siding □ Glass □Asbestos □Vinyl □Other: 35T **Windows** ⊠Fixed □ Double Hung ☐ Metal Sash □ Casement □ Decorative Screenwork □ Sliding Other: 35T **Doors (Primary Entrance)** ⊠With sidelights ⊠Single door ☐ Double door ☐With transom □Other: 35T Plan □L-plan □T-plan ☐ Modified L-plan $\square$ 2-room ☐ Center Passage □ Open □Bungalow □Shotgun □Irregular ☐ Four Square ⊠ Rectangular □Other35T # of Stories: Basement: □None □ Partial □Full Chimneys Specify # 0 □Interior □ Exterior □Brick □Stone □Stucco ☐ Corbelled Caps □Other: 35T PORCHES/CANOPIES Form: ☐ Shed Roof □Flat Roof ☐ Hipped Roof ☐ Gable Roof □Inset **⊠Other:** NONE Support: □Wood posts (plain) □Wood posts (turned) ☐ Fabricated metal ☐ Masonry pier ☐Box columns □Classical columns ☐ Tapered box supports ☐ Suspension cables ☐Suspension rods □ Spindlework □ Jigsawn trim ⊠Other: N/A Other35T Materials: □Metal $\square$ Wood □Fabric Ancillary Buildings (specify # and type) Garage 35T Barn 35T Other: N/A Shed 35T Landscape/Site Features ⊠ Sidewalks □ Drives □Well/cistern □Gardens □Other: 35T □ Terracing □Stone $\square$ Wood □ Concrete □Brick □Other materials: 35T

	TEXAS HISTORICAL COMMISSION							
		HIST	ORIC	RESOURCES SU	RVEY FO	RM		
PROJEC	CT # 35T					Local ID 0082544	1	
County	TARRANT					City FORT W		
Address	111 NW 24th Street							
SECTI								
	ical Information							
	iated Historical Conte	-		⊠ Architecture	□Arts		□Commerce	
		Education		☐ Exploration	□Hea		☐ Immigration/Settlement	
		Military		□ Natural Resource		nning/Development	☐ Religion/Spirituality	
	<u> </u>	Social/Cultural		□Transportation	□Oth	er: 35T		
	able National Register	• •		. (f) f f - (l f)	4 - 4		histor.	
⊠A	Associated with events		•		on to the br	oad pattern of our	nistory	
□В	Associated with the live	•	_	•		_		
	Embodies the distinctive							
$\boxtimes C$	master, or possesses h		ie, or re	epresents a signifi	icant and d	istinguishable enti	ty whose components	
	lack individual distinction	_	<i>.</i>					
□D	Has yielded, or is likely				story of hist	ory		
Areas 35T	of Significance:	Architecture, La	w/Gove	ernment				
	(s) of Significance:	1930-1962						
	of Significance:	⊠National		□State		ocal		
Integri				⊠Design		laterials	⊠Workmanship	
⊠Setti	•	⊠Feeling			∠ IV	latorials	Z V Olimanomp	
	ty notes:	35T		ASSOCIATION				
	lually Eligible?	□Yes	⊠No	□Undeterm	inad			
	Potential NR District?		□No	□Undeterm				
	perty Contributing?	⊠Yes	□No	□Undeterm				
Priorit						This huilding san	ved as U.S. Post Office	
	anual for definitions)	⊠High	□Med	lium □Low	Explain:		Stockyards community	
•	Information					Tor are backing c	neerly arac community	
	r documentation avail	able 🔜 🗸						
	s resource?	⊠Yes	□No	□Unknown	Тур	e: □HABS	⊠Survey □Other	
Docum	nentation details	rant County His	toric R	esources Survey:	Fort Worth	n, Near North Side	and West Side,	

# **Questions?**

Contact Survey Coordinator History Programs Division, Texas Historical Commission 512/463-5853 history@thc.state.tx.us version 3/2013

Westover Hills (1988), Site #13



		TEXAS HISTOR	RICAL COM	MISSION		
		HISTORIC RESOU	RCES SU	RVEY FORM		
PROJECT#	35T			Loca	IID 00829315	
County	TARRANT			(	City FORT WORT	TH .
Address	112 NW 24th Street					
SECTION 1						
Basic Inven	tory					
Current Nan						
Historic Nan	ne Llano Hotel					
Owner Infori						
	exas Stockyards Llar		Status			
	12 NW 24th Street #	407	City	Fort Worth		
	exas		Zip	76164	07.05000	<del>,</del>
Geographic		-		Longitude:	-97.350037	<u> </u>
Legal Descr Addition/Sub		ot 24/Block 20			Year	35T
	rpe: ⊠Building □S		□Distri	ct	i eai	301
Current Des		indicture Object Onte		Ct .		
	t (Is property contrib	outing? ⊠Yes □No)				
		OTHM □HTC □SAL	□Loca	al □Other351	-	
Architect: 3			Builde			
Construction	on Date: 1925	⊠Actual □Estima	ated Sou	ırce: Tarrant Co	unty Historic Re	sources Survey: Fort
	North Side and West	Side, Westover Hills (1988	3)			
Function						
Current Use	3	⊠Commerce/trade	□Defer		□Domestic	☐ Educational
□Governme		□Industry/Processing	□Recre	eation/Culture	□Religious	□Social
□Vacant	☐Other: 35T					
Historic Us	3	⊠Commerce/trade	□Defer	ise	□Domestic	□ Educational
□Governme		☐ Industry/Processing	□Recre	eation/Culture	□Religious	□Social
□Vacant	□Other: 35T					
Image Infor						
Recorded by				ate Recorded: A		
Photo Data:	ID# 35T	To: 35T	P	rimary Image ID	: 35T	



#### **TEXAS HISTORICAL COMMISSION** HISTORIC RESOURCES SURVEY FORM PROJECT# Local ID 00829315 35T TARRANT County City FORT WORTH Address 112 NW 24th Street **SECTION 2 Architectural Description** General Architectural Description: 2-part brick building with a 5-bay 4-story block that faces NW 24th Street and a 2-story 3-bay block to the west that fronts Ellis Street (2400 Ellis Street). The 4-story section has a corbelled cornice above the first and fourth floors, rectangular panels in the friezes. Modified for office use in 1985 ☐ Relocated, specify date, former location 35T and information of interest: Stylistic Influence(s) □Log traditional ☐Gothic Revival □ Pueblo Revival □ Shinale □International ☐Greek Revival ☐ Romanesque Revival ☐ Spanish Colonial ☐ Post-war Modern □Tudor Revival □Italianate ☐ Folk Victorian □ Neo-Classical □ Prairie □Ranch ☐ Second Empire ☐ Colonial Revival ☐Beaux Arts □ Craftsman □Eastlake ☐ Renaissance Revival ☐Mission ☐ Art Deco ☐ No Style □Queen Anne ☐ Exotic Revival □Monterey □Moderne □Other **Structural Details** Roof Form □Gable □Hipped □Gambrel □Shed □Mansard □ Pyramidal Other: 35T **Roof Materials** □Wood shingles □Tile □Composition Shingles □Metal □Other: 35T Wall Materials ⊠Brick □Stucco □Stone ☐Wood shingles Log □Terra Cotta □ Concrete ☐ Siding: Other 35T ☐Metal: □Wood Siding □ Glass □Asbestos □Vinyl □Other: 35T **Windows** □Fixed □Wood Sash □ Casement □ Decorative Screenwork □ Sliding Other: 35T **Doors (Primary Entrance)** ☐With sidelights ⊠Single door □ Double door ⊠With transom □Other: 35T Plan □L-plan □T-plan ☐ Modified L-plan $\square$ 2-room ☐ Center Passage □ Open □Bungalow □Shotgun □Irregular ☐ Four Square ⊠ Rectangular □Other35T # of Stories: 4/2 Basement: □None □ Partial □Full Chimneys Specify # 0 □Interior □ Exterior □Brick □Stone □Stucco ☐ Corbelled Caps □Other: 35T PORCHES/CANOPIES Form: ☐ Shed Roof □Flat Roof ☐ Hipped Roof ☐ Gable Roof ⊠Inset □Other: 35T Support: □Wood posts (plain) □Wood posts (turned) ☐ Fabricated metal ☐ Masonry pier ☐Box columns □Classical columns ☐ Tapered box supports ☐ Suspension cables ☐Suspension rods □ Spindlework □ Jigsawn trim □Other: 35T Other35T Materials: □Metal $\square$ Wood □Fabric Ancillary Buildings (specify # and type) Garage 35T Barn 35T Other: 35T Shed 35T Landscape/Site Features ⊠ Sidewalks □Drives □Well/cistern □Gardens □Other: 35T □ Terracing □Stone $\square$ Wood □ Concrete □Brick □Other materials: 35T

#### **TEXAS HISTORICAL COMMISSION** HISTORIC RESOURCES SURVEY FORM PROJECT# Local ID 00829315 TARRANT City FORT WORTH County 112 NW 24th Street Address **SECTION 3 Historical Information Associated Historical Context:** □Agriculture □Arts ⊠ Commerce □ Communication □ Education □ Exploration □Health ☐ Immigration/Settlement ☐ Planning/Development □Law/Government □Military □ Natural Resources ☐ Religion/Spirituality ☐ Social/Cultural ☐ Science/Technology □Transportation ☐Other: 35T Applicable National Register (NR) Criteria: Associated with events that have made a significant contribution to the broad pattern of our history $\Box B$ Associated with the lives of persons significant in our past Embodies the distinctive characteristics of a type, period or method of construction or represents the work of a master, or possesses high artistic value, or represents a significant and distinguishable entity whose components $\boxtimes C$ lack individual distinctions Has yielded, or is likely to yield, information important in prehistory of history $\Box D$ Areas of Significance: Architecture, Commerce Period(s) of Significance: 1925-1962 Level of Significance: ⊠National □State □Local ⊠Location Integrity: ⊠Design **⊠**Materials **⊠Workmanship ⊠**Setting Excellent condition with high level of integrity Integrity notes: Individually Eliqible? ⊠Yes □No □Undetermined Within Potential NR District? ⊠Yes $\square$ No □Undetermined Is Property Contributing? ⊠Yes □No □Undetermined Priority: Constructed as offices and hotel to serve □Medium □Low Explain: $\boxtimes$ High (see manual for definitions) the bustling Stockyards area Other Information Is prior documentation available ⊠Yes $\square$ No □Unknown □HABS □Other Type: ⊠Survey for this resource? Tarrant County Historic Resources Survey: Fort Worth, Near North Side and West Side,

### **Questions?**

Documentation details

Contact Survey Coordinator History Programs Division, Texas Historical Commission 512/463-5853 history@thc.state.tx.us version 3/2013

Westover Hills (1988), Site #74



#### TEXAS HISTORICAL COMMISSION HISTORIC RESOURCES SURVEY FORM PROJECT# Local ID 00892947 City FORT WORTH TARRANT County 208 NW 24th Street Address **SECTION 1 Basic Inventory** Texas Western Legends **Current Name** Historic Name 35T Owner Information: Larry White, Jr. 35T Name Status 200 Bailey Avenue #206 Fort Worth Address City State Texas Zip 76107 Geographic Location: Latitude: 32.788132 Longitude: -97.351166 Legal Description (Lot/Block) Lots 54 thru 57/Block 19 35T Addition/Subdivision Exchange Subdivision Year **Property Type:** ⊠Building □Structure □Object □ District **Current Designations:** $\square$ NR District (Is property contributing? $\square$ Yes $\square$ No) $\square$ NHL $\square$ NR $\Box$ RTHL □HTC $\square$ SAL □Local □Other35T Architect: 35T Builder: 35T **Construction Date:** Source: Tarrant County Tax Records 1948 ⊠Actual □ Estimated **Function Current Use:** □Agriculture ⊠Commerce/trade □Defense □ Domestic □ Educational □Government □Healthcare ☐ Industry/Processing ☐ Recreation/Culture ☐ Religious □Social □Other: 35T □Vacant **Historic Use:** □Agriculture ⊠Commerce/trade □Defense □Domestic □ Educational □Healthcare ☐ Industry/Processing □Government ☐ Recreation/Culture ☐ Religious □ Social □Vacant □Other: 35T Image Information KIP WRIGHT Date Recorded: AUGUST 2015 Recorded by: Photo Data: ID# 35T Primary Image ID: 35T To: 35T



#### **TEXAS HISTORICAL COMMISSION** HISTORIC RESOURCES SURVEY FORM PROJECT# Local ID 00892947 35T TARRANT City FORT WORTH County 208 NW 24th Street Address **SECTION 2 Architectural Description** General Architectural Description: 1-story, 4-bay brick building with wood siding on south and west elevations. Building has flat roof and Western-frontier fake-front facade. Tax records indicate a 1948 construction date, and old, pre-WW2 retaining wall on property suggests that there may be an historic building at the core of this Faux Frontier makeover. □ Relocated, specify date, former location 35T and information of interest: Stylistic Influence(s) □Log traditional □ Shingle ☐Gothic Revival ☐ Pueblo Revival □International ☐Greek Revival ☐ Romanesque Revival □Tudor Revival ☐ Spanish Colonial ☐ Post-war Modern □Italianate ☐ Folk Victorian ☐ Neo-Classical □ Prairie □Ranch ☐ Second Empire ☐Beaux Arts □ Craftsman □ Commercial Style ☐ Colonial Revival □Eastlake ☐ Renaissance Revival ☐Mission ☐ Art Deco ☐ No Style □Moderne ⊠Other □Queen Anne ☐ Exotic Revival □Monterey **Structural Details Roof Form** □Gable □Shed □Hipped □Gambrel □Mansard □ Pyramidal Other: 35T **Roof Materials** □Wood shingles □Tile □Composition Shingles □Metal □Other: 35T **Wall Materials** ⊠Brick □ Stucco □Stone ☐Wood shingles □Loa □Terra Cotta □ Concrete ☐Metal: ☐ Siding: Other 35T □Glass □Asbestos □Vinyl □Other: 35T Windows ⊠Fixed □ Double Hung ⊠Wood Sash ☐ Metal Sash □ Casement □ Sliding □ Decorative Screenwork Other: 35T **Doors (Primary Entrance)** ☐ Double door ⊠Single door ☐With transom □With sidelights □Other: 35T Plan □L-plan □T-plan ☐ Modified L-plan □2-room □ Open ☐ Center Passage □Bungalow □Shotgun □Irregular ☐ Four Square ⊠Rectangular □Other35T # of Stories: Basement: □None □ Partial □Full Chimneys Specify # 0 □Interior □ Exterior ☐ Corbelled Caps □Other: 35T □Brick □Stone □Stucco **PORCHES/CANOPIES** ☐Flat Roof ☐ Gable Roof Form: □Inset ☐Other: 35T Support: ⊠Wood posts (plain) □Wood posts (turned) ☐ Masonry pier ☐ Fabricated metal ☐Box columns ☐Classical columns ☐ Tapered box supports ☐ Suspension cables ☐Suspension rods □ Spindlework □ Jigsawn trim □Other: 35T Materials: ⊠Metal $\boxtimes$ Wood □Fabric □Other35T Ancillary Buildings (specify # and type) Garage 35T Barn 35T Shed 35T Other: 35T Landscape/Site Features Sidewalks □ Terracing □Drives □Well/cistern □Gardens □Other: 35T □Other materials: 35T □Stone $\square$ Wood □ Concrete □Brick

#### **TEXAS HISTORICAL COMMISSION** HISTORIC RESOURCES SURVEY FORM PROJECT# Local ID 00892947 TARRANT City FORT WORTH County 208 NW 24th Street Address **SECTION 3 Historical Information Associated Historical Context:** □Agriculture □Arts ⊠ Commerce □ Communication □ Education □ Exploration □Health ☐ Immigration/Settlement ☐ Planning/Development □Law/Government □Military □ Natural Resources ☐ Religion/Spirituality ☐ Social/Cultural ☐ Science/Technology □Transportation ☐Other: 35T Applicable National Register (NR) Criteria: Associated with events that have made a significant contribution to the broad pattern of our history $\Box B$ Associated with the lives of persons significant in our past Embodies the distinctive characteristics of a type, period or method of construction or represents the work of a $\boxtimes C$ master, or possesses high artistic value, or represents a significant and distinguishable entity whose components lack individual distinctions Has yielded, or is likely to yield, information important in prehistory of history $\Box D$ Areas of Significance: Architecture, Commerce Period(s) of Significance: N/A Level of Significance: □Local □National □State ⊠Location Integrity: □ Design □ Materials □ Workmanship Setting □ Association □ Feeling Minimal integrity due to heavy alterations Integrity notes: Individually Eliqible? □Yes $\boxtimes No$ □Undetermined Within Potential NR District? □Yes $\boxtimes N_0$ □Undetermined Is Property Contributing? □Yes $\boxtimes No$ □Undetermined **Priority:** □Medium $\boxtimes Low$ Unrecognizable as historic building □High Explain: (see manual for definitions) Other Information Is prior documentation available □Unknown □Yes $\boxtimes No$ Type: □HABS □Survey □ Other for this resource?

# **Ouestions?**

Documentation details

Contact Survey Coordinator History Programs Division, Texas Historical Commission 512/463-5853 history@thc.state.tx.us version 3/2013



ı	
Τ	
П	
X	
71	
10	
ı	
Н	
K	
Ň	
ľ	
n	
ŀ	
1	
ľ	
Ù	
Δ	
ı	
٩	
r	
N	
V	
١	
Λ	
ľ	
ç	
ς	
ľ	
n	
N	
V	

# HISTORIC RESOURCES SURVEY FORM

	11101	ONIC RESOURCES SERVET TORM	
PROJECT#	35T	Local ID	00829277
County	TARRANT	City	FORT WORTH
Address	115 NW 25th Street		

SECTION 1	
Basic Inventory	
Current Name 35T	
Historic Name 35T	
Owner Information:	
Name Wilson D. Franklin	Status 00829277
Address 2455 N. Main Street	City Fort Worth
State Texas	Zip 76164
Geographic Location: Latitude: 32.789784	Longitude: -97.349944
Legal Description (Lot/Block) Lot 13, Block 20	
Addition/Subdivision M. G. Ellis Addition	Year 35T
Property Type: □Building □Structure □Object □Site □	□District
Current Designations:	
□NR District (Is property contributing? □Yes □No)	
□NHL □NR □RTHL □OTHM □HTC □SAL	□Local □Other35T
Architect: 35T	Builder: 35T
Construction Date: 1938 ⊠Actual □Estimated	Source: Tarrant County Tax Records
Function	
Current Use: ☐ Agriculture ☐ Commerce/trade ☐	□Defense □Domestic □Educational
□Government □Healthcare □Industry/Processing □	□Recreation/Culture □Religious □Social
□Vacant □Other: 35T	Č
Historic Use: ☐ Agriculture ☐ Commerce/trade ☐	□Defense □Domestic □Educational
□Government □Healthcare □Industry/Processing □	□Recreation/Culture □Religious □Social
□Vacant □ Other: 35T	
Image Information	
Recorded by: KIP WRIGHT	Date Recorded: AUGUST 2015
Photo Data: ID# 35T To: 35T	Primary Image ID: 35T



#### **TEXAS HISTORICAL COMMISSION** HISTORIC RESOURCES SURVEY FORM PROJECT# Local ID 00829277 35T TARRANT County City FORT WORTH Address 115 NW 25th Street **SECTION 2 Architectural Description** General Architectural Description: 4-bay, 1-story commercial block with parapet roof and shed porch roof. Some bays have transoms over doors and transom lights over windows Wood-frame shed porches with metal roof. □ Relocated, specify date, former location 35T and information of interest: Stylistic Influence(s) □Log traditional ☐Gothic Revival □ Shinale ☐ Pueblo Revival □International ☐Greek Revival ☐ Romanesque Revival □Tudor Revival ☐ Spanish Colonial ☐ Post-war Modern □Italianate ☐ Folk Victorian □ Neo-Classical □ Prairie □Ranch □ Craftsman ☐ Second Empire ☐ Colonial Revival ☐Beaux Arts ☐ Commercial Style □Eastlake ☐ Renaissance Revival ☐Mission ☐ Art Deco ⊠No Style □Queen Anne ☐ Exotic Revival □Monterey □Moderne □Other **Structural Details** Roof Form □Gable □Hipped □Gambrel □ Shed □Mansard □ Pyramidal Other: 35T **Roof Materials** □Wood shingles □Tile □Composition Shingles □Metal □Other: 35T **Wall Materials** ⊠Brick ⊠Stucco □Stone ☐Wood shingles Log □Terra Cotta □ Concrete ☐ Siding: Other 35T ☐Metal: □Wood Siding □ Glass □Asbestos □Vinyl □Other: 35T **Windows** ⊠Fixed □ Double Hung □ Casement □ Decorative Screenwork □ Sliding Other: 35T **Doors (Primary Entrance)** ☐With sidelights ⊠Single door ☐ Double door ⊠With transom □Other: 35T Plan □L-plan □T-plan ☐ Modified L-plan $\square$ 2-room ☐ Center Passage □ Open □Bungalow □Shotgun □Irregular ☐ Four Square ⊠ Rectangular □Other35T # of Stories: Basement: □None □ Partial □Full Chimneys Specify # 0 □Interior □ Exterior □Brick □Stone □Stucco ☐ Corbelled Caps □Other: 35T PORCHES/CANOPIES Form: Shed Roof ☐Flat Roof ☐ Hipped Roof ☐ Gable Roof □Inset □Other: 35T Support: ⊠Wood posts (plain) □Wood posts (turned) ☐ Fabricated metal ☐ Masonry pier ☐Box columns □Classical columns ☐ Tapered box supports ☐ Suspension cables ☐Suspension rods □ Spindlework □ Jigsawn trim □Other: 35T Other35T Materials: ⊠Metal $\boxtimes \mathsf{Wood}$ □Fabric Ancillary Buildings (specify # and type) Garage 35T Barn 35T Other: 35T Shed 35T Landscape/Site Features ⊠ Sidewalks □ Drives □Well/cistern □Gardens □Other: 35T □ Terracing □Stone $\square$ Wood □ Concrete □Brick □Other materials: 35T

#### **TEXAS HISTORICAL COMMISSION** HISTORIC RESOURCES SURVEY FORM PROJECT# Local ID 00829277 TARRANT City FORT WORTH County Address 115 NW 25th Street **SECTION 3 Historical Information Associated Historical Context:** □Agriculture □Arts □ Communication □ Education □ Exploration □Health ☐ Immigration/Settlement ☐ Planning/Development □Law/Government □Military □ Natural Resources ☐ Religion/Spirituality ☐ Social/Cultural ☐ Science/Technology □Transportation ☐Other: 35T Applicable National Register (NR) Criteria: Associated with events that have made a significant contribution to the broad pattern of our history $\Box B$ Associated with the lives of persons significant in our past Embodies the distinctive characteristics of a type, period or method of construction or represents the work of a master, or possesses high artistic value, or represents a significant and distinguishable entity whose components $\boxtimes C$ lack individual distinctions Has yielded, or is likely to yield, information important in prehistory of history $\Box D$ Areas of Significance: Architecture, Commerce Period(s) of Significance: 1938-1962 Level of Significance: **⊠**National □State □Local Integrity: ⊠Location **⊠**Materials Building has fair level of integrity Integrity notes: Individually Eliqible? □Yes $\boxtimes No$ □Undetermined Within Potential NR District? ⊠Yes $\square$ No □Undetermined Is Property Contributing? ⊠Yes □No □Undetermined Facade has received substantial **Priority:** ⊠High □Medium Low Explain: alterations, but building retains historic (see manual for definitions) character Other Information Is prior documentation available □Yes $\boxtimes No$ □Unknown Type: □HABS □Survey □Other

### **Questions?**

for this resource?

Documentation details

Contact Survey Coordinator History Programs Division, Texas Historical Commission 512/463-5853 history@thc.state.tx.us version 3/2013



<b>TFXAS</b>	HISTORICAL	COMMISSION	

HIST	ΓOR	IC I	RESO	URCES	SSURV	EY FORN

HISTORIC RESOURCES SURVEY FORM						
PROJECT#	35T	Local ID	06248403			
County	TARRANT	City	FORT WORTH			
Address	300 NW 26th Street					

SECTION 1					
Basic Inventory					
Current Name 35T					
Historic Name 35T					
Owner Information:					
Name City of Fort Worth Status 35T					
Address 1000 Throckmorton Street City Fort Worth					
State Texas Zip 76102					
Geographic Location: Latitude: 32.790165 Longitude: -97.347246					
Legal Description (Lot/Block) Lot A/Block 10R					
Addition/Subdivision Fort Worth Stockyards Co. Subdivision Year 35T					
Property Type: ⊠Building □Structure □Object □Site □District					
Current Designations:					
⊠NR District (Is property contributing? □Yes ⊠No)					
□NHL □NR □RTHL □OTHM □HTC □SAL □Local □Other35T					
Architect: 35T Builder: 35T					
Construction Date: 1975 ⊠Actual □Estimated Source: Tarrant County Tax Records					
Function					
Current Use: ☐ Agriculture ☐ Commerce/trade ☐ Defense ☐ Domestic ☐ Educat	ional				
□Government □Healthcare □Industry/Processing □Recreation/Culture □Religious □Social					
□Vacant □Other: 35T					
Historic Use: ☐ Agriculture ☐ Commerce/trade ☐ Defense ☐ Domestic ☐ Educat	ional				
□Government □Healthcare □Industry/Processing □Recreation/Culture □Religious □Social					
□Vacant □Other: 35T					
Image Information					
Recorded by: KIP WRIGHT Date Recorded: AUGUST 2015					
Photo Data: ID# 35T To: 35T Primary Image ID: 35T					



#### **TEXAS HISTORICAL COMMISSION** HISTORIC RESOURCES SURVEY FORM PROJECT# Local ID 06248403 35T TARRANT City FORT WORTH County Address 300 NW 26th Street **SECTION 2 Architectural Description** General Architectural Description: 1-story 3-bay stuccoed concrete-block garage. Gabled roof with concrete parapet. ☐ Additions, modifications, specify dates: 35T □ Relocated, specify date, former location 35T and information of interest: Stylistic Influence(s) ☐Log traditional ☐Gothic Revival ☐ Pueblo Revival □ Shingle □International ☐Greek Revival ☐Romanesque Revival □Tudor Revival ☐ Spanish Colonial ☐ Post-war Modern ☐ Folk Victorian □Prairie □Ranch □Italianate □ Neo-Classical ☐ Second Empire □Colonial Revival □ Craftsman □ Commercial Style □ Beaux Arts □Eastlake ☐ Renaissance Revival ☐Mission ☐ Art Deco □Queen Anne ☐ Exotic Revival □Monterey □Moderne □Other **Structural Details Roof Form** □Gable □Hipped □Gambrel □Shed ☐ Flat w/ parapet □Mansard □ Pyramidal Other: Gabled with parapet **Roof Materials** ☐Wood shingles □Tile □Composition Shingles ⊠Metal □Other: 35T **Wall Materials** □Brick □Stucco □Stone ☐Wood shingles □Log ☐Terra Cotta **⊠** Concrete ☐ Siding: Other 35T ☐Metal: ☐Wood Siding □Glass □Asbestos □Vinyl □Other: 35T Windows □Fixed □ Double Hung ☐Wood Sash ☐ Metal Sash □ Casement □ Sliding ☐ Decorative Screenwork Other: NONE **Doors (Primary Entrance)** Single door ☐ Double door ☐With transom □With sidelights □Other: 35T Plan □L-plan □T-plan ☐ Modified L-plan $\square$ 2-room □ Open ☐ Center Passage □Bungalow □Shotgun □Irregular ☐Four Square ⊠Rectangular □Other35T __ Partial # of Stories: □Full Basement: □None 1 Chimneys Specify # 0 □Interior □ Exterior □Brick □Stone □Stucco ☐ Corbelled Caps □Other: 35T **PORCHES/CANOPIES** ☐Shed Roof ☐Flat Roof ☐ Hipped Roof ☐Gable Roof ⊠Other: NONE Form: □Inset □Wood posts (turned) Support: ☐Wood posts (plain) ☐ Masonry pier ☐ Fabricated metal ☐Box columns ☐ Classical columns ☐ Tapered box supports ☐ Suspension cables □Spindlework □ Jigsawn trim ⊠Other: N/A ☐ Suspension rods ⊠Other N/A □Metal □Wood □Fabric Materials: **Ancillary Buildings (specify # and type)** Garage 35T Barn 35T Shed 35T Other: 35T Landscape/Site Features □ Sidewalks □Well/cistern □Gardens □Other: 35T □ Terracing □Drives □Stone □Other materials: 35T $\square$ Wood □ Concrete □Brick

Landscape Notes: Adjacent concrete retaining wall was poured with 2x4 forms, suggesting pre-1941 construction

#### **TEXAS HISTORICAL COMMISSION** HISTORIC RESOURCES SURVEY FORM PROJECT# Local ID 06248403 TARRANT City FORT WORTH County 300 NW 26th Street Address **SECTION 3 Historical Information Associated Historical Context:** □Agriculture □Arts ⊠ Commerce □ Communication □ Education □ Exploration □Health ☐ Immigration/Settlement ☐ Planning/Development □Law/Government □Military □ Natural Resources ☐ Religion/Spirituality ☐ Social/Cultural ☐ Science/Technology □Transportation ☐Other: 35T Applicable National Register (NR) Criteria: Associated with events that have made a significant contribution to the broad pattern of our history $\Box B$ Associated with the lives of persons significant in our past Embodies the distinctive characteristics of a type, period or method of construction or represents the work of a $\boxtimes C$ master, or possesses high artistic value, or represents a significant and distinguishable entity whose components lack individual distinctions Has yielded, or is likely to yield, information important in prehistory of history $\Box D$ Areas of Significance: 35T Period(s) of Significance: 35T Level of Significance: **⊠**National □State □Local Integrity: ⊠Location ⊠Design **⊠Workmanship** Setting Integrity notes: 35T Individually Eliqible? □Yes $\boxtimes No$ □Undetermined Within Potential NR District? ⊠Yes $\square$ No □Undetermined Is Property Contributing? □Yes $\boxtimes No$ □Undetermined **Priority:** □Medium $\boxtimes Low$ Explain: 35T □High (see manual for definitions) Other Information Is prior documentation available □Yes $\boxtimes No$ □Unknown Type: □HABS □Survey □ Other for this resource?

## **Ouestions?**

Documentation details

Contact Survey Coordinator History Programs Division, Texas Historical Commission 512/463-5853 history@thc.state.tx.us version 3/2013



#### TEXAS HISTORICAL COMMISSION HISTORIC RESOURCES SURVEY FORM PROJECT# Local ID City FORT WORTH TARRANT County Address 2500 Block Rodeo Plaza **SECTION 1 Basic Inventory Current Name** Rodeo Plaza Historic Name Rodeo Plaza Owner Information: City of Fort Worth 35T Name Status Address 1000 Thockmorton Street Fort Worth City 76101 State Texas Zip Geographic Location: Latitude: 32.790758 Longitude: -97.348418 Public right-of-way Legal Description (Lot/Block) Addition/Subdivision 35T Year **Property Type:** □Building □Structure ⊠Object □Site □ District **Current Designations:** $\boxtimes$ NR District (Is property contributing? $\square$ Yes $\boxtimes$ No) $\square$ NHL $\square$ NR $\square$ RTHL $\Box$ HTC $\square$ SAL □Local □Other35T Architect: 35T Builder: 35T Construction Date: 35T □Actual □Estimated Source: **Function Current Use:** □Agriculture □ Commerce/trade □Defense □Domestic □ Educational □Government □Healthcare ☐ Industry/Processing ☐ Recreation/Culture ☐ Religious □ Social □Vacant ⊠Other: 35T □ Commerce/trade □Defense Domestic □ Educational **Historic Use:** □Agriculture □Government □Healthcare ☐ Industry/Processing ☐ Recreation/Culture □Religious □ Social □Vacant ⊠Other: 35T **Image Information** KIP WRIGHT Date Recorded: AUGUST 2015 Recorded by: Photo Data: ID# 35T To: 35T Primary Image ID: 35T

#### **TEXAS HISTORICAL COMMISSION** HISTORIC RESOURCES SURVEY FORM PROJECT# Local ID 35T TARRANT City FORT WORTH County Address Rodeo Plaza **SECTION 2 Architectural Description** General Architectural Description: Large public plaza with entrance gate (resembling historic E. Exchange Street entrance gate) and drive with brick pavers that circle around concrete fountain with flagpole. ☐ Additions, modifications, specify dates: 35T ☐ Relocated, specify date, former location 35T and information of interest: Stylistic Influence(s) □Log traditional ☐Gothic Revival ☐ Pueblo Revival □ Shinale □International ☐Greek Revival ☐ Romanesque Revival ☐ Spanish Colonial ☐ Post-war Modern □Tudor Revival □Italianate ☐ Folk Victorian □ Neo-Classical □ Prairie □Ranch ☐ Second Empire ☐ Colonial Revival ☐Beaux Arts □ Craftsman ☐ Commercial Style □Eastlake ☐ Renaissance Revival ☐Mission ☐ Art Deco ⊠No Style □Queen Anne ☐ Exotic Revival □Monterey □Moderne □Other **Structural Details** Roof Form ☐ Flat w/ parapet □Gable □Hipped □Gambrel □Shed □Mansard □ Pyramidal Other: N/A **Roof Materials** □Wood shingles □Tile □Composition Shingles □Metal ⊠Other: N/A Wall Materials □Brick □Stucco □Stone ☐Wood shingles Log □Terra Cotta □ Concrete ☐ Siding: Other 35T ☐Metal: □Wood Siding □ Glass □Asbestos □Vinyl ⊠Other: N/A Windows □Fixed □ Double Hung ☐Wood Sash ☐ Metal Sash □ Casement □ Decorative Screenwork □ Sliding Other: N/A **Doors (Primary Entrance)** ☐Single door ☐ Double door □With sidelights □With transom ⊠Other: N/A Plan □L-plan □T-plan ☐ Modified L-plan $\square$ 2-room □Open ☐ Center Passage □Bungalow □Shotgun □Irregular ☐ Four Square □Rectangular ⊠Other N/A # of Stories: N/A □None Basement: □ Partial □Full Chimneys Specify # □Interior □ Exterior □Brick □Stone □Stucco ☐ Corbelled Caps ⊠Other: N/A PORCHES/CANOPIES Form: ☐ Shed Roof ☐Flat Roof ☐ Hipped Roof ☐ Gable Roof □Inset ⊠Other: N/A Support: □Wood posts (plain) □Wood posts (turned) ☐ Fabricated metal ☐ Masonry pier ☐Box columns □Classical columns ☐ Tapered box supports ☐ Suspension cables ☐Suspension rods □ Spindlework □ Jigsawn trim ⊠Other: N/A Materials: □Metal $\square$ Wood □Fabric ⊠Other N/A Ancillary Buildings (specify # and type) Garage 35T Barn 35T Other: 35T Shed 35T Landscape/Site Features ⊠ Sidewalks ⊠Drives □Well/cistern □Gardens □Other: 35T □ Terracing □Stone $\square$ Wood □ Concrete □Brick ⊠Other materials: Fountain with flagpole

TEXAS HISTORICAL COMMISSION					
	HISTORI	C RESOURCES SURV	EY FORM		
PROJECT # 35T			Local ID		
County TARRANT			City FORT W	ORTH	
Address Rodeo Plaza					
SECTION 3					
Historical Information					
Associated Historical Context	•	⊠Architecture	□Arts	☐ Commerce	
	Education	□Exploration	□Health	☐Immigration/Settlement	
	Military	□Natural Resources	□Planning/Development	☐Religion/Spirituality	
O,	Social/Cultural	□Transportation	☐Other: 35T		
Applicable National Register (					
			o the broad pattern of our	history	
□B Associated with the lives	of persons signific	ant in our past			
Embodies the distinctive	characteristics of a	a type, period or metho	d of construction or repre	sents the work of a	
⊠C master, or possesses high	gh artistic value, or	represents a significar	nt and distinguishable enti	ty whose components	
lack individual distinction	S				
□D Has yielded, or is likely to	o yield, information	important in prehistory	y of history		
Areas of Significance: Ar	chitecture				
35T					
Period(s) of Significance:	N/A				
Level of Significance:	□National	□State	□Local		
Integrity:	⊠Location	⊠Design	⊠Materials	⊠Workmanship	
⊠Setting	⊠Feeling	⊠Association		•	
Integrity notes:	Area is in excelle	ent condition			
Individually Eligible?	□Yes ⊠No		d		
Within Potential NR District?	⊠Yes □No				
Is Property Contributing?	□Yes ⊠No				
Priority:		- Ondetermine			
(see manual for definitions)	□High □Me	edium ⊠Low Ex	plain: Non-historic plaz	a	
Other Information	nle				
	ole □Yes ⊠N	lo □Unknown	Type: □HABS	□Survey □Other	

# **Questions?**

Contact Survey Coordinator History Programs Division, Texas Historical Commission 512/463-5853 history@thc.state.tx.us version 3/2013



#### TEXAS HISTORICAL COMMISSION HISTORIC RESOURCES SURVEY FORM PROJECT# Local ID 03182487 City FORT WORTH County 2517 Rodeo Plaza (formerly 2445 N. Commerce Street) Address **SECTION 1 Basic Inventory** La Plaza **Current Name** Merchants Exhibits Building/Frank Kent Motor Co. Historic Name Owner Information: **Exhibits Building Partnership** Status 35T Name Haltom City Address 4324 Garland Drive City State Texas Zip 76117 Geographic Location: Latitude: 32.789946 Longitude: -97.348165 Legal Description (Lot/Block) Lots 4 and 5 35T Addition/Subdivision Truckers Subdivision Year **Property Type:** ⊠Building □Structure □Object □Site □ District **Current Designations:** $\boxtimes$ NR District (Is property contributing? $\boxtimes$ Yes $\square$ No) $\square$ NHL $\square$ NR □RTHL $\Box$ OTHM □HTC $\square$ SAL □Local □Other35T Architect: 35T Builder: 35T **Construction Date:** ⊠Estimated Source: Tarrant County Historic Resources Survey: Fort 1921 □Actual Worth, Near North Side and West Side, Westover Hills (1988) **Function Current Use:** □Agriculture □ Commerce/trade □Defense □ Domestic □ Educational □Government □Healthcare ☐ Industry/Processing ☐ Recreation/Culture Religious □ Social □Other: 35T □Vacant **Historic Use:** ⊠Agriculture ⊠Commerce/trade □Defense □ Domestic □ Educational □Government □Healthcare ☐ Industry/Processing ☐ Recreation/Culture ☐ Religious □ Social □Vacant □Other: 35T Image Information Recorded by: KIP WRIGHT Date Recorded: AUGUST 2015 Photo Data: ID# 35T To: 35T Primary Image ID: 35T



#### TEXAS HISTORICAL COMMISSION HISTORIC RESOURCES SURVEY FORM PROJECT# Local ID 03182487 35T TARRANT City FORT WORTH County 2517 Rodeo Plaza (formerly 2445 N. Commerce Street) Address **SECTION 2 Architectural Description** General Architectural Description: 1-story Mission Revival style with round-arch windows and Mission-style parapets. Fanlights over doors and windows. Some windows are flanked with serpentine pilasters. Concrete plaques of Castile and Leon coat-of-arms and flower motifs adorn frieze. A portion of the building that was constructed over Marine Creek was damaged in 1942 by a major flood and subsequently demolished. ☐ Relocated, specify date, former location 35T and information of interest: Stylistic Influence(s) □Log traditional □ Shingle ☐Gothic Revival □ Pueblo Revival □International ☐Greek Revival ☐Romanesque Revival ☐Tudor Revival ☐ Post-war Modern ☐ Folk Victorian □ Prairie □Italianate □ Neo-Classical Ranch ☐ Second Empire □Colonial Revival ☐Beaux Arts □ Craftsman □Commercial Style ☐ Art Deco ☐ No Style □Eastlake ☐ Renaissance Revival ⊠Mission □ Queen Anne ☐ Exotic Revival □Monterey □Moderne □Other **Structural Details Roof Form** □Gable □Hipped □Gambrel □Shed □Mansard □ Pyramidal Other: 35T **Roof Materials** ☐Wood shingles □Tile □Composition Shingles □Metal □Other: 35T **Wall Materials** □Brick □Terra Cotta ⊠Stucco □Stone ☐Wood shingles □Log □ Concrete ☐Metal: ☐Wood Siding ☐ Siding: Other 35T □Glass □Asbestos □VinvI □Other: 35T Windows ⊠Casement ⊠Fixed ☐Wood Sash ⊠Metal Sash □ Double Hung □ Sliding □ Decorative Screenwork Other: 35T **Doors (Primary Entrance)** □Other: Fanlights above doors. Heavy door ☐Single door ⊠ Double door □With transom □With sidelights shutters Plan □L-plan □T-plan ☐ Modified L-plan □2-room □ Open ☐ Center Passage □Bungalow □Shotgun ⊠Irregular ☐Four Square □Rectangular □Other35T # of Stories: Basement: □None □Partial □Full Chimneys Specify # 0 □ Interior □ Exterior □Brick □Stone □Stucco ☐ Corbelled Caps □Other: 35T PORCHES/CANOPIES ☐ Hipped Roof ⊠Other: NONE Form: ☐Shed Roof ☐Flat Roof ☐ Gable Roof □Inset □Wood posts (turned) Support: □Wood posts (plain) ☐ Masonry pier ☐ Fabricated metal ☐Box columns ☐ Classical columns ☐ Tapered box supports ☐ Suspension cables ☐Suspension rods □ Spindlework □ Jigsawn trim ⊠Other: N/A Materials: □Fabric ⊠Other N/A □Metal $\square$ Wood Ancillary Buildings (specify # and type) Garage 35T Barn 35T Shed 35T Other: 35T Landscape/Site Features

Sidewalks

Landscape Notes: 35T

□Stone

□ Terracing

 $\square$ Wood

□ Drives

□ Concrete

□Well/cistern

□Brick

□Gardens

□Other materials: 35T

□Other: 35T

#### **TEXAS HISTORICAL COMMISSION** HISTORIC RESOURCES SURVEY FORM PROJECT# Local ID 03182487 TARRANT City FORT WORTH County 2517 Rodeo Plaza (formerly 2445 N. Commerce Street) Address **SECTION 3 Historical Information Associated Historical Context:** ⊠Agriculture ⊠Architecture □Arts ⊠ Commerce □ Communication □ Education □ Exploration □Health ☐ Immigration/Settlement ☐ Planning/Development □Law/Government □Military □ Natural Resources ☐ Religion/Spirituality ☐ Social/Cultural ☐ Science/Technology □Transportation ☐Other: 35T Applicable National Register (NR) Criteria: Associated with events that have made a significant contribution to the broad pattern of our history $\Box B$ Associated with the lives of persons significant in our past Embodies the distinctive characteristics of a type, period or method of construction or represents the work of a master, or possesses high artistic value, or represents a significant and distinguishable entity whose components $\boxtimes C$ lack individual distinctions $\Box D$ Has yielded, or is likely to yield, information important in prehistory of history Areas of Significance: Agriculture, Architecture, Commerce Period(s) of Significance: 1921 to 1962 Level of Significance: **⊠**National □State □Local Integrity: ⊠Location ⊠Design **⊠Workmanship ⊠** Association □ Setting The exterior has a high level of integrity, and the interior has many intact features Integrity notes: Individually Eliqible? ⊠Yes □No □Undetermined Within Potential NR District? ⊠Yes $\square$ No □Undetermined Is Property Contributing? ⊠Yes □No □Undetermined Priority: □Medium □Low Significant structure in Stockyards history $\boxtimes$ High Explain: (see manual for definitions) Other Information Is prior documentation available ⊠Yes $\square$ No □Unknown □HABS Type: ⊠Survey □ Other for this resource?

Tarrant County Historic Resources Survey: Fort Worth, Near North Side and West Side,

### **Ouestions?**

Documentation details

Contact Survey Coordinator History Programs Division, Texas Historical Commission 512/463-5853 history@thc.state.tx.us version 3/2013

Westover Hills (1988), Site #61



# TEXAS HISTORICAL COMMISSION

# HISTORIC RESOURCES SURVEY FORM

motoric resources server form					
PROJECT #	35T	Local ID	04873971		
County	TARRANT	City	FORT WORTH		
Address	2520 Rodeo Plaza (formerly 2520 N. Commerce Street)				

A=A=IANI 4					
SECTION 1					
Basic Inventory					
Current Name Billy Bob's	Гexas				
Historic Name Cattle Exhib	oit Building				
Owner Information:					
Name Stockyards 2000		Status	35T		
Address 436 Haltom Road		City	Fort Worth		
State Texas		Zip	76117		
Geographic Location: Latitud	e: 32.791111		Longitude:	-97.34811	10
Legal Description (Lot/Block)l	_ot 2A			,	
Addition/Subdivision Trucker S	ubdivision			Year	35T
Property Type: ⊠Building □S	tructure □Object □Site	□Distric	et		
<b>Current Designations:</b>	•				
⊠NR District (Is property contrib	outing? ⊠Yes □No)				
□NHL □NR □RTHL ⊠OTHM □HTC □SAL □Local □Other35T					
Architect: 35T Builder: Thomas S. Byrne					
Construction Date: 1936 □ Actual □ Estimated Source: Tarrant County Historic Resources Survey: Fort					
Worth, Near North Side and West Side, Westover Hills (1988), #62					
Function					
Current Use:   ☐ Agriculture	□Commerce/trade	□Defen	se	□Domestic	□Educational
□Government □Healthcare	□ Industry/Processing	⊠Recre	ation/Culture	□Religious	□Social
□Vacant □Other: 35T	,			J	
Historic Use: ⊠Agriculture	⊠Commerce/trade	□Defen	se	□Domestic	□Educational
☐Government ☐Healthcare	□ Industry/Processing	⊠Recre	ation/Culture	□Religious	□Social
□Vacant □Other: 35T					
Image Information					
Recorded by: KIP WRIGHT		Da	ate Recorded: A	UGUST 2015	
Photo Data: ID# 35T	o Data: ID# 35T To: 35T Primary Image ID: 35T				



#### TEXAS HISTORICAL COMMISSION HISTORIC RESOURCES SURVEY FORM Local ID 04873971 PROJECT# 35T TARRANT County City FORT WORTH 2520 Rodeo Plaza (formerly 2520 N. Commerce Street) Address **SECTION 2 Architectural Description** General Architectural Description: Large, 1-story, reinforced-concrete Art Moderne building features a tower on the north side. The tower has a flat, parapet roof with large, round-arch, metal windows. The building also has quoins. The south portion of the building, which had a tower matching the tower on the north side of the building, was demolished after 1940 ☐ Relocated, specify date, former location 35T and information of interest: Stylistic Influence(s) □Log traditional □ Shingle ☐Gothic Revival ☐ Pueblo Revival □International ☐Greek Revival ☐ Romanesque Revival □Tudor Revival ☐ Spanish Colonial ☐ Post-war Modern □Italianate ☐ Folk Victorian □ Neo-Classical □Prairie □Ranch □ Craftsman □ Commercial Style ☐ Second Empire □ Colonial Revival □ Beaux Arts □ Fastlake ☐Renaissance Revival ☐ Mission ☐ Art Deco ☐ No Style □ Queen Anne ☐ Exotic Revival □Monterey ⊠Moderne □ Other **Structural Details Roof Form** □Gable $\square$ Gambrel □Hipped □Shed □Mansard □ Pyramidal Other: 35T **Roof Materials** ☐Wood shingles □Tile □Composition Shingles □Metal □Other: 35T **Wall Materials** □Brick □Stucco □Stone ☐Wood shingles □Log ☐Terra Cotta **⊠**Concrete ☐ Siding: Other 35T ☐Metal: □Wood Siding □Glass □Asbestos □VinvI □Other: 35T Windows □Fixed □ Double Hung □Wood Sash ⊠Metal Sash **⊠**Casement ☐ Decorative Screenwork Other: Metal frames and muntins □ Sliding **Doors (Primary Entrance)** ☐Single door ⊠ Double door ☐With sidelights ☐With transom □Other: 35T Plan □L-plan □T-plan ☐ Modified L-plan □2-room □ Open □ Center Passage Bungalow □Shotgun □Irregular ☐ Four Square ⊠Rectangular □Other35T # of Stories: Basement: □None □ Partial □Full Chimnevs Specify # 0 □Interior □ Exterior □Other: 35T □Brick □Stone □ Stucco ☐ Corbelled Caps **PORCHES/CANOPIES** Form: ☐Shed Roof ☐Flat Roof ☐ Hipped Roof ☐Gable Roof □Inset Support: □Wood posts (plain) □Wood posts (turned) ☐ Masonry pier ☐Box columns ☐ Classical columns ☐ Tapered box supports ☐ Suspension cables ☐Suspension rods ☐ Spindlework □ Jigsawn trim □Other: 35T Materials: □Wood ⊠Fabric □Other35T □Metal Ancillary Buildings (specify # and type) Other: Covered corral for livestock on south Garage 35T Shed 35T Barn 35T side Landscape/Site Features

**⊠**Sidewalks

Landscape Notes: 35T

□Stone

□Terracing

 $\square$ Wood

□ Drives

□ Concrete

□Well/cistern

□Brick

□Gardens

□ Other materials: 35T

□Other: 35T

### **TEXAS HISTORICAL COMMISSION** HISTORIC RESOURCES SURVEY FORM PROJECT# Local ID 04873971 TARRANT City FORT WORTH County 2520 Rodeo Plaza (formerly 2520 N. Commerce Street) Address **SECTION 3 Historical Information Associated Historical Context:** ⊠Agriculture ⊠Architecture □Arts ⊠ Commerce □ Communication □ Education □ Exploration □Health ☐ Immigration/Settlement ☐ Planning/Development □Law/Government □Military □ Natural Resources ☐ Religion/Spirituality ☐ Social/Cultural ☐ Science/Technology □Transportation ☐Other: 35T Applicable National Register (NR) Criteria: Associated with events that have made a significant contribution to the broad pattern of our history $\Box B$ Associated with the lives of persons significant in our past Embodies the distinctive characteristics of a type, period or method of construction or represents the work of a master, or possesses high artistic value, or represents a significant and distinguishable entity whose components $\boxtimes C$ lack individual distinctions $\Box D$ Has yielded, or is likely to yield, information important in prehistory of history Areas of Significance: 35T 35T Period(s) of Significance: 1936 to 1962 Level of Significance: **⊠**National □State □Local Integrity: ⊠Location ⊠Design **⊠Workmanship** □ Setting Interior has been significantly altered, but exterior is mostly intact Integrity notes: Individually Eliqible? ⊠Yes □No □Undetermined Within Potential NR District? ⊠Yes $\square$ No □Undetermined Is Property Contributing? ⊠Yes □No □Undetermined **Priority:** □Medium □Low Explain: Landmark building in Stockyards area $\boxtimes$ High (see manual for definitions) Other Information Is prior documentation available ⊠Yes □No □Unknown □HABS Type: ⊠Survey □ Other for this resource?

Tarrant County Historic Resources Survey: Fort Worth, Near North Side and West Side,

# **Questions?**

Contact Survey Coordinator History Programs Division, Texas Historical Commission 512/463-5853

Westover Hills (1988), Site #62

history@thc.state.tx.us

Documentation details

version 3/2013



### TEXAS HISTORICAL COMMISSION HISTORIC RESOURCES SURVEY FORM PROJECT# Local ID 06647774 TARRANT FORT WORTH County City Address 2525 Rodeo Plaza **SECTION 1 Basic Inventory Current Name** Billy Bob's Texas - The 81 Club Historic Name Owner Information: Stockyards 2000 35T Name Status 436 Haltom Road Fort Worth Address City State Texas Zip 76117 Geographic Location: Latitude: 32.791118 Longitude: -97.348571 Lot 6-R-1 Legal Description (Lot/Block) Addition/Subdivision Truckers Subdivision 35T Year **Property Type:** ⊠Building □Structure □Object □ District **Current Designations:** $\boxtimes$ NR District (Is property contributing? $\square$ Yes $\boxtimes$ No) $\square$ NHL $\square$ NR $\square$ RTHL $\Box$ OTHM $\Box$ HTC $\square$ SAL □Local □Other35T Architect: 35T Builder: 35T Source: Tarrant County Tax Records Construction Date: 1986 □Actual □ Estimated **Function Current Use:** □Agriculture ⊠Commerce/trade □Defense □Domestic □ Educational □Government □Healthcare ☐ Industry/Processing ⊠ Recreation/Culture □ Religious □ Social □Vacant □Other: 35T ⊠Commerce/trade □Defense Domestic □ Educational **Historic Use:** □Agriculture □Government □Healthcare ☐ Industry/Processing ⊠ Recreation/Culture □Religious □ Social □Vacant □Other: 35T **Image Information** KIP WRIGHT Date Recorded: AUGUST 2015 Recorded by:




Photo Data:

ID# 35T

### TEXAS HISTORICAL COMMISSION HISTORIC RESOURCES SURVEY FORM PROJECT# 35T Local ID 06647774 County TARRANT City FORT WORTH Address 2525 Rodeo Plaza **SECTION 2 Architectural Description** General Architectural Description: Large, multi-block masonry building with linear layout located between N. Main Street and Rodeo Plaza. Entrance features large arcaded 3-bay entry front porch with Mission-style parapet roof, flanked on both sides by large 1-story porches with hipped roofs covered with concrete tile. North and west sides of building have diamondpattern brick work. ☐ Additions, modifications, specify dates: 35T ☐ Relocated, specify date, former location 35T and information of interest: Stylistic Influence(s) □Log traditional □Shingle ☐Gothic Revival ☐ Pueblo Revival □International ☐Greek Revival ☐ Romanesque Revival □Tudor Revival ☐ Spanish Colonial ☐ Post-war Modern ☐ Folk Victorian □Prairie □Italianate □ Neo-Classical □Ranch ☐ Second Empire □ Colonial Revival ☐Beaux Arts □ Craftsman □ Commercial Style □Eastlake ☐ Renaissance Revival ☐ Art Deco ☐No Style ⊠ Mission □Other □Queen Anne □ Exotic Revival ☐ Monterey □Moderne **Structural Details** Roof Form □Gable Hipped □Gambrel □Shed □Mansard □ Pyramidal Other: 35T **Roof Materials** ☐ Composition Shingles ☐Wood shingles □Tile □Metal □Other: 35T **Wall Materials** ⊠Brick □Stucco □Stone ☐Terra Cotta □ Concrete ☐Wood shingles □Log ⊠Wood Siding ☐ Siding: Other 35T □Glass □Vinyl ☐Metal: □Asbestos □Other: 35T Windows ⊠ Fixed □ Double Hung □Wood Sash ⊠Metal Sash **⊠**Casement □Slidina □ Decorative Screenwork Other: 35T **Doors (Primary Entrance)** ⊠ Double door Single door □With transom □With sidelights □Other: 35T Plan □L-plan □T-plan ☐ Modified L-plan □2-room □ Open ☐ Center Passage □Bungalow ☐ Shotgun ⊠Irregular ☐ Four Square □Rectangular □Other35T # of Stories: □Partial Basement: □None □Full Chimnevs Specify # 0 □Interior □ Exterior □Brick □Stone □Stucco ☐ Corbelled Caps □Other: **PORCHES/CANOPIES** Form: ⊠Shed Roof ☐Flat Roof ⊠Hipped Roof ⊠Gable Roof ⊠Inset ☐Other: Stoop ☐Masonry pier Support: ⊠Wood posts (plain) □Wood posts (turned) ☐Box columns ☐ Tapered box supports ☐ Classical columns ☐ Suspension cables ☐Suspension rods □ Spindlework □ Jigsawn trim ⊠Other: Wood posts on brick pier Materials: □Metal $\boxtimes \mathsf{Wood}$ □Fabric ⊠Other Concrete Ancillary Buildings (specify # and type) Garage 35T Barn 35T Shed 35T Other: 35T Landscape/Site Features □ Sidewalks □Well/cistern □ Terracing □Drives □Gardens □Other: 35T □Stone $\square$ Wood □ Concrete □Brick

Landscape Notes: 35T

### **TEXAS HISTORICAL COMMISSION** HISTORIC RESOURCES SURVEY FORM Local ID PROJECT# 06647774 County TARRANT FORT WORTH City 2525 Rodeo Plaza Address **SECTION 3 Historical Information Associated Historical Context:** □Agriculture □Arts **⊠** Commerce ☐ Immigration/Settlement □ Communication □ Education □ Exploration □Health □ Natural Resources □Law/Government □Military ☐ Planning/Development ☐ Religion/Spirituality ☐ Social/Cultural □Transportation □Other: 35T ☐ Science/Technology Applicable National Register (NR) Criteria: $\Box A$ Associated with events that have made a significant contribution to the broad pattern of our history $\Box B$ Associated with the lives of persons significant in our past Embodies the distinctive characteristics of a type, period or method of construction or represents the work of a $\boxtimes C$ master, or possesses high artistic value, or represents a significant and distinguishable entity whose components lack individual distinctions Has yielded, or is likely to yield, information important in prehistory of history $\Box D$ Areas of Significance: Architecture, Commerce Period(s) of Significance: N/A Level of Significance: □ National □State □Local Integrity: ⊠Location ⊠Design **⊠**Materials ⊠Workmanship Setting ⊠Feeling **⊠** Association Integrity notes: 35T Individually Eligible? □Yes $\boxtimes No$ □Undetermined Within Potential NR District? ⊠Yes □No □Undetermined Is Property Contributing? □Yes $\boxtimes No$ □Undetermined **Priority:** □High □Medium ⊠Low Explain: Building will be NRHP-eligible in 2036 (see manual for definitions) Other Information Is prior documentation available □Yes $\boxtimes No$ □Unknown Type: □HABS □Other □Survey for this resource? **Documentation details** 35T

# **Questions?**

Contact Survey Coordinator History Programs Division, Texas Historical Commission 512/463-5853

history@thc.state.tx.us

version 3/2013



TEXAS HI	ISTORICAL COMMISSION								
	ESOURCES SURVEY FORM								
PROJECT # 35T	Local ID <u>00892955</u>								
County TARRANT Address 101 W. Exchange Avenue	City FORT WORTH								
Addiess To TW. Exchange Avenue									
SECTION 1									
Basic Inventory									
Current Name The General Store									
Historic Name O'Keefe-Long Commercial Buildin	g								
Owner Information:									
Name Murrin Brothers 1885 LTD	Status 35T								
Address 500 NE 23rd Street	City Fort Worth								
State Texas	Zip 76164								
Geographic Location: Latitude: 32.788813	Longitude:97.349402								
Legal Description (Lot/Block) Lots A & C, Block 20 Addition/Subdivision Exchange Subdivision	Year 35T								
	Site □District								
Current Designations:									
□NHL □NR □RTHL □OTHM □HTC □  Architect: 35T	SAL DLocal Other35T  Builder: 35T								
	stimated Source: Tarrant County Historic Resources Survey: Fort								
Worth, Near North Side and West Side, Westover Hills	,								
Function	(1300)								
Current Use: ☐ Agriculture ☐ Commerce/trade	e □Defense □Domestic □Educational								
□Government □Healthcare □Industry/Process									
□Vacant □Other: 35T	gco.co.a.c.a.c.a.c.a.c.a.c.a.c.a.c.a.c								
Historic Use: □ Agriculture □ Commerce/trade	e □Defense □Domestic □Educational								
☐Government ☐Healthcare ☐Industry/Process	sing □Recreation/Culture □Religious □Social								
□Vacant □Other: 35T	·								
Image Information									
Recorded by: KIP WRIGHT	Date Recorded: AUGUST 2015								




Photo Data:

### **TEXAS HISTORICAL COMMISSION** HISTORIC RESOURCES SURVEY FORM PROJECT# Local ID 00892955 35T TARRANT City FORT WORTH County 101 W. Exchange Avenue Address **SECTION 2 Architectural Description** General Architectural Description: 2-story, 6-bay by 4-bay brick commercial building with frontage on W. Exchange Avenue and N. Main Street, respectively. Brick window lintels and cast-stone sills; sheet-metal-clad cornices. Corner entrance has mosaic-tile-floor stoop and fluted metal Doric column. Portions of columns of the cast-iron storefront are visible above porch roof. Windows facing alley have segmental arches. Street level received Faux Frontier treatment, wood board-and-batten siding, in 1958, covering transom lights and base of three-part commercial storefront. ☐ Relocated, specify date, former location 35T and information of interest: Stylistic Influence(s) □Log traditional □ Shingle ☐Gothic Revival ☐ Pueblo Revival □International ☐Greek Revival ☐ Romanesque Revival ☐Tudor Revival ☐ Spanish Colonial ☐ Post-war Modern □Italianate ☐ Folk Victorian ☐ Neo-Classical □ Prairie Ranch ☐ Second Empire ☐Beaux Arts □ Craftsman ☐ Colonial Revival □Eastlake ☐ Renaissance Revival ☐Mission ☐ Art Deco ☐ No Style □Moderne $\square$ Other □Queen Anne ☐ Exotic Revival □Monterey **Structural Details Roof Form** □Gable □Shed □Hipped □Gambrel □Mansard □ Pyramidal Other: 35T **Roof Materials** ☐Wood shingles □Tile □ Composition Shingles □Metal □Other: 35T **Wall Materials** ⊠Brick □ Stucco □Stone ☐Wood shingles □Loa ☐Terra Cotta □ Concrete ☐Metal: □Wood Siding ☐ Siding: Other 35T □Glass □Asbestos □Vinyl □Other: 35T Windows ⊠Fixed ⊠Wood Sash ☐Metal Sash □ Casement □ Sliding □ Decorative Screenwork Other: Transoms **Doors (Primary Entrance)** ☐ Double door $\square$ With transom Single door □With sidelights □Other: 35T Plan □L-plan □T-plan ☐ Modified L-plan □2-room □ Open ☐ Center Passage □Bungalow □Shotgun □Irregular ☐ Four Square ⊠Rectangular □Other35T # of Stories: Basement: □None □ Partial □Full Chimneys Specify #35T □Interior □ Exterior □Other: 35T □Brick □Stone □Stucco ☐ Corbelled Caps **PORCHES/CANOPIES** ☐ Hipped Roof ☐ Gable Roof Form: ☐ Shed Roof ⊠Inset ☐Other: 35T Support: □Wood posts (plain) □Wood posts (turned) ☐ Masonry pier ☐ Fabricated metal ☐Box columns ☐ Tapered box supports ☐ Suspension cables ☐Suspension rods □ Spindlework □ Jigsawn trim ⊠Other: rustic tree-trunk supports Materials: ⊠Metal $\boxtimes$ Wood □Fabric □Other35T Ancillary Buildings (specify # and type) Garage 35T Barn 35T Shed 35T Other: 35T Landscape/Site Features □ Sidewalks □ Terracing □Drives □Well/cistern □Gardens □Other: 35T □Stone $\square$ Wood □ Concrete □Brick □Other materials: 35T Landscape Notes: Raised sidewalk with steps up from street level

## **TEXAS HISTORICAL COMMISSION** HISTORIC RESOURCES SURVEY FORM PROJECT# Local ID 00892955 TARRANT City FORT WORTH County Address 101 W. Exchange Avenue **SECTION 3 Historical Information Associated Historical Context:** □Agriculture □Arts ⊠ Commerce □ Communication □ Education □ Exploration □Health ☐ Immigration/Settlement ☐ Planning/Development □Law/Government □Military □ Natural Resources ☐ Religion/Spirituality ☐ Social/Cultural ☐ Science/Technology □Transportation ☐Other: 35T Applicable National Register (NR) Criteria: Associated with events that have made a significant contribution to the broad pattern of our history $\Box B$ Associated with the lives of persons significant in our past Embodies the distinctive characteristics of a type, period or method of construction or represents the work of a master, or possesses high artistic value, or represents a significant and distinguishable entity whose components $\boxtimes C$ lack individual distinctions $\Box D$ Has yielded, or is likely to yield, information important in prehistory of history Areas of Significance: Architecture, Commerce Period(s) of Significance: 1906-1962 Level of Significance: **⊠**National □State □Local Integrity: ⊠Location ⊠Design **⊠Workmanship ⊠** Association High level of integrity despite Faux Frontier street-level alterations Integrity notes: Individually Eliqible? ⊠Yes □No □Undetermined Within Potential NR District? ⊠Yes $\square$ No □Undetermined Is Property Contributing? ⊠Yes □No □Undetermined Early example of commercial building Priority: constructed to provide goods and $\boxtimes$ High □Medium Low Explain: (see manual for definitions) services to those residing or working in burgeoning Stockyards area **Other Information** Is prior documentation available ⊠Yes □No □Unknown Type: □HABS ⊠Survey □ Other for this resource? Tarrant County Historic Resources Survey: Fort Worth, Near North Side and West Side,

## **Questions?**

Documentation details

Contact Survey Coordinator History Programs Division, Texas Historical Commission 512/463-5853 history@thc.state.tx.us

Westover Hills (1988), Site #91

version 3/2013



TEXAS HISTORICAL COMMISSION	
TORIC RESOURCES SURVEY FORM	

HISTORIC RESOURCES SURVEY FORM							
PROJECT #	35T	Local ID	00893005				
County	TARRANT	City	FORT WORTH				
Address	110 W. Exchange Avenue						
<b>SECTION 1</b>							

SECTION 1	SECTION 1								
Basic Inventory	Basic Inventory								
Current Name	35T								
Historic Name	Historic Name Bober Building								
Owner Informati	Owner Information:								
Name Mooi	re		Status	35T					
Address 1732	: Woodhill Court		City	Bedford					
State Texa	IS		Zip	76021					
Geographic Lo	cation: Latitude	e: 32.788972		Longitude:	-97.34965	50			
Legal Description (Lot/Block) Lots G & H, Block 20									
Addition/Subdivi	sion Exchange	Subdivision			Year	35T			
Property Type: ⊠Building □Structure □Object □Site □District									
<b>Current Design</b>	ations:	•							
⊠NR District (I	s property contrib	uting? ⊠Yes □No)							
□NHL □NR		THM □HTC □SAL	□Loc	al □Other35	Γ				
Architect: 35T			Builde	rs: C.M. Ingram	(112), Frank F	irmin (108-110)			
Construction D	ate: 1931	⊠Actual □Estima	ated So	urce: Tarrant Co	ounty Historic R	Resources Survey: Fort			
Worth, Near Nor	th Side and West	Side, Westover Hills (1988	3)		•	•			
Function		,							
Current Use:	□Agriculture	⊠Commerce/trade	□Defe	nse	□Domestic	□Educational			
□Government	□Healthcare	☐ Industry/Processing	□Recr	eation/Culture	□Religious	□Social			
□Vacant	□Other: 35T	,			· ·				
Historic Use:	□Agriculture	⊠Commerce/trade	□Defe	nse	□Domestic	□Educational			
□Government	□Healthcare	☐ Industry/Processing	□Recr	eation/Culture	□Religious	□Social			
□Vacant	□Other: 35T	,							
Image Informat	ion								
Recorded by:	KIP WRIGHT		D	ate Recorded: A	AUGUST 2015				
Photo Data:	ID# 35T	To: 35T	P	Primary Image ID: 35T					



### **TEXAS HISTORICAL COMMISSION** HISTORIC RESOURCES SURVEY FORM PROJECT# Local ID 00893005 35T County TARRANT City FORT WORTH 110 W. Exchange Avenue Address **SECTION 2 Architectural Description** General Architectural Description: 1-story 3-bay brick building includes a 2-story rear section. The parapeted storefront features a partially-intact 3-part commercial storefront with transom lights. Recently rebuilt Faux Frontier style full-facade porch with a wood-shingle clad □ Additions, modifications, specify dates: roof and masonry-pier supports. ☐ Relocated, specify date, former location 35T and information of interest: Stylistic Influence(s) □Log traditional □ Shingle ☐Gothic Revival ☐ Pueblo Revival □International ☐Greek Revival ☐Romanesque Revival □Tudor Revival ☐ Spanish Colonial ☐ Post-war Modern ☐ Folk Victorian □ Prairie □Italianate □ Neo-Classical Ranch ☐ Second Empire □Colonial Revival ☐Beaux Arts □ Craftsman □ Commercial Style □Eastlake ☐ Renaissance Revival ☐Mission ☐ Art Deco □Queen Anne ☐ Exotic Revival □Monterey □Moderne □Other **Structural Details Roof Form** □Gable □Hipped □Gambrel □Shed □Mansard □ Pyramidal Other: 35T **Roof Materials** □Composition Shingles ☐Wood shingles □Tile □Metal □Other: 35T **Wall Materials** ⊠Brick □Stucco □Stone ☐Wood shingles □Log □ Concrete ☐Metal: ☐Wood Siding ☐ Siding: Other 35T □Glass □Asbestos □VinvI □Other: 35T Windows ⊠Fixed ☐Wood Sash □ Double Hung ☐ Metal Sash □ Casement □ Sliding □ Decorative Screenwork Other: 35T **Doors (Primary Entrance)** □ Double door ⊠Single door ☐With transom ☐With sidelights □Other: 35T Plan □L-plan □T-plan ☐ Modified L-plan $\square$ 2-room ☐ Center Passage □ Open □Bungalow □Shotgun ☐Four Square □Irregular ⊠Rectangular □Other35T # of Stories: 1 and 2 □Partial □Full Basement: □None Chimneys Specify # 0 □Interior □ Exterior □Brick □Stone □Stucco ☐ Corbelled Caps □Other: 35T **PORCHES/CANOPIES** ☐Flat Roof ☐ Hipped Roof ☐Gable Roof □Other: 35T Form: □Inset Support: ☐Wood posts (plain) □Wood posts (turned) ☐ Fabricated metal ☐Box columns ☐Classical columns ☐ Tapered box supports ☐ Suspension cables ☐Suspension rods □Spindlework □Jigsawn trim □Other: 35T Materials: □Metal $\boxtimes$ Wood □Fabric ☐Other Stone **Ancillary Buildings (specify # and type)** Garage 35T Barn 35T Shed 35T Other: 35T Landscape/Site Features **⊠**Sidewalks □ Terracing □ Drives □Well/cistern □Gardens □Other: 35T □Stone $\square$ Wood □ Concrete □Brick □Other materials: 35T

Landscape Notes: 35T

## **TEXAS HISTORICAL COMMISSION** HISTORIC RESOURCES SURVEY FORM PROJECT# Local ID 00893005 TARRANT City FORT WORTH County Address 110 W. Exchange Avenue **SECTION 3 Historical Information Associated Historical Context:** □Agriculture □Arts ⊠ Commerce □ Communication □ Education □ Exploration □Health ☐ Immigration/Settlement ☐ Planning/Development □Law/Government □Military □ Natural Resources ☐ Religion/Spirituality ☐ Social/Cultural □Other: 35T ☐ Science/Technology □Transportation Applicable National Register (NR) Criteria: Associated with events that have made a significant contribution to the broad pattern of our history $\Box B$ Associated with the lives of persons significant in our past Embodies the distinctive characteristics of a type, period or method of construction or represents the work of a master, or possesses high artistic value, or represents a significant and distinguishable entity whose components $\boxtimes C$ lack individual distinctions Has yielded, or is likely to yield, information important in prehistory of history $\Box D$ Areas of Significance: Architecture, Commerce Period(s) of Significance: 1931-1962 Level of Significance: ⊠National □State □Local ⊠Location Integrity: ⊠Design **⊠Workmanship ⊠** Association □ Setting Rebuilt porch is Faux Frontier, but the rest of building has high integrity Integrity notes: Individually Eliqible? □Yes $\boxtimes No$ □Undetermined Within Potential NR District? ⊠Yes $\square$ No □Undetermined Is Property Contributing? ⊠Yes □No □Undetermined Commercial building constructed to Priority: provide goods and services to those $\boxtimes$ High □Medium Low Explain: (see manual for definitions) residing or working in developed Stockyards area **Other Information** Is prior documentation available ⊠Yes □No □Unknown Type: □HABS ⊠Survey □ Other for this resource? Tarrant County Historic Resources Survey: Fort Worth, Near North Side and West Side,

## **Questions?**

Documentation details

Contact Survey Coordinator History Programs Division, Texas Historical Commission 512/463-5853 history@thc.state.tx.us version 3/2013

Westover Hills (1988), Site #92



EXAS HISTORICAL COMMISSION	Τŀ
AS HISTORICAL COMMISSION	- X
S HISTORICAL COMMISSION	Α
HISTORICAL COMMISSION	S
ISTORICAL COMMISSION	Н
TORICAL COMMISSION	IS'
DRICAL COMMISSION	T(
RICAL COMMISSION	)F
CAL COMMISSION	RΙ
AL COMMISSION	C
L COMMISSION	Α
COMMISSION	L
OMMISSION	C
MMISSION	0
IMISSION	V
<b>MISSION</b>	M١
ISSION	И
SION	IS
ION	ß
ON	1
N	0
l	Λ
	l

 		_	_		_				 		
ľ	чъ	11	w	11	D	פאתו	ra	мир		VEY	
II No	٠.				_	1000	νш	,,,,,			

HISTORIC RESOURCES SURVEY FORM							
PROJECT#	35T	Local ID	00892998				
County	TARRANT	City	FORT WORTH				
Address	109 W. Exchange Avenue						

SECTION 1	SECTION 1								
Basic Inventory	У								
Current Name	Star Café								
Historic Name	35T								
Owner Informati	on:								
Name C Ma	ary Burkett		Stat	us					
Address 4900	) Westridge Avenu	e #A	City		Fort Worth				
State Texa	as		Zip		76116				
Geographic Lo	cation: Latitude	: 32.788809			_ Longitude:	-97.34967	71		
Legal Description	Legal Description (Lot/Block) Lots E & F, Block 20								
Addition/Subdivi	ision Exchange	Subdivision				Year	35T		
Property Type: ⊠Building □Structure □Object □Site □District									
<b>Current Design</b>	ations:	•							
⊠NR District (	ls property contribu	ıting? ⊠Yes □No)							
□NHL □NR		THM □HTC □SAL	□Lo	ocal	☐Other35T	-			
Architect: 35T			Build	der: 3	35T				
Construction D	ate: 1910	□Actual ⊠Estimat	ed S	Sourc	e: Tarrant Co	unty Historic R	lesources Survey: Fort		
Worth, Near No	rth Side and West	Side, Westover Hills (1988)	)			-			
Function									
Current Use:	□Agriculture	⊠Commerce/trade	□Def	fense	)	□Domestic	☐ Educational		
□Government	□Healthcare	☐Industry/Processing	□Re	creat	ion/Culture	□Religious	□Social		
□Vacant	□Other: 35T					_			
Historic Use:	□Agriculture	⊠Commerce/trade	□Def	fense	)	□Domestic	□Educational		
□Government □Healthcare □Industry/Processing			□Re	creat	ion/Culture	□Religious	□Social		
□Vacant	□Other: 35T								
Image Informat	ion						·		
Recorded by:	KIP WRIGHT			Date	e Recorded: A	UGUST 2015			
Photo Data:	ID# 35T	To: 35T	Primary Image ID: 35T						



### **TEXAS HISTORICAL COMMISSION** HISTORIC RESOURCES SURVEY FORM PROJECT# Local ID 00892998 35T TARRANT City FORT WORTH County 109 W. Exchange Avenue Address **SECTION 2 Architectural Description** General Architectural Description: 2-story, 4-bay building with façade clad in ochre brick. Entablature has a corbelled frieze and cornice with dentils. 3-part storefront partially intact. Cast-stone window lintels and sills. Windows on alley have segmental arches. The ground-level three-part storefront received a "Faux Frontier" treatment with weathered wood board-and-batten siding in 1958. Transom lights have been covered. ☐ Relocated, specify date, former location 35T and information of interest: Stylistic Influence(s) □Log traditional □ Shingle ☐Gothic Revival ☐ Pueblo Revival □International ☐Greek Revival ☐ Romanesque Revival □Tudor Revival ☐ Spanish Colonial □ Post-war Modern □Italianate ☐ Folk Victorian ☐ Neo-Classical □ Prairie Ranch ☐ Second Empire ☐Beaux Arts □ Craftsman ☐ Colonial Revival □Eastlake ☐ Renaissance Revival ☐Mission ☐ Art Deco ☐ No Style □Moderne $\square$ Other □Queen Anne ☐ Exotic Revival □Monterey **Structural Details Roof Form** □Gable □Shed □Hipped □Gambrel □Mansard □ Pyramidal Other: 35T **Roof Materials** □Wood shingles □Tile □Composition Shingles □Metal □Other: 35T **Wall Materials** ⊠Brick □ Stucco □Stone ☐Wood shingles □Loa □Terra Cotta □ Concrete ☐Metal: □Wood Siding ☐ Siding: Other 35T □Glass □Asbestos □Vinyl □Other: 35T Windows ⊠Fixed ⊠Wood Sash ☐ Metal Sash □ Casement □ Sliding □ Decorative Screenwork Other: 35T **Doors (Primary Entrance)** □ Double door ⊠With transom ⊠Single door □With sidelights □Other: 35T Plan □L-plan □T-plan ☐ Modified L-plan □2-room □ Open ☐ Center Passage □Bungalow □Shotgun □Irregular ☐ Four Square ⊠Rectangular □Other35T # of Stories: Basement: □None □ Partial ⊠Full Chimneys Specify # 0 □Interior □ Exterior □Other: 35T □Brick □Stone □Stucco ☐ Corbelled Caps **PORCHES/CANOPIES** ☐ Hipped Roof ☐ Gable Roof Form: ☐ Shed Roof □Inset ☐Other: 35T Support: ⊠Wood posts (plain) □Wood posts (turned) ☐ Masonry pier ☐ Fabricated metal ☐Box columns ☐Classical columns ☐ Tapered box supports ☐ Suspension cables ☐Suspension rods □ Spindlework □ Jigsawn trim □Other: 35T Materials: □Metal $\boxtimes$ Wood □Fabric □Other35T Ancillary Buildings (specify # and type) Garage 35T Barn 35T Shed 35T Other: 35T Landscape/Site Features Sidewalks □ Terracing □Drives □Well/cistern □Gardens □Other: 35T □ Concrete □Other materials: 35T □Stone $\square$ Wood □Brick Landscape Notes: 35T

## **TEXAS HISTORICAL COMMISSION** HISTORIC RESOURCES SURVEY FORM PROJECT# Local ID 00892998 TARRANT City FORT WORTH County 109 W. Exchange Avenue Address **SECTION 3 Historical Information Associated Historical Context:** □Agriculture □Arts ⊠ Commerce □ Communication □ Education □ Exploration □Health ☐ Immigration/Settlement ☐ Planning/Development □Law/Government □Military □ Natural Resources ☐ Religion/Spirituality ☐ Social/Cultural ☐ Science/Technology □Transportation ☐Other: 35T Applicable National Register (NR) Criteria: Associated with events that have made a significant contribution to the broad pattern of our history $\Box B$ Associated with the lives of persons significant in our past Embodies the distinctive characteristics of a type, period or method of construction or represents the work of a master, or possesses high artistic value, or represents a significant and distinguishable entity whose components $\boxtimes C$ lack individual distinctions $\Box D$ Has yielded, or is likely to yield, information important in prehistory of history Areas of Significance: Architecture, Commerce Period(s) of Significance: 1910-1962 Level of Significance: **⊠**National □State □Local Integrity: ⊠Location ⊠Design **⊠**Materials **⊠Workmanship** High level of integrity Integrity notes: Individually Eliqible? ⊠Yes □No □Undetermined Within Potential NR District? ⊠Yes □No □Undetermined Is Property Contributing? ⊠Yes □No □Undetermined Early example of commercial building Priority: constructed to provide goods and $\boxtimes$ High □Medium Low Explain: (see manual for definitions) services to those residing or working in burgeoning Stockyards area **Other Information** Is prior documentation available ⊠Yes □No □Unknown Type: □HABS ⊠Survey □ Other for this resource? Tarrant County Historic Resources Survey: Fort Worth, Near North Side and West Side,

## **Questions?**

Contact Survey Coordinator History Programs Division, Texas Historical Commission 512/463-5853 history@thc.state.tx.us

Westover Hills (1988), Site #93

Documentation details

version 3/2013



			TEXAS HISTORI		IMIC	SION			
			HISTORIC RESOUR	RCES SU	IRV	EY FORM			
PROJECT#	35T					Local	ID <u>0089308</u>	56	
County	TARR	RANT				С	ity FORT WO	RTH	
Address	114 W	V. Exchange Street							
SECTION 1									
Basic Inver									
Current Nar		Filthy McNasty	ı's						
Historic Nar		35T	,						
Owner Infor									
Name (	Cliffs N	Music Co. Inc.		Status	3				
		Barbara Drive		City		Benbrook			
	<u>Texas</u>			Zip		76126			
Geographic			32.788944			Longitude:	-97.3498	399_	
			s 17 & 18/Block 20				Vaar	25	·T
Addition/Sul		<u> </u>		□D:-4	iot		Year	35	) [
Current De		⊠Building □Stru	cture □Object □Site	□Distr	iCt				
		property contribut	ing? □Yes ⊠No)						
	NR	□RTHL □OT	_	□Loc	al	□Other35T			
Architect: 3		LKITIL LOT	HIVI LITTO LIGAL	Builde					
Construction		te: 1920				e: Tarrant Cou	inty Tay Pag	orde	
Function	on Da	1920	MACIUAI LISIIIIAI	eu 301	uice	s. Tarrant Cot	inty rax itec	orus	
Current Us	۵.	□Agriculture	⊠Commerce/trade	□Defe	220		□Domestic		□Educational
Governme	_	☐Healthcare	☐ Industry/Processing			on/Culture	Religious		□ Social
□Vacant	CIII	☐Other: 35T	□ industry/i roccssing	≥ I (CCI)	Jan	on/Ountaile	itcliglous		
Historic Us	۵.	□Agriculture	⊠Commerce/trade	□Defe	nse		□Domestic		□Educational
Governme		☐Healthcare	☐ Industry/Processing			on/Culture	Religious		□ Social
□Vacant	OIIL	□Other: 35T	-maddity/1 100035mg	△ I (COI)	Juli	on/Ountare			
Image Infor	rmatio								
Recorded b		IP WRIGHT		ΙD	ate	Recorded: A	UGUST 201	 5	
Photo Data:	,	D# 35T	To: 35T			ary Image ID:			
						,g			
							\		
			1						
		Mark B	1 1 7						
				-		*	1		
		0	+ 1 1						
		American de la constante de la							
							132		
					D _G	mental I			
								4	
				-	D			May .	
							1		
					5				

### TEXAS HISTORICAL COMMISSION HISTORIC RESOURCES SURVEY FORM PROJECT# 35T Local ID 00893056 County TARRANT City FORT WORTH Address 114 W. Exchange Street **SECTION 2 Architectural Description** General Architectural Description: 1-story, 4-bay brick building. Poured concrete wall retains ridges from 2 x 4 forms. Façade at street level has wood panel cladding. Brick has been painted. Nonhistoric full-façade porch with stone-pier supports and standing-seam metal ⊠Additions, modifications, specify dates: roof. Frieze contains bronze-colored five-pointed stars. Large twin Spanish Colonial style doors with fanlight. ☐ Relocated, specify date, former location 35T and information of interest: Stylistic Influence(s) □Log traditional ☐Gothic Revival □Shingle ☐ Pueblo Revival □International ☐Greek Revival ☐Romanesque Revival □Tudor Revival ☐ Spanish Colonial ☐ Post-war Modern □Italianate ☐ Folk Victorian □ Neo-Classical □Prairie □Ranch ☐ Second Empire □ Colonial Revival ☐Beaux Arts □ Craftsman □Commercial Style □Eastlake ☐ Renaissance Revival ☐Mission ☐ Art Deco ⊠No Style □Queen Anne □Monterey □Moderne □Other ☐ Exotic Revival **Structural Details Roof Form** □Gable □Hipped □Gambrel □Shed ⊠Flat w/ parapet □Mansard □Pyramidal Other: 35T **Roof Materials** ☐Wood shingles □Tile ☐ Composition Shingles ☐Other: 35T □Metal **Wall Materials** ⊠Brick □Stucco □Stone ☐Wood shingles □Log □Terra Cotta □ Concrete ☐Metal: ☐Wood Siding ☐ Siding: Other 35T □Glass □Asbestos □Vinyl ⊠Other: Wood panel siding Windows ⊠Fixed □ Double Hung ⊠Wood Sash ☐ Metal Sash □ Casement □ Sliding ☐ Decorative Screenwork Other: 35T **Doors (Primary Entrance)** ⊠Single door ⊠ Double door ☐With transom □With sidelights Plan □L-plan □T-plan ☐ Modified L-plan □2-room □ Open ☐ Center Passage □Bungalow ☐ Shotgun □Irregular ☐ Four Square ⊠ Rectangular □Other35T # of Stories: Basement: □None □ Partial □ Full Chimneys Specify # 0 □ Exterior □ Interior □Brick □Stone □Stucco ☐ Corbelled Caps □Other: 35T **PORCHES/CANOPIES** Form: ⊠Shed Roof ☐Flat Roof ☐ Hipped Roof ☐ Gable Roof □Inset □Other: 35T Support: □Wood posts (plain) □Wood posts (turned) ⊠Masonrv pier ☐ Fabricated metal ☐Box columns ☐Classical columns ☐ Tapered box supports ☐ Suspension cables ☐Suspension rods □ Spindlework □ Jigsawn trim □Other: 35T

⊠Other Stone

# □Metal Ancillary Buildings (specify # and type)

⊠Wood

Garage 35T Barn 35T Shed 35T Other: 35T

□Fabric

# Landscape/Site Features

⊠ Sidewalks □ Terracing □ Drives □Well/cistern □Gardens □Other: 35T □Stone  $\square$ Wood ☐Other materials: 35T ☐ Concrete □Brick

Landscape Notes: 35T

Materials:

TEXAS HISTORICAL COMMISSION								
	HISTO	RIC RESOURCES SURV	EY FORM					
PROJECT # 35T			Local ID 008930	56				
County TARRANT			City FORT WO	ORTH				
Address 114 W. Exchange Stree	t							
SECTION 3								
Historical Information								
Associated Historical Context	Ū	⊠ Architecture	□Arts	⊠ Commerce				
	ducation	□Exploration	□Health	☐ Immigration/Settlement				
	Military	□ Natural Resources	☐ Planning/Development	☐Religion/Spirituality				
3	Social/Cultural	□Transportation	□Other: 35T					
Applicable National Register (								
			o the broad pattern of our	history				
□B Associated with the lives	of persons sign	ificant in our past						
			d of construction or repres					
⊠C master, or possesses hig	h artistic value,	or represents a significar	nt and distinguishable enti	ty whose components				
lack individual distinction	S							
□D Has yielded, or is likely to	yield, informati	on important in prehistory	of history					
Areas of Significance: Are	chitecture, Com	merce						
35T								
Period(s) of Significance:	1920-1962							
Level of Significance:	□National	□State	□Local					
Integrity:	⊠Location	⊠Design	□Materials	⊠Workmanship				
⊠Setting	□Feeling	⊠Association		·				
Integrity notes:	Building has lo	ow level of integrity						
Individually Eligible?	□Yes ⊠	No ☐ Undetermined	t					
Within Potential NR District?	⊠Yes □	No □Undetermined	k					
Is Property Contributing?	□Yes ⊠	No Undetermined	t					
Priority:	□High □	lMedium ⊠Low Ex	plain: Building has rece	eived heavy alterations				
(see manual for definitions)		IIVICUIUIII MEOW LA	plant. Dunung has rece	and heavy and anolis				
Other Information								
Is prior documentation available for this resource?	ole □Yes □	⊠No □Unknown	Type: □HABS [	□Survey □Other				

# **Questions?**

Documentation details

Contact Survey Coordinator History Programs Division, Texas Historical Commission 512/463-5853 history@thc.state.tx.us version 3/2013

35T



TEXAS HISTORICAL COMMISSION									
HISTORIC RESOURCES SURVEY FORM									
PROJECT # 35T County TARRANT Address 115 W. Exchange Street	Local ID         00893048           City         FORT WORTH								
Address 113 W. Exchange Street									
SECTION 1									
Basic Inventory									
Current Name 35T									
Historic Name 35T									
Owner Information:  Name Stockyards Properties Inc Sta  Address 6100 Valley View Drive Cit	atus 35T y Fort Worth								
State Texas Zip	76116								
Geographic Location: Latitude: 32.788811	Longitude: -97.350037								
Legal Description (Lot/Block) Lots 4 thru 8/Block 20									
Addition/Subdivision Exchange Subdivision	Year 35T								
,	istrict								
Current Designations:									
⊠NR District (Is property contributing? ⊠Yes □No)									
□NHL □NR □RTHL □OTHM □HTC □SAL □L	∟ocal □Other35T								
Architect: 35T Bui	lder: 35T								
Construction Date: 1910 □ Actual □ Estimated	Source: Tarrant County Tax Records, Tarrant County								
Historic Resources Survey: Fort Worth, Near North Side and West	Side, Westover Hills (1988)								
Function									
9	efense								
$\Box$ Government $\Box$ Healthcare $\Box$ Industry/Processing $\Box$ Re	ecreation/Culture								
□Vacant □Other: 35T									
Historic Use: ☐ Agriculture ☐ Commerce/trade ☐ De	efense								
□Government □Healthcare □Industry/Processing □R	ecreation/Culture □Religious □Social								
□Vacant □Other: 35T									
Image Information									
Recorded by: KIP WRIGHT	Date Recorded: AUGUST 2015								
Photo Data: ID# 35T To: 35T	Primary Image ID: 35T								



### **TEXAS HISTORICAL COMMISSION** HISTORIC RESOURCES SURVEY FORM PROJECT# Local ID 00893048 35T TARRANT City FORT WORTH County 115 W. Exchange Street Address **SECTION 2 Architectural Description** General Architectural Description: 1-story commercial block with six storefronts in three large bays. The brick façade has geometric-pattern friezes and corbelled buttresses in each bay. Some transom windows are visible above street level. Side elevations have windows with segmental arches. Most transoms of the three-part storefronts have been covered; storefronts have received "Faux Frontier" wood-cladding alterations at street level ☐ Relocated, specify date, former location 35T and information of interest: Stylistic Influence(s) □Log traditional □ Shingle ☐Gothic Revival ☐ Pueblo Revival □International ☐Greek Revival □ Romanesque Revival □Tudor Revival ☐ Spanish Colonial □ Post-war Modern □Italianate ☐ Folk Victorian ☐ Neo-Classical □ Prairie Ranch ☐ Second Empire ☐Beaux Arts □ Craftsman ☐ Colonial Revival □Eastlake ☐ Renaissance Revival ☐Mission ☐ Art Deco ☐ No Style □Moderne $\square$ Other □Queen Anne ☐ Exotic Revival □Monterey **Structural Details Roof Form** □Gable □Shed □Hipped □Gambrel □Mansard □ Pyramidal Other: 35T **Roof Materials** □Wood shingles □Tile □Composition Shingles □Metal □Other: 35T **Wall Materials** ⊠Brick □ Stucco □Stone ☐Wood shingles □Loa ☐Terra Cotta □ Concrete ☐Metal: ☐ Siding: Other 35T □Glass □Asbestos □Vinyl □Other: 35T Windows ⊠Fixed □ Double Hung ⊠Wood Sash ☐ Metal Sash □ Casement □ Sliding □ Decorative Screenwork Other: 35T **Doors (Primary Entrance)** □ Double door ⊠Single door ☐With transom □With sidelights □Other: 35T Plan □L-plan □T-plan ☐ Modified L-plan □2-room □ Open ☐ Center Passage □Bungalow □Shotgun □Irregular ☐ Four Square ⊠Rectangular □Other35T # of Stories: Basement: □None □ Partial □Full Chimneys Specify # 0 □Interior □ Exterior □Other: 35T □Brick □Stone □Stucco ☐ Corbelled Caps **PORCHES/CANOPIES** ☐ Hipped Roof ☐ Gable Roof Form: ☐ Shed Roof □Inset ☐Other: 35T Support: ⊠Wood posts (plain) □Wood posts (turned) ☐ Masonry pier ☐ Fabricated metal ☐Box columns ☐Classical columns ☐ Tapered box supports ☐ Suspension cables ☐Suspension rods □ Spindlework □ Jigsawn trim □Other: 35T Materials: ⊠Metal $\boxtimes$ Wood □Fabric □Other35T Ancillary Buildings (specify # and type) Garage 35T Barn 35T Shed 35T Other: 35T Landscape/Site Features Sidewalks □ Terracing □Drives □Well/cistern □Gardens □Other: 35T □Other materials: 35T □Stone $\square$ Wood □ Concrete □Brick Landscape Notes: 35T

## **TEXAS HISTORICAL COMMISSION** HISTORIC RESOURCES SURVEY FORM PROJECT# Local ID 00893048 **TARRANT** City FORT WORTH County 115 W. Exchange Street Address **SECTION 3 Historical Information Associated Historical Context:** □Agriculture □Arts ⊠ Commerce □ Communication □ Education □ Exploration □Health ☐ Immigration/Settlement ☐ Planning/Development □Law/Government □Military □ Natural Resources ☐ Religion/Spirituality ☐ Social/Cultural □Other: 35T ☐ Science/Technology □Transportation Applicable National Register (NR) Criteria: Associated with events that have made a significant contribution to the broad pattern of our history $\Box B$ Associated with the lives of persons significant in our past Embodies the distinctive characteristics of a type, period or method of construction or represents the work of a master, or possesses high artistic value, or represents a significant and distinguishable entity whose components $\boxtimes C$ lack individual distinctions $\Box D$ Has yielded, or is likely to yield, information important in prehistory of history Areas of Significance: Architecture, Commerce Period(s) of Significance: 1910-1962 Level of Significance: **⊠**National □State □Local Integrity: ⊠Location ⊠Design **⊠**Materials **⊠Workmanship ⊠**Setting Integrity notes: Moderately high level of integrity Individually Eliqible? ⊠Yes □No □Undetermined Within Potential NR District? ⊠Yes $\square$ No □Undetermined Is Property Contributing? ⊠Yes □No □Undetermined Early example of commercial building Priority: constructed to provide goods and $\boxtimes$ High □Medium Low Explain: (see manual for definitions) services to those residing or working in burgeoning Stockyards area **Other Information** Is prior documentation available Type: ⊠Yes □No □Unknown □HABS ⊠Survey □ Other for this resource? Tarrant County Tax Records, Tarrant County Historic Resources Survey: Fort Worth, Near North

Side and West Side, Westover Hills (1988), Site #94

# **Questions?**

Documentation details

Contact Survey Coordinator History Programs Division, Texas Historical Commission 512/463-5853 history@thc.state.tx.us version 3/2013



TFXAS	HIST	ORICAL	COMMIS	SION

HISTORIC	' RESOUR	CES SUR	VEV FORM

HISTORIC RESOURCES SURVET FORM				
PROJECT#	35T	Local ID	00893072	
County	TARRANT	City	FORT WORTH	
Address	120 W. Exchange Street			

SECTION 1	
Basic Inventory	
Current Name Thirsty Armadillo	
Historic Name Gray's Café & Bar	
Owner Information:	
Name Louis & David Luskey	Status 35T
· · · · · · · · · · · · · · · · · · ·	City Fort Worth
State Texas 2	Zip 76132
Geographic Location: Latitude: 32.788946	Longitude: -97.350068
Legal Description (Lot/Block) Lots 19 & 20, Block 20	
Addition/Subdivision Exchange Subdivision	Year 35T
Property Type: ⊠Building □Structure □Object □Site □	District
Current Designations:	
⊠NR District (Is property contributing?  ⊠Yes  □No)	
□NHL □NR □RTHL □OTHM □HTC □SAL □	□Local □Other35T
Architect: 35T B	uilder: J. L. Rizer
Construction Date: 1945 □ Actual ⊠ Estimated	Source: Tarrant County Historic Resources Survey: Fort
Worth, Near North Side and West Side, Westover Hills (1988)	·
Function	
Current Use: ☐ Agriculture ☐ Commerce/trade ☐	Defense □Domestic □Educational
□Government □Healthcare □Industry/Processing □	Recreation/Culture □Religious □Social
□Vacant □Other: 35T	ŭ
Historic Use: □ Agriculture □ Commerce/trade □	Defense □Domestic □Educational
□Government □Healthcare □Industry/Processing □	Recreation/Culture □Religious □Social
□Vacant □Other: 35T	•
Image Information	
Recorded by: KIP WRIGHT	Date Recorded: AUGUST 2015
Photo Data: ID# 35T To: 35T	Primary Image ID: 35T



### **TEXAS HISTORICAL COMMISSION** HISTORIC RESOURCES SURVEY FORM PROJECT# Local ID 00893072 35T County TARRANT City FORT WORTH 120 W. Exchange Street Address **SECTION 2 Architectural Description** General Architectural Description: 1-story 7-bay, hollow terra-cotta tile building formerly had a yellow-brick-veneered facade. Two front fixed-sash windows have rounded frames on opposite sides. Yellow brick facade has been painted and stuccoed. Curving glass-block entry □ Additions, modifications, specify dates: and elliptical fenestration band of glass block have been removed ☐ Relocated, specify date, former location 35T and information of interest: Stylistic Influence(s) □Log traditional □ Shingle ☐Gothic Revival ☐ Pueblo Revival □International ☐Greek Revival ☐Romanesque Revival □Tudor Revival ☐ Spanish Colonial ☐ Post-war Modern ☐ Folk Victorian □ Prairie □Italianate □ Neo-Classical Ranch ☐ Second Empire □Colonial Revival ☐Beaux Arts □ Craftsman □Commercial Style □Eastlake ☐ Renaissance Revival ☐Mission ☐ Art Deco ☐ No Style □ Queen Anne ☐ Exotic Revival □Monterey ⊠Moderne □Other **Structural Details Roof Form** □Gable □Hipped □Gambrel □Shed □Mansard □ Pyramidal Other: 35T **Roof Materials** □Composition Shingles ☐Wood shingles □Tile □Metal □Other: 35T **Wall Materials** ⊠Brick ⊠Stucco □Stone ☐Wood shingles □Log □ Concrete ☐Metal: ☐Wood Siding ☐ Siding: Other 35T □Glass □Asbestos □VinvI □Other: 35T Windows ⊠Fixed ☐Wood Sash □ Double Hung ⊠Metal Sash □ Casement □ Sliding □ Decorative Screenwork Other: 35T **Doors (Primary Entrance)** □ Double door ☐Single door ☐With transom ☐With sidelights □Other: 35T Plan □L-plan □T-plan ☐ Modified L-plan $\square$ 2-room ☐ Center Passage □ Open □Bungalow □Shotgun ☐Four Square □Irregular ⊠Rectangular □Other35T # of Stories: □Full Basement: □None □Partial 1 Chimneys Specify # 0 □Interior □ Exterior □Brick □Stone □Stucco ☐ Corbelled Caps □Other: 35T **PORCHES/CANOPIES** ☐Flat Roof ☐ Hipped Roof ☐Gable Roof □Other: 35T Form: □Inset Support: ☐Wood posts (plain) □Wood posts (turned) ☐ Masonry pier ☐Box columns ☐Classical columns ☐ Tapered box supports ☐ Suspension cables ☐Suspension rods □Spindlework □Jigsawn trim □Other: 35T □Other35T Materials: ⊠Metal $\boxtimes$ Wood □Fabric **Ancillary Buildings (specify # and type)** Garage 35T Barn 35T Shed 35T Other: 35T Landscape/Site Features **⊠**Sidewalks □ Terracing □ Drives □Well/cistern □Gardens □Other: 35T □Stone $\square$ Wood □ Concrete □Brick □Other materials: 35T

Landscape Notes: 35T

## **TEXAS HISTORICAL COMMISSION** HISTORIC RESOURCES SURVEY FORM PROJECT# Local ID 00893072 TARRANT City FORT WORTH County 120 W. Exchange Street Address **SECTION 3 Historical Information Associated Historical Context:** □Agriculture □Arts ⊠ Commerce □ Communication □ Education □ Exploration □Health ☐ Immigration/Settlement ☐ Planning/Development □Law/Government □Military □ Natural Resources ☐ Religion/Spirituality ☐ Social/Cultural ☐ Science/Technology □Transportation ☐Other: 35T Applicable National Register (NR) Criteria: Associated with events that have made a significant contribution to the broad pattern of our history $\Box B$ Associated with the lives of persons significant in our past Embodies the distinctive characteristics of a type, period or method of construction or represents the work of a master, or possesses high artistic value, or represents a significant and distinguishable entity whose components $\boxtimes C$ lack individual distinctions $\Box D$ Has yielded, or is likely to yield, information important in prehistory of history Areas of Significance: Architecture, Commercial Period(s) of Significance: 1945-1962 Level of Significance: ⊠National □State □Local Integrity: ⊠Location ⊠Design **⊠**Materials □ Workmanship Integrity notes: Moderately high level of integrity Individually Eliqible? □Yes $\boxtimes No$ □Undetermined Within Potential NR District? ⊠Yes $\square$ No □Undetermined Is Property Contributing? ⊠Yes □No □Undetermined Commercial building constructed to Priority: provide goods and services to those $\boxtimes$ High □Medium Low Explain: (see manual for definitions) residing or working in developed Stockyards area Other Information Is prior documentation available ⊠Yes □No □Unknown Type: □HABS ⊠Survey □ Other for this resource? Tarrant County Historic Resources Survey: Fort Worth, Near North Side and West Side,

## **Questions?**

Documentation details

Contact Survey Coordinator History Programs Division, Texas Historical Commission 512/463-5853 history@thc.state.tx.us version 3/2013

Westover Hills (1988), Site #95



ı	
Τ	
F	
٥	
ľ	
Δ	
ß	
٠	
H	
1	
¢	
١	
Т	
ſ	
١	
R	
1	
ľ	
٦	
٨	
۱	
(	
٦	
ſ	
١	
٨	
Л	
١	
Λ	
П	
ς	
ı	
:	
1	
٥	
۱	
N	

HISTORIC	RESOUR	CES SURVE	Y FORM

	Indicate absoluted for the first form				
PROJECT # _ <u>35T</u> Local ID _ <u>00893099</u>					
County TARRANT City FORT WORTH					
Address 124 W. Exchange Street					

SECTION 1				
Basic Inventory				
Current Name The Cantina Cadillac				
Historic Name Edelbrock Commercial Building/Stock Yards	Lodge No. 1244			
Owner Information:				
Name Stockyards Properties, Inc. St	atus 35T			
Address 6100 Valley View Drive C	ity Fort Worth			
State Texas Zi	p 76116			
Geographic Location: Latitude: 32.788932	Longitude:97.350231			
Legal Description (Lot/Block) Lot 21/Block 20				
Addition/Subdivision Exchange Subdivision	Year 35T			
Property Type: ⊠Building □Structure □Object □Site □I	District			
Current Designations:				
⊠NR District (Is property contributing?  ⊠Yes  □No)				
, , , , , , , , , , , , , , , , , , , ,	Local □Other35T			
Architect: 35T Bu	ilder: 35T			
Construction Date: 1908 □ Actual ☑ Estimated	Source: Tarrant County Historic Resources Survey: Fort			
Worth, Near North Side and West Side, Westover Hills (1988)	·			
Function				
Current Use: ☐ Agriculture ☐ Commerce/trade ☐ ☐	Defense			
□Government □Healthcare □Industry/Processing ⊠F	Recreation/Culture □Religious □Social			
□Vacant □Other: 35T	Ç			
Historic Use: □ Agriculture □ Commerce/trade □ □	Defense □ Domestic □ Educational			
□Government □Healthcare □Industry/Processing ⊠F	Recreation/Culture □Religious □Social			
□Vacant □Other: 35T				
Image Information				
Recorded by: KIP WRIGHT	Date Recorded: AUGUST 2015			
Photo Data: ID# 35T To: 35T	Primary Image ID: 35T			



### **TEXAS HISTORICAL COMMISSION** HISTORIC RESOURCES SURVEY FORM PROJECT# Local ID 00893099 35T TARRANT City FORT WORTH County 124 W. Exchange Street Address **SECTION 2 Architectural Description** General Architectural Description: Three-story, three-bay, ochre-orange office building is topped with pressed-metal cornice and center-bay cast-stone cartouche. Corbelled, brick pilasters divide façade. Corbelled dentils on frieze above first floor. Inset corner entry stoop has mosaic-tile floor, cast-iron step, and cast-iron Doric column. Segmental arch windows on side elevations. Cast-iron hooks for porch suspension rods remain on facade above street level. Three-part commercial store front has been altered/enclosed with Faux Frontier remodeling. □ Relocated, specify date, former location 35T and information of interest: Stylistic Influence(s) □Log traditional □ Shingle ☐Gothic Revival ☐ Pueblo Revival □International ☐Greek Revival ☐ Romanesque Revival ☐Tudor Revival ☐ Spanish Colonial □ Post-war Modern □Italianate ☐ Folk Victorian ☐ Neo-Classical □ Prairie □Ranch ☐ Second Empire ☐Beaux Arts □ Craftsman ☐ Colonial Revival □Eastlake ☐ Renaissance Revival ☐Mission ☐ Art Deco ☐ No Style □Moderne $\square$ Other □Queen Anne ☐ Exotic Revival □Monterey **Structural Details Roof Form** □Gable □Shed □Hipped □Gambrel □Mansard □ Pyramidal Other: 35T **Roof Materials** ☐Wood shingles □Tile □ Composition Shingles □Metal □Other: 35T **Wall Materials** ⊠Brick □Stucco □Stone ☐Wood shingles □Loa ☐Terra Cotta □ Concrete ☐Metal: ☐ Siding: Other 35T □Glass □Asbestos □Vinyl □Other: 35T Windows ⊠Fixed ⊠Wood Sash ☐Metal Sash □ Casement □ Sliding □ Decorative Screenwork Other: 35T **Doors (Primary Entrance)** ☐Single door □ Double door ☐With transom □With sidelights □Other: 35T Plan □L-plan □T-plan ☐ Modified L-plan □2-room □ Open ☐ Center Passage □Bungalow □Shotgun □Irregular ☐ Four Square ⊠Rectangular □Other35T # of Stories: Basement: □None □ Partial □Full Chimneys Specify #35T □Interior □ Exterior □Other: 35T □Brick □Stone □Stucco ☐ Corbelled Caps **PORCHES/CANOPIES** □Flat Roof ☐ Hipped Roof ☐ Gable Roof Form: ☐ Shed Roof ⊠Inset ☐Other: 35T Support: ☐Wood posts (plain) □Wood posts (turned) ☐ Masonry pier ☐ Fabricated metal ☐Box columns ☐ Tapered box supports ☐ Suspension cables ☐Suspension rods □ Spindlework □ Jigsawn trim □Other: 35T Materials: ⊠Metal $\boxtimes$ Wood □Fabric □Other35T Ancillary Buildings (specify # and type) Garage 35T Barn 35T Shed 35T Other: 35T Landscape/Site Features Sidewalks □ Terracing □Drives □Well/cistern □Gardens □Other: 35T □Stone □ Concrete □Brick □Other materials: 35T $\square$ Wood Landscape Notes: 35T

## **TEXAS HISTORICAL COMMISSION** HISTORIC RESOURCES SURVEY FORM PROJECT# Local ID 00893099 TARRANT City FORT WORTH County Address 124 W. Exchange Street **SECTION 3 Historical Information Associated Historical Context:** □Agriculture □Arts ⊠ Commerce □ Communication □ Education □ Exploration □Health ☐ Immigration/Settlement ☐ Planning/Development □Law/Government □Military □ Natural Resources ☐ Religion/Spirituality Social/Cultural ☐ Science/Technology □Transportation ☐Other: 35T Applicable National Register (NR) Criteria: Associated with events that have made a significant contribution to the broad pattern of our history $\Box B$ Associated with the lives of persons significant in our past Embodies the distinctive characteristics of a type, period or method of construction or represents the work of a master, or possesses high artistic value, or represents a significant and distinguishable entity whose components $\boxtimes C$ lack individual distinctions $\Box D$ Has yielded, or is likely to yield, information important in prehistory of history Areas of Significance: Architecture, Commerce, Social History Period(s) of Significance: 1908-1962 Level of Significance: **⊠**National □State □Local Integrity: ⊠Location ⊠Design **⊠Workmanship ⊠** Association High level of integrity except for first floor storefront renovation. Integrity notes: Individually Eliqible? ⊠Yes □No □Undetermined Within Potential NR District? ⊠Yes $\square$ No □Undetermined Is Property Contributing? ⊠Yes □No □Undetermined Early example of commercial building Priority: constructed to provide goods and $\boxtimes$ High □Medium Low Explain: (see manual for definitions) services to those residing or working in burgeoning Stockyards area **Other Information** Is prior documentation available ⊠Yes □No □Unknown Type: □HABS ⊠Survey □ Other for this resource?

Tarrant County Historic Resources Survey: Fort Worth, Near North Side and West Side,

# **Questions?**

Documentation details

Contact Survey Coordinator History Programs Division, Texas Historical Commission 512/463-5853

Westover Hills (1988), Site #96



history@thc.state.tx.us version 3/2013

П	
в	
X.	
Δ	
S	
I۱۶	
ì٦	
T0	
)R	
Н	
C.	
Δ	
ш	
(	
И	
0	
N	
Л	
N	
Л	
Ľ	
ж.	
ч	
Ю	
N	
۱	

# HISTORIC RESOURCES SURVEY FORM

HISTORIC RESOURCES SURVET FORM				
PROJECT #	35T	Local ID	00892831	
County	TARRANT	City	FORT WORTH	
Address	200 W. Exchange Avenue			

SECTION 1	
Basic Inventory	
Current Name Fort Worth Mediation Center	
Historic Name James F. Dill Grocery	
Owner Information:	
Name FTW Mediation LLC Status 35T	
Address 200 W. Exchange Avenue City Fort Worth	
State Texas Zip 76164	
Geographic Location: Latitude: 32.788956 Longitude: -97.350551	
Legal Description (Lot/Block) Lots 21 thru 25/Block 19	
Addition/Subdivision Exchange Subdivision Year 35T	
Property Type: ⊠Building □Structure □Object □Site □District	
Current Designations:	
⊠NR District (Is property contributing? ⊠Yes □No)	
□NHL □NR □RTHL □OTHM □HTC □SAL □Local □Other35T	
Architect: 35T Builder: 35T	
Construction Date: 1908 ☐ Actual ☐ Estimated Source: Tarrant County Tax Records, Tarrant County	
Historic Resources Survey: Fort Worth, Near North Side and West Side, Westover Hills (1988)	
Function	
Current Use: ☐ Agriculture ☐ Commerce/trade ☐ Defense ☐ Domestic ☐ Educational	
□Government □Healthcare □Industry/Processing □Recreation/Culture □Religious □Social	
□Vacant □Other: 35T	
Historic Use: ☐ Agriculture ☐ Commerce/trade ☐ Defense ☐ Domestic ☐ Educational	
□Government □Healthcare □Industry/Processing □Recreation/Culture □Religious □Social	
□Vacant □Other: 35T	
Image Information	
Recorded by: KIP WRIGHT Date Recorded: AUGUST 2015	
Photo Data: ID# 35T To: 35T Primary Image ID: 35T	



### TEXAS HISTORICAL COMMISSION HISTORIC RESOURCES SURVEY FORM PROJECT# Local ID 00892831 35T TARRANT City FORT WORTH County 200 W. Exchange Avenue Address **SECTION 2 Architectural Description** General Architectural Description: 2-story 2-bay brick building with inset corner entrance and 3-part commercial storefront. Round-arch and segmental arch windows. The front portion of the building has a corbelled frieze and corner pilasters. Corner entry stoop has cast-iron Doric column support, cast-iron step. West elevation is stuccoed. Second-floor steel-frame fire escape. High level of architectural integrity. Served as union hall in 1940s. Architecture, ☐ Additions, modifications, specify dates: 35T ☐ Relocated, specify date, former location 35T and information of interest: Stylistic Influence(s) □Log traditional ☐Gothic Revival ☐ Pueblo Revival □International □ Shinale ☐ Greek Revival □ Romanesque Revival ☐Tudor Revival ☐ Spanish Colonial □ Post-war Modern □Italianate ☐ Folk Victorian □ Neo-Classical □ Prairie □Ranch ☐ Second Empire □ Craftsman □ Commercial Style □ Colonial Revival ☐Beaux Arts □Eastlake ☐ Renaissance Revival ☐Mission ☐ Art Deco ☐ No Style ☐ Exotic Revival □Monterey □Moderne □Other □Queen Anne Structural Details **Roof Form** □Gable □Hipped □Gambrel □Shed □Mansard □ Pyramidal Other: 35T **Roof Materials** ☐Wood shingles □Tile ☐ Composition Shingles □Metal □Other: 35T **Wall Materials** ☐Terra Cotta □ Concrete ⊠Brick ⊠ Stucco □Stone ☐Wood shingles Log ☐ Siding: Other 35T □Glass □Vinyl ☐Metal: □Asbestos □Other: 35T Windows ⊠Fixed ⊠Wood Sash ☐Metal Sash □ Casement □Sliding □ Decorative Screenwork Other: 35T **Doors (Primary Entrance)** ☐Single door □ Double door ⊠With transom ☐With sidelights □Other: 35T Plan □L-plan □T-plan ☐ Modified L-plan $\square$ 2-room □ Open ☐ Center Passage □Bungalow □ Shotgun ☐Four Square □Irregular ⊠Rectangular □Other35T Basement: # of Stories: 2 □None □Partial □Full Chimneys Specify # 0 □Interior □ Exterior ☐ Corbelled Caps □Other: 35T □Brick □Stone □ Stucco **PORCHES/CANOPIES** Form: ☐Shed Roof ☐ Hipped Roof ☐ Gable Roof □Inset □Other: 35T Support: ☐Wood posts (plain) □Wood posts (turned) ☐ Masonry pier ☐ Fabricated metal ☐Box columns ⊠Classical columns ☐ Tapered box supports ☐ Suspension cables ☐ Suspension rods □ Spindlework □ Jigsawn trim Materials: ⊠Metal $\boxtimes \mathsf{Wood}$ □Fabric □Other35T Ancillary Buildings (specify # and type) Shed 35T Garage 35T Barn 35T Other: 35T Landscape/Site Features ⊠Sidewalks □ Terracing □Drives □Well/cistern □Other: 35T □Gardens □Stone $\square$ Wood □ Concrete □Brick □Other materials: 35T

Landscape Notes: 35T

## **TEXAS HISTORICAL COMMISSION** HISTORIC RESOURCES SURVEY FORM PROJECT# Local ID 00892831 TARRANT City FORT WORTH County Address 200 W. Exchange Avenue **SECTION 3 Historical Information Associated Historical Context:** □Arts ⊠ Commerce □Agriculture □ Communication □ Education □ Exploration □Health ☐ Immigration/Settlement ☐ Planning/Development □Law/Government □Military □ Natural Resources ☐ Religion/Spirituality Social/Cultural ☐ Science/Technology □Transportation ☐Other: 35T Applicable National Register (NR) Criteria: Associated with events that have made a significant contribution to the broad pattern of our history □В Associated with the lives of persons significant in our past Embodies the distinctive characteristics of a type, period or method of construction or represents the work of a $\boxtimes C$ master, or possesses high artistic value, or represents a significant and distinguishable entity whose components lack individual distinctions $\Box D$ Has yielded, or is likely to yield, information important in prehistory of history Areas of Significance: Architecture, Commerce, Social History 35T Period(s) of Significance: 1908-1962 Level of Significance: ⊠National □State □Local ⊠Location Integrity: ⊠Design **⊠Workmanship** □ Setting Very high level of integrity Integrity notes: Individually Eligible? ⊠Yes □No □Undetermined Within Potential NR District? ⊠Yes $\square$ No □Undetermined Is Property Contributing? ⊠Yes □No □Undetermined Historic character is highly preserved in this early example of commercial building **Priority:** $\boxtimes$ High □Medium Low Explain: constructed to provide goods and (see manual for definitions) services to those residing or working in burgeoning Stockyards area **Other Information** Is prior documentation available ⊠Yes □No □Unknown Type: □HABS ⊠Survey □Other for this resource? Tarrant County Tax Records, Tarrant County Historic Resources Survey: Fort Worth, Near North

Side and West Side, Westover Hills (1988), Site #97

# **Ouestions?**

Documentation details

Contact Survey Coordinator History Programs Division, Texas Historical Commission 512/463-5853



history@thc.state.tx.us version 3/2013

ı	
Τ	
П	
X	
71	
10	
ı	
Н	
K	
Ň	
ľ	
n	
ŀ	
1	
ľ	
Ù	
Δ	
ı	
٩	
r	
N	
V	
١	
Λ	
ľ	
ç	
ς	
ľ	
n	
N	
V	

# HISTORIC RESOURCES SURVEY FORM

		THE RESOURCES SERVET TORM	
PROJECT# 3	35T	Local ID	00892831-A
County T	TARRANT	City	FORT WORTH
Address 2	204 W. Exchange Avenue		

SECTION 1						
Basic Inventory						
Current Name Horseshoe Hill Cafe						
Historic Name 35T						
Owner Information:						
Name FTW Mediation LLC			Status	00892831		
Address 200 W. Exchange Avenue			City	Fort Worth		
State Text	as		Zip	76164		
Geographic Location: Latitude: 32.788944				Longitude:	-97.35082	27
Legal Description (Lot/Block) Lot 21 thru 25/Block 19						
Addition/Subdivision Exchange Subdivision					Year	35T
Property Type: ⊠Building □Structure □Object □Site □I						
Current Designations:						
⊠NR District (Is property contributing? □Yes ⊠No)						
□NHL □NR	□RTHL □O1	ΓHM □HTC □SAL	□Local	□Other35T	-	
Architect: 35T			Builder:	35T		
Construction Date: 35T □Actual □Estimated						
Function						
Current Use:	□Agriculture	⊠Commerce/trade	□Defens	е	□Domestic	□Educational
□Government	□Healthcare	☐Industry/Processing	□Recrea	tion/Culture	□Religious	□Social
□Vacant	☐Other: 35T	, ,			J	
Historic Use:	□Agriculture	⊠Commerce/trade	□Defens	е	□Domestic	□Educational
□Government	□Healthcare	□Industry/Processing	□Recrea	tion/Culture	Religious	□Social
□Vacant	☐Other: 35T					
Image Information						
Recorded by:	Recorded by: KIP WRIGHT			e Recorded: A	UGUST 2015	
Photo Data:	ID# 35T	To: 35T	Prir	nary Image ID	: 35T	



### TEXAS HISTORICAL COMMISSION HISTORIC RESOURCES SURVEY FORM PROJECT# Local ID 00892831-A 35T County TARRANT City FORT WORTH 204 W. Exchange Avenue Address **SECTION 2 Architectural Description** General Architectural Description: 1-story, 5-bay concrete-block building. Roof has exposed rafter ends. Façade has Faux Frontier board-and-batten weathered-wood cladding. Full-☐ Additions, modifications, specify dates: facade front porch, large shed-roof porch in rear. ☐ Relocated, specify date, former location 35T and information of interest: Stylistic Influence(s) ☐Log traditional ☐ Pueblo Revival □ Shingle ☐Gothic Revival □International ☐Greek Revival ☐ Romanesque Revival □Tudor Revival ☐ Spanish Colonial □ Post-war Modern □Italianate ☐ Folk Victorian □ Neo-Classical □Prairie □Ranch □ Craftsman □ Commercial Style ☐ Second Empire □ Colonial Revival □ Beaux Arts □Eastlake ☐ Renaissance Revival ☐Mission ☐ Art Deco □Queen Anne ☐ Exotic Revival □Monterey □Moderne □Other **Structural Details Roof Form** □Gable □Hipped □Gambrel □Shed ☐ Flat w/ parapet □Mansard □ Pyramidal Other: Flat **Roof Materials** □Wood shingles □Tile □Composition Shingles ⊠Metal □Other: 35T **Wall Materials** □Brick □Stucco □Stone ☐Wood shingles □Log □Terra Cotta **⊠** Concrete ☐Metal: ☐ Siding: Other 35T □Glass □Asbestos □Vinyl □Other: 35T Windows $\boxtimes$ Fixed ⊠Wood Sash ☐Metal Sash □ Casement □ Double Hung **⊠**Sliding ☐ Decorative Screenwork Other: 35T **Doors (Primary Entrance)** ⊠Sinale door ⊠ Double door □With transom □With sidelights □Other: 35T Plan □L-plan □T-plan ☐ Modified L-plan $\square$ 2-room □ Open ☐ Center Passage □Bungalow □Shotgun ☐Four Square ⊠Rectangular □Irregular □Other35T □None □Partial # of Stories: □Full Basement: 1 Chimneys Specify # 0 □Interior □ Exterior □Brick □Stone □Stucco ☐ Corbelled Caps □Other: 35T **PORCHES/CANOPIES** ☐Flat Roof ☐ Hipped Roof ☐Gable Roof □Other: 35T Form: □Inset □Wood posts (turned) Support: ⊠Wood posts (plain) ☐ Masonry pier ☐ Fabricated metal ☐Box columns ☐ Classical columns ☐ Tapered box supports ☐ Suspension cables □ Spindlework □ Jigsawn trim □Other: 35T ☐ Suspension rods ⊠Metal $\boxtimes \mathsf{Wood}$ □Fabric □Other35T Materials: Ancillary Buildings (specify # and type) Other: Survey sites 00892831-B & 00892831-C Garage 35T Barn 35T Shed 35T located in rear. Landscape/Site Features ⊠ Sidewalks □ Terracing □ Drives □Well/cistern □Gardens Other: 35T

□Stone

Landscape Notes: 35T

 $\square$ Wood

□ Concrete

Brick

☐ Other materials: 35T

### **TEXAS HISTORICAL COMMISSION** HISTORIC RESOURCES SURVEY FORM Local ID PROJECT# 00892831-A County TARRANT FORT WORTH City 204 W. Exchange Avenue Address **SECTION 3 Historical Information Associated Historical Context:** □Agriculture □Arts **⊠** Commerce ☐ Immigration/Settlement □ Communication □ Education □ Exploration □Health □ Natural Resources □Law/Government □Military ☐ Planning/Development ☐ Religion/Spirituality ☐ Social/Cultural □Transportation □Other: 35T ☐ Science/Technology Applicable National Register (NR) Criteria: $\boxtimes \mathsf{A}$ Associated with events that have made a significant contribution to the broad pattern of our history $\Box B$ Associated with the lives of persons significant in our past Embodies the distinctive characteristics of a type, period or method of construction or represents the work of a $\boxtimes C$ master, or possesses high artistic value, or represents a significant and distinguishable entity whose components lack individual distinctions Has yielded, or is likely to yield, information important in prehistory of history $\Box D$ Areas of Significance: Architecture, Commerce Period(s) of Significance: Up to 1962 Level of Significance: □ National □State □Local Integrity: ⊠Location ⊠Design □ Materials ⊠Workmanship Setting ⊠Feeling **⊠** Association Integrity notes: 35T Individually Eligible? □Yes $\boxtimes No$ □Undetermined Within Potential NR District? ⊠Yes □No □Undetermined Is Property Contributing? □Yes $\boxtimes No$ □Undetermined **Priority:** □High □Medium ⊠Low Explain: Building has been heavily altered. (see manual for definitions) Other Information Is prior documentation available □Yes $\boxtimes No$ □Unknown Type: □HABS □Survey □Other for this resource?

# **Questions?**

Contact Survey Coordinator History Programs Division, Texas Historical Commission 512/463-5853

35T

history@thc.state.tx.us

**Documentation details** 

version 3/2013



## TEXAS HISTORICAL COMMISSION HISTORIC RESOURCES SURVEY FORM PROJECT# Local ID 00892831-B City FORT WORTH TARRANT County 204 W. Exchange Avenue Address **SECTION 1 Basic Inventory** 35T **Current Name** Historic Name 35T Owner Information: FTW Mediation LLC Name Status Fort Worth Address 200 W. Exchange Avenue City State Texas Zip 76164 Geographic Location: Latitude: 32.789160 Longitude: -97.350803 Legal Description (Lot/Block) Lot 21 thru 25/Block 19 35T Addition/Subdivision Exchange Subdivision Year **Property Type:** ⊠Building □Structure □Object □ District **Current Designations:** $\boxtimes$ NR District (Is property contributing? $\boxtimes$ Yes $\square$ No) $\square$ NHL $\square$ NR $\Box$ RTHL $\square$ OTHM □HTC $\square$ SAL □Local □Other35T Architect: 35T Builder: 35T **Construction Date:** 35T □Actual □ Estimated **Function Current Use:** □ Domestic □ Educational □Agriculture ⊠Commerce/trade □Defense □Government □Healthcare ☐ Industry/Processing ☐ Recreation/Culture ☐ Religious □Social □Other: 35T □Vacant **Historic Use:** □Agriculture ⊠Commerce/trade □Defense □Domestic □ Educational □Healthcare ☐ Industry/Processing ☐ Recreation/Culture □Government ☐ Religious □ Social □Vacant □Other: 35T Image Information Date Recorded: AUGUST 2015 KIP WRIGHT Recorded by: Photo Data: ID# 35T To: 35T Primary Image ID: 35T



### TEXAS HISTORICAL COMMISSION HISTORIC RESOURCES SURVEY FORM PROJECT# Local ID 00892831-B 35T TARRANT County City FORT WORTH 204 W. Exchange Avenue Address **SECTION 2 Architectural Description** General Architectural Description: 1-story, 6-bay brick building. Windows have brick sills Windows and transoms are covered with boards. Air conditioner in cut on west □ Additions, modifications, specify dates: wall ☐ Relocated, specify date, former location 35T and information of interest: Stylistic Influence(s) □Log traditional □ Shingle ☐Gothic Revival ☐ Pueblo Revival □International ☐Greek Revival ☐ Romanesque Revival □Tudor Revival ☐ Spanish Colonial ☐ Post-war Modern □Italianate ☐ Folk Victorian □ Neo-Classical □Prairie □Ranch □ Craftsman □ Commercial Style ☐ Second Empire ☐ Colonial Revival □ Beaux Arts □Fastlake ☐Renaissance Revival ☐ Mission ☐ Art Deco □ Queen Anne ☐ Exotic Revival □Monterey □Moderne □ Other **Structural Details Roof Form** □Gable $\square$ Gambrel □Hipped □Shed □Mansard □ Pyramidal Other: 35T **Roof Materials** ☐Wood shingles □Tile □ Composition Shingles □Metal □Other: 35T **Wall Materials** ⊠Brick □Stucco □Stone ☐Wood shingles □Log ☐Terra Cotta □ Concrete ☐Wood Siding ☐ Siding: Other 35T □Glass □VinvI ☐Metal: □Asbestos □Other: 35T Windows □Wood Sash □Fixed □ Double Hung ☐ Metal Sash □ Casement Other: Windows covered ☐ Decorative Screenwork □ Sliding **Doors (Primary Entrance)** ⊠Single door ☐ Double door □With sidelights ⊠With transom ☐Other: 35T Plan □L-plan □T-plan ☐ Modified L-plan □2-room □ Open □ Center Passage Bungalow □Shotgun □Irregular ☐ Four Square ⊠Rectangular □Other35T # of Stories: Basement: □None □ Partial □Full Chimnevs Specify # 0 □ Exterior □Interior □Other: 35T □Brick □Stone □ Stucco ☐ Corbelled Caps **PORCHES/CANOPIES** ☐ Hipped Roof Form: ☐Shed Roof ☐Flat Roof ☐Gable Roof □Inset **⊠Other:** NONE Support: □Wood posts (plain) □Wood posts (turned) ☐ Masonry pier ☐ Fabricated metal ☐Box columns ☐ Classical columns ☐ Tapered box supports ☐ Suspension cables ☐Suspension rods ☐ Spindlework □ Jigsawn trim ⊠Other: N/A Materials: □Wood □Fabric ⊠Other N/A □Metal Ancillary Buildings (specify # and type) Garage 35T Barn 35T Shed 35T Other: 35T Landscape/Site Features ☐ Sidewalks □ Terracing □Drives □Well/cistern □Gardens □Other: 35T □Stone $\square$ Wood □ Concrete □Brick □Other materials: 35T

Landscape Notes: 35T

## **TEXAS HISTORICAL COMMISSION** HISTORIC RESOURCES SURVEY FORM PROJECT# Local ID 00892831-B TARRANT City FORT WORTH County Address 204 W. Exchange Avenue **SECTION 3 Historical Information Associated Historical Context:** □Agriculture ⊠Architecture □Arts ⊠ Commerce □ Communication □ Education □ Exploration □Health ☐ Immigration/Settlement ☐ Planning/Development □Law/Government □Military □ Natural Resources ☐ Religion/Spirituality ☐ Social/Cultural □Other: 35T ☐ Science/Technology □Transportation Applicable National Register (NR) Criteria: Associated with events that have made a significant contribution to the broad pattern of our history □В Associated with the lives of persons significant in our past Embodies the distinctive characteristics of a type, period or method of construction or represents the work of a $\boxtimes C$ master, or possesses high artistic value, or represents a significant and distinguishable entity whose components lack individual distinctions Has yielded, or is likely to yield, information important in prehistory of history $\Box D$ Areas of Significance: Architecture, Commerce Period(s) of Significance: Up to 1962 Level of Significance: ⊠National □State □Local Integrity: ⊠Location ⊠Design **⊠**Materials **⊠Workmanship** Setting Building is mostly intact but in poor condition Integrity notes: Individually Eliqible? □Yes $\boxtimes No$ □Undetermined Within Potential NR District? ⊠Yes $\square$ No □Undetermined Is Property Contributing? ⊠Yes □No □Undetermined Commercial outbuilding constructed to Priority: provide goods and services to those $\boxtimes$ High □Medium Low Explain: (see manual for definitions) residing or working in developed Stockyards area **Other Information** Is prior documentation available □Other □Yes $\boxtimes No$ □Unknown Type: □HABS □Survey for this resource?

## **Ouestions?**

**Documentation details** 

Contact Survey Coordinator History Programs Division, Texas Historical Commission 512/463-5853 history@thc.state.tx.us version 3/2013

35T



		TEXAS HISTORI	ICAL COMMI	SSION		
		HISTORIC RESOU				
PROJECT#	35T		KCLSSCK	Loca	al ID <u>00892831-C</u>	
County Address	TARRANT 204C W. Exchange Avenue				City FORT WORTH	1
Addicas	2040 W. Exchange Avenue	,				
SECTION 1						
Basic Inven						
Current Nan						
Historic Nan						
Owner Information	mation: FTW Mediation LLC		Status	35T		
	200 W. Exchange Aven	ΠΑ	City	Fort Worth		
	Texas	uc	Zip	76164		
Geographic		32.789164		Longitude:	-97.350671	
Legal Descr	iption (Lot/Block) Lo	t 21 thru 25/Block 19		_		
Addition/Sub	odivision Exchange S	Subdivision			Year :	35T
	<b>rpe:</b> ⊠Building □Stre	ucture □Object □Site	□District			
<b>Current Des</b>	_					
	t (Is property contribu	_				
		THM □HTC □SAL	□Local	□Other35	Τ	
Architect: 3			Builder:	35T		
Construction	on Date: 35T	□Actual □Estima	ted			
Function						
Current Use	3	□ Commerce/trade	□Defense		□Domestic	□Educational
□Governme		☐ Industry/Processing	⊔Recrea	tion/Culture	□Religious	□Social
⊠Vacant	Other: 35T					
Historic Use	3	⊠Commerce/trade	□ Defens		□ Domestic	□Educational
□Governme		☐ Industry/Processing	⊟Recrea	tion/Culture	□Religious	□Social
□Vacant	□Other: 35T					
Image Infor			Dot	a Dagardadı	ALICHICT 2045	
Recorded by Photo Data:	y: KIP WRIGHT ID# 35T	To: 35T			AUGUST 2015	
Photo Data:	1D# 351	10: 351	Prir	mary Image II	): 35 I	
				4	110	
						T.
						4
		100	1 - 40	-		
				5		1

#### **TEXAS HISTORICAL COMMISSION** HISTORIC RESOURCES SURVEY FORM PROJECT# Local ID 00892831-C 35T TARRANT County City FORT WORTH 204C W. Exchange Avenue Address **SECTION 2 Architectural Description** General Architectural Description: 1-story, 4-bay brick building. 2 bays consist of garage doors. 2 bays consist of fixed sash windows with transoms. Facade is stuccoed. One garage door has been replaced with metal overhead door. ☐ Relocated, specify date, former location 35T and information of interest: Stylistic Influence(s) □Log traditional ☐Gothic Revival □ Shinale ☐ Pueblo Revival □International ☐Greek Revival ☐ Romanesque Revival ☐ Spanish Colonial ☐ Post-war Modern □Tudor Revival □Italianate ☐ Folk Victorian □ Neo-Classical □Prairie □Ranch □ Commercial Style ☐ Second Empire ☐ Colonial Revival ☐Beaux Arts □ Craftsman □Eastlake ☐ Renaissance Revival ☐Mission ☐ Art Deco ☐ No Style □Queen Anne ☐ Exotic Revival □Monterey ⊠Moderne □Other **Structural Details** Roof Form □Gable □Hipped □Gambrel □Shed □Mansard □ Pyramidal Other: 35T **Roof Materials** □Wood shingles □Tile □Composition Shingles □Metal □Other: 35T **Wall Materials** ⊠Brick ⊠Stucco □Stone ☐Wood shingles Log □Terra Cotta □ Concrete ☐ Siding: Other 35T ☐Metal: □Wood Siding □ Glass □Asbestos □Vinyl □Other: 35T **Windows** ⊠Fixed □ Double Hung ☐ Metal Sash □ Casement □ Decorative Screenwork □ Sliding Other: Transoms over windows **Doors (Primary Entrance)** ☐Single door ☐ Double door □With sidelights ☐With transom ☐ Other: No doors other than garage doors Plan □L-plan □T-plan ☐ Modified L-plan $\square$ 2-room □ Center Passage □ Open □Bungalow ☐ Shotgun □Irregular ☐ Four Square ⊠ Rectangular □Other35T # of Stories: Basement: □None □ Partial □Full Chimneys Specify # 0 □Interior □ Exterior □Brick □Stone □Stucco ☐ Corbelled Caps □Other: 35T PORCHES/CANOPIES Form: ☐ Shed Roof □Flat Roof ☐ Hipped Roof ☐ Gable Roof □Inset **⊠Other:** NONE Support: □Wood posts (plain) □Wood posts (turned) ☐ Fabricated metal ☐ Masonry pier ☐Box columns □Classical columns ☐ Tapered box supports ☐ Suspension cables ☐Suspension rods □ Spindlework □ Jigsawn trim ⊠Other: N/A Other35T Materials: □Metal $\square$ Wood □Fabric Ancillary Buildings (specify # and type) Garage 35T Barn 35T Other: N/A Shed 35T Landscape/Site Features ☐ Sidewalks □Drives □Well/cistern □Gardens □Other: 35T □ Terracing

□Stone

Landscape Notes: 35T

 $\square$ Wood

□ Concrete

□Brick

□Other materials: 35T

#### **TEXAS HISTORICAL COMMISSION** HISTORIC RESOURCES SURVEY FORM PROJECT# Local ID 00892831-C TARRANT City FORT WORTH County 204C W. Exchange Avenue Address **SECTION 3 Historical Information Associated Historical Context:** □Agriculture ⊠Architecture □Arts ⊠ Commerce □ Communication □ Education □ Exploration □Health ☐ Immigration/Settlement ☐ Planning/Development □Law/Government □Military □ Natural Resources ☐ Religion/Spirituality ☐ Social/Cultural ☐ Science/Technology □Transportation ☐Other: 35T Applicable National Register (NR) Criteria: Associated with events that have made a significant contribution to the broad pattern of our history □В Associated with the lives of persons significant in our past Embodies the distinctive characteristics of a type, period or method of construction or represents the work of a $\boxtimes C$ master, or possesses high artistic value, or represents a significant and distinguishable entity whose components lack individual distinctions Has yielded, or is likely to yield, information important in prehistory of history $\Box D$ Areas of Significance: Architecture, Commerce Period(s) of Significance: Up to 1962 Level of Significance: ⊠National □State □Local Integrity: ⊠Location ⊠Design **⊠**Materials **⊠Workmanship ⊠**Setting Building is mostly intact but in poor condition Integrity notes: Individually Eliqible? □Yes $\boxtimes No$ □Undetermined Within Potential NR District? ⊠Yes $\square$ No □Undetermined Is Property Contributing? ⊠Yes □No □Undetermined Commercial garage constructed to Priority: provide goods and services to those $\boxtimes$ High □Medium Low Explain: (see manual for definitions) residing or working in developed Stockyards area Other Information Is prior documentation available □Other □Yes $\boxtimes No$ □Unknown Type: □HABS □Survey for this resource?

### **Ouestions?**

**Documentation details** 

Contact Survey Coordinator
History Programs Division, Texas Historical Commission
512/463-5853
history@thc.state.tx.us
version 3/2013

35T



	TEXAS HISTORICAL C	MOISSIMMO		
	HISTORIC RESOURCES			
PROJECT#	35T	Local I		
County Address	TARRANT 212 W. Exchange Avenue	Ci	ity FORT WORTH	
ridarooo	ZTZ W. Exonaligo / Worldo			
SECTION 1				
Basic Inver	ntory			
<b>Current Nan</b>	ne Chopper Supply Company			
Historic Nan				
Owner Infor				
		itus		
	PO Box 4491 City			
	Texas Zip			
Geographic		Longitude:	-97.351118	
	iption (Lot/Block) Lot 42/Block 19			-
Addition/Suk			Year 351	
	,	istrict		
Current Des	_			
	et (Is property contributing?   Yes  No)	. =		
		.ocal   Other35T		
Architect: 3		der: 35T		
Construction	on Date: 1948 □ Actual □ Estimated	Source: Tarrant Cou	inty Tax Records	
Function				
Current Use	<b>5</b>		□Domestic	□Educational
□Governme	ent $\square$ Healthcare $\square$ Industry/Processing $\square$ Re	ecreation/Culture	□Religious	□Social
□Vacant	☐Other: 35T			
<b>Historic Us</b>	e: □ Agriculture □ Commerce/trade □ De	efense	□Domestic	□Educational
□Governme	ent □Healthcare □Industry/Processing □Re	ecreation/Culture	□Religious	□Social
□Vacant	☐Other: 35T		_	
Image Infor	mation			
Recorded by		Date Recorded: Al	UGUST 2015	
Photo Data:	ID# 35T To: 35T	Primary Image ID:	35T	
	CHO P. CO. C.			

#### TEXAS HISTORICAL COMMISSION HISTORIC RESOURCES SURVEY FORM PROJECT# 35T Local ID 00892890 County TARRANT City FORT WORTH Address 212 W. Exchange Avenue **SECTION 2 Architectural Description** General Architectural Description: 1-story, 3-bay brick building, 3-part commercial storefront is intact. Portions of former vellow-brick-clad facade are visible. Full-façade shed porch with metal roof is not original. Board-and-batten siding ☐ Additions, modifications, specify dates: has been added to façade. □ Relocated, specify date, former location 35T and information of interest: Stylistic Influence(s) □Log traditional □ Shingle ☐Gothic Revival ☐ Pueblo Revival □ International ☐Greek Revival ☐ Romanesque Revival □Tudor Revival ☐ Spanish Colonial □ Post-war Modern □Italianate ☐ Folk Victorian □ Neo-Classical □Prairie □Ranch ☐ Second Empire □ Colonial Revival ☐Beaux Arts □ Craftsman □ Commercial Style □Eastlake ☐ Renaissance Revival ☐Mission ☐ Art Deco ⊠No Style □Queen Anne ☐ Exotic Revival □Monterey □Moderne □Other **Structural Details Roof Form** □Hipped □ Pyramidal □Gable □Gambrel □Shed □Mansard Other: 35T **Roof Materials** □Tile □Composition Shingles □Other: 35T ☐Wood shingles □Metal **Wall Materials** ⊠Brick ☐Terra Cotta □ Concrete □Stucco □Stone ☐Wood shingles □Log □Glass ☐Metal: ☐ Siding: Other 35T □Asbestos □Vinyl □Other: 35T **Windows** ⊠Fixed ⊠Wood Sash ⊠Metal Sash □ Casement □ Double Hung □ Decorative Screenwork □ Sliding Other: 35T **Doors (Primary Entrance)** ⊠Single door ☐ Double door ⊠With transom □With sidelights □Other: 35T Plan □L-plan □T-plan ☐ Modified L-plan □2-room □ Open ☐ Center Passage □Bungalow □ Shotgun ☐Four Square □Irregular ⊠Rectangular □Other35T # of Stories: 1 Basement: □None □Partial □Full Chimneys Specify # 0 □ Exterior □Interior □Brick □Stone □Stucco ☐ Corbelled Caps □Other: 35T **PORCHES/CANOPIES** Form: ⊠Shed Roof ☐Flat Roof ☐ Hipped Roof ☐Gable Roof □Inset □Other: 35T ☐Wood posts (turned) Support: □Wood posts (plain) ☐ Masonry pier ☐Box columns ☐ Classical columns ☐ Tapered box supports ☐ Suspension cables □Other: 35T ☐Suspension rods □ Spindlework □ Jigsawn trim

# Materials: □ Metal □ Wood □ Fabric Ancillary Buildings (specify # and type)

Garage 35T Barn 35T Shed 35T Other: 35T

☐Other35T

### Landscape/Site Features

Sidewalks ☐ Terracing ☐ Drives ☐ Well/cistern ☐ Gardens ☐ Other: 35T☐ Stone ☐ Wood ☐ Concrete ☐ Brick ☐ Other materials: 35T☐

#### TEXAS HISTORICAL COMMISSION HISTORIC RESOURCES SURVEY FORM Local ID PROJECT# 00892890 TARRANT FORT WORTH County City 212 W. Exchange Avenue Address **SECTION 3 Historical Information Associated Historical Context:** □Agriculture □Arts **⊠**Commerce ☐ Immigration/Settlement □ Communication □ Education □ Exploration □Health □Law/Government □Military □ Natural Resources ☐ Planning/Development ☐ Religion/Spirituality ☐ Social/Cultural □Other: 35T ☐ Science/Technology □Transportation Applicable National Register (NR) Criteria: $\boxtimes \mathsf{A}$ Associated with events that have made a significant contribution to the broad pattern of our history $\Box B$ Associated with the lives of persons significant in our past Embodies the distinctive characteristics of a type, period or method of construction or represents the work of a $\boxtimes C$ master, or possesses high artistic value, or represents a significant and distinguishable entity whose components lack individual distinctions Has yielded, or is likely to yield, information important in prehistory of history $\Box D$ Areas of Significance: Architecture, Commerce Period(s) of Significance: Up to 1962 Level of Significance: □State □Local Integrity: ⊠Location ⊠Design □Materials ⊠Workmanship Setting ⊠Feeling Integrity notes: Building has moderate level of integrity Individually Eligible? □Yes $\boxtimes No$ □Undetermined Within Potential NR District? ⊠Yes □No □Undetermined Is Property Contributing? ⊠Yes $\square$ No □Undetermined Commercial building constructed to provide goods and services to those **Priority:** ⊠High □Medium □Low Explain: residing or working in developed (see manual for definitions) Stockyards area Other Information Is prior documentation available □Yes $\boxtimes N_0$ □Unknown Type: □HABS □Survey Other for this resource?

### **Ouestions?**

Documentation details

Contact Survey Coordinator History Programs Division, Texas Historical Commission 512/463-5853 history@thc.state.tx.us

35T



#### TEXAS HISTORICAL COMMISSION HISTORIC RESOURCES SURVEY FORM PROJECT# Local ID 00892904 City FORT WORTH TARRANT County 213 W. Exchange Street Address **SECTION 1 Basic Inventory** 35T **Current Name** Historic Name Owner Information: Hookers Grill LLC Name Status Address 1815 Newport Road City Weatherford State Texas Zip 76086 Geographic Location: Latitude: 32.788786 Longitude: -97.351147 Legal Description (Lot/Block) Lot 43 & 44/Block 19 35T Addition/Subdivision Exchange Subdivision Year Property Type: ⊠Building □Structure □Object □Site □ District **Current Designations:** $\boxtimes$ NR District (Is property contributing? $\square$ Yes $\boxtimes$ No) $\square$ NHL $\square$ NR $\Box$ RTHL □HTC $\square$ SAL □Local □Other35T Architect: 35T Builder: 35T **Construction Date:** Source: Tarrant County Tax Record 2013 ⊠Actual □ Estimated **Function Current Use:** □ Domestic □ Educational □Agriculture □ Commerce/trade □Defense □Government □Healthcare ☐ Industry/Processing □ Recreation/Culture ☐ Religious □Social □Other: 35T ⊠Vacant **Historic Use:** □Agriculture ⊠Commerce/trade □Defense □Domestic □ Educational □Healthcare ☐ Industry/Processing ☐ Recreation/Culture □Government ☐ Religious □ Social □Vacant □Other: 35T Image Information Date Recorded: AUGUST 2015 KIP WRIGHT Recorded by: Photo Data: ID# 35T To: 35T Primary Image ID: 35T



#### **TEXAS HISTORICAL COMMISSION** HISTORIC RESOURCES SURVEY FORM PROJECT# 35T Local ID 00892904 County TARRANT City FORT WORTH Address 213 W. Exchange Street **SECTION 2 Architectural Description** General Architectural Description: 1-bay, 1-story small, gabled building with frontier-style false front. ☐ Additions, modifications, specify dates: 35T ☐ Relocated, specify date, former location 35T and information of interest: Stylistic Influence(s) □Log traditional □ Shingle ☐Gothic Revival ☐ Pueblo Revival □International ☐Romanesque Revival ☐ Post-war Modern ☐ Greek Revival □Tudor Revival ☐ Spanish Colonial □Italianate ☐ Folk Victorian ☐ Neo-Classical □Prairie □Ranch ☐ Second Empire □ Colonial Revival ☐Beaux Arts □ Craftsman □ Commercial Style ☐ Renaissance Revival ☐Mission ☐ Art Deco □Eastlake ☐ No Style ⊠Other □ Queen Anne ☐ Exotic Revival □ Monterey □Moderne **Structural Details Roof Form** ⊠Gable □Hipped □Gambrel ☐Flat w/ parapet □ Pyramidal □Shed □Mansard Other: False front above facade **Roof Materials** ☐Wood shingles □Tile □Composition Shingles ⊠Metal □Other: 35T **Wall Materials** □Brick □Stucco □Stone ☐Wood shingles □Log ☐Terra Cotta □ Concrete ☐Metal: ☐ Siding: Other 35T □Glass □Vinyl □Asbestos □Other: 35T **Windows** ⊠Fixed □ Double Hung ☐Wood Sash ☐ Metal Sash □ Casement □Slidina ☐ Decorative Screenwork Other: 35T **Doors (Primary Entrance)** ⊠Single door ☐ Double door ☐With transom □With sidelights □Other: 35T Plan □L-plan □T-plan ☐ Modified L-plan □2-room ☐ Center Passage Bungalow □ Shotgun □ Open ⊠Rectangular ☐ Four Square □Irregular □Other35T # of Stories: 1 Basement: □None □Partial □Full Chimneys Specify # 0 □Interior □ Exterior □Brick ☐ Corbelled Caps □Other: 35T □Stone ☐ Stucco **PORCHES/CANOPIES** Form: ⊠Shed Roof ☐Flat Roof ☐ Hipped Roof ☐Gable Roof □Inset □Other: 35T Support: ⊠Wood posts (plain) □Wood posts (turned) ☐ Masonry pier ☐ Fabricated metal ☐Box columns ☐Classical columns ☐ Tapered box supports ☐ Suspension cables □Other: 35T

### ⊠Metal Ancillary Buildings (specify # and type)

☐ Spindlework

 $\boxtimes \mathsf{Wood}$ 

Other: Deck elevated on wood platform in Garage 35T Barn 35T Shed 35T

□ Jigsawn trim □Other35T

"front yard"

□Fabric

Landscape/Site Features

☐Suspension rods

Materials:

⊠Sidewalks □ Terracing □Well/cistern □Gardens □Other: 35T □ Drives □Stone  $\square$ Wood □ Concrete □Brick □Other materials: 35T

#### **TEXAS HISTORICAL COMMISSION** HISTORIC RESOURCES SURVEY FORM Local ID PROJECT# 00892904 County TARRANT FORT WORTH City 213 W. Exchange Street Address **SECTION 3 Historical Information Associated Historical Context:** □Agriculture □Arts **⊠** Commerce ☐ Immigration/Settlement □ Communication □ Education □ Exploration □Health □ Natural Resources □Law/Government □Military ☐ Planning/Development ☐ Religion/Spirituality ☐ Social/Cultural □Transportation □Other: 35T ☐ Science/Technology Applicable National Register (NR) Criteria: $\Box A$ Associated with events that have made a significant contribution to the broad pattern of our history $\Box B$ Associated with the lives of persons significant in our past Embodies the distinctive characteristics of a type, period or method of construction or represents the work of a $\boxtimes C$ master, or possesses high artistic value, or represents a significant and distinguishable entity whose components lack individual distinctions Has yielded, or is likely to yield, information important in prehistory of history $\Box D$ Areas of Significance: Architecture, Commerce Period(s) of Significance: N/A Level of Significance: □ National □State □Local Integrity: ⊠Location ⊠Design **⊠**Materials ⊠Workmanship Setting Integrity notes: Recently constructed, high integrity Individually Eligible? □Yes $\boxtimes No$ □Undetermined Within Potential NR District? ⊠Yes □No □Undetermined Is Property Contributing? □Yes $\boxtimes No$ □Undetermined **Priority:** □High □Medium ⊠Low Explain: Will be NRHP eligible in 2063 (see manual for definitions) Other Information Is prior documentation available □Yes $\boxtimes No$ □Unknown Type: □HABS □Other □ Survey for this resource?

### **Questions?**

Contact Survey Coordinator History Programs Division, Texas Historical Commission 512/463-5853

35T

history@thc.state.tx.us

Documentation details

version 3/2013



1	
ı	
F	
١	
ľ	
Δ	
۲	
ς	
ı	
H	
II	
Ç	
3	
Т	
r	
١	
Ę	
9	
ľ	
۲	
7	
Δ	
I	
۲	
ĭ	
۲	
1	
١.	
Л	
١	
u	
II	
L	
3	
ς	
I	
ſ	
N	
١	
ı	

HTS	<b>W</b> 1	റ	m	7	$\boldsymbol{\alpha}$	n	1	10	7	7	ГΤ	П	7	$\sim$	M/S	•	Ø.	TI	ĦĐ	77	71	nλ	7	m	n	7	ונ	۸
- I b	•		115	411	4	к			\ <b>.</b>	,		к	4		Marie 1		•		ш	•	<b>V</b>		Y	•		л	м	м

	пы	JRIC RESOURCES SURVET FORM	
PROJECT#	35T	Local ID	00892912
County	TARRANT	City	FORT WORTH
Address	221 W. Exchange Street		

SECTION 1									
Basic Inventory									
Current Name	Rodeo Excha	nge Club							
Historic Name	Cody House/I	Hereford Hotel							
Owner Information									
	/ Hester & S R Gib	bins Hester	Statu	IS					
Address 3308	Joyce Drive		City	Fort Worth					
State Texas			Zip	76116					
Geographic Loc	ation: Latitude:	32.788843		Longitude	: <u>-97.3513</u>	82			
Legal Description	·	t 45 thru 47/Block 19							
Addition/Subdivis	sion Exchange S	Subdivision			Year	35T			
Property Type:	⊠Building □Stru	ucture □Object □Site	□ Dist	rict					
Current Designa	ations:								
⊠NR District (Is	s property contribu	ting? ⊠Yes □No)							
□NHL □NR	□RTHL □O	THM □HTC □SAL	□Lo	cal □Other35	Т				
Architect: 35T			Build	er: 35T					
Construction Da	ate: 1908	□Actual ⊠Estima	ited So	ource: Tarrant Co	ounty Tax Reco	ords, Tarrant County			
Historic Resource	es Survey: Fort Wo	orth, Near North Side and	West S	de, Westover Hi	lls (1988)				
Function									
Current Use:	□Agriculture	⊠Commerce/trade	□Defe	ense	□Domestic	□ Educational			
□Government	□Healthcare	□ Industry/Processing	□Rec	reation/Culture	Religious	□Social			
□Vacant	□Other: 35T				-				
Historic Use:	□Agriculture	⊠Commerce/trade	□Defe	ense	□Domestic	□Educational			
□Government	□Healthcare	□ Industry/Processing	□Rec	reation/Culture	Religious	□Social			
□Vacant	□Other: 35T								
Image Informati	on								
Recorded by: I	KIP WRIGHT			Date Recorded:	AUGUST 2015				
Photo Data:	D# 35T	To: 35T		Primary Image II	D: 35T				



#### TEXAS HISTORICAL COMMISSION HISTORIC RESOURCES SURVEY FORM PROJECT# Local ID 00892912 35T TARRANT County City FORT WORTH 221 W. Exchange Street Address **SECTION 2 Architectural Description** General Architectural Description: This three-story brick commercial building has segmental-arch windows with concrete sills and a three-part commercial storefront. Stuccoed frieze. NW corner of building has cast-iron column. 2 circular windows with stained glass on west elevation. Building has high level of architectural integrity. ⊠Additions, modifications, specify dates: Renovated in 1986 for office use ☐ Relocated, specify date, former location 35T and information of interest: Stylistic Influence(s) □Log traditional ☐Gothic Revival ☐ Pueblo Revival □International □ Shinale ☐ Greek Revival ☐ Romanesque Revival □Tudor Revival ☐ Spanish Colonial ☐ Post-war Modern □Italianate ☐ Folk Victorian □ Neo-Classical □ Prairie □Ranch ☐ Second Empire □ Craftsman □ Commercial Style □ Colonial Revival ☐Beaux Arts □Eastlake ☐ Renaissance Revival ☐Mission ☐ Art Deco ☐ No Style ☐ Exotic Revival □Monterey □Moderne □Other □Queen Anne Structural Details **Roof Form** □Gable □Hipped □Gambrel □Shed □Mansard □ Pyramidal Other: 35T **Roof Materials** ☐Wood shingles □Tile ☐ Composition Shingles □Metal □Other: 35T **Wall Materials** ☐Terra Cotta □ Concrete ⊠Brick ☐ Stucco □Stone ☐Wood shingles Log ☐ Siding: Other 35T □Glass ☐Metal: □Wood Siding □Asbestos □Vinyl □Other: 35T Windows ⊠Fixed ⊠Wood Sash ☐Metal Sash □ Casement □Sliding □ Decorative Screenwork Other: 35T **Doors (Primary Entrance)** ⊠Single door □ Double door ⊠With transom ☐With sidelights □Other: 35T Plan □L-plan □T-plan ☐ Modified L-plan $\square$ 2-room □ Open ☐ Center Passage □Bungalow □ Shotgun □Four Square □Irregular ⊠Rectangular □Other35T Basement: # of Stories: 3 □None □Partial □Full Chimneys Specify #35T □Interior □ Exterior □Brick ☐ Corbelled Caps □Other: 35T □Stone □ Stucco **PORCHES/CANOPIES** Form: ☐Shed Roof ☐ Hipped Roof ☐ Gable Roof □Inset ☐Other: 35T Support: ☐Wood posts (plain) □Wood posts (turned) ☐ Masonry pier ☐ Fabricated metal ☐Box columns □Classical columns ☐ Tapered box supports ☐ Suspension cables Suspension rods □Other: 35T □ Spindlework □ Jigsawn trim Materials: ⊠Metal $\square$ Wood □Fabric □Other35T Ancillary Buildings (specify # and type) Shed 35T Garage 35T Barn 35T Other: 35T Landscape/Site Features ⊠Sidewalks □ Terracing □Drives □Well/cistern □Other: 35T □Gardens □Stone $\square$ Wood □ Concrete □Brick ☐ Other materials: 35T

#### **TEXAS HISTORICAL COMMISSION** HISTORIC RESOURCES SURVEY FORM PROJECT# Local ID 00892912 TARRANT City FORT WORTH County Address 221 W. Exchange Street **SECTION 3 Historical Information Associated Historical Context:** □Agriculture □Arts ⊠ Commerce □ Communication □ Education □ Exploration □Health ☐ Immigration/Settlement ☐ Planning/Development □Law/Government □Military □ Natural Resources ☐ Religion/Spirituality ☐ Social/Cultural □Other: 35T ☐ Science/Technology □Transportation Applicable National Register (NR) Criteria: Associated with events that have made a significant contribution to the broad pattern of our history $\Box B$ Associated with the lives of persons significant in our past Embodies the distinctive characteristics of a type, period or method of construction or represents the work of a master, or possesses high artistic value, or represents a significant and distinguishable entity whose components $\boxtimes C$ lack individual distinctions Has yielded, or is likely to yield, information important in prehistory of history $\Box D$ Areas of Significance: Architecture, Commerce Period(s) of Significance: 1908-1962 Level of Significance: **⊠**National □State □Local ⊠Location Integrity: ⊠Design **⊠**Materials **⊠Workmanship** Very high level of integrity Integrity notes: Individually Eliqible? ⊠Yes □No □Undetermined Within Potential NR District? ⊠Yes $\square$ No □Undetermined Is Property Contributing? ⊠Yes □No □Undetermined Excellent, early example of commercial Priority: building constructed to provide goods and $\boxtimes$ High □Medium Low Explain: (see manual for definitions) services to those residing or working in burgeoning Stockyards area Other Information Is prior documentation available Type: ⊠Yes □No □Unknown □HABS ⊠Survey □ Other for this resource? Tarrant County Tax Records, Tarrant County Historic Resources Survey: Fort Worth, Near North

Side and West Side, Westover Hills (1988), Site #99

### **Questions?**

Documentation details

Contact Survey Coordinator History Programs Division, Texas Historical Commission 512/463-5853 history@thc.state.tx.us version 3/2013



1	
ı	
Н	
X	
Δ	
ς	
Н	
ıs	
T(	
JE	
1	
$^{\circ}$	
Δ	
CI	
ገ	
M	
I٨	
Ш	
ς	
S	
Ю	
М	

HISTORIC	RESOURC	ES SURVEY	FORM

		THE RESOURCES SERVET TORM	
PROJECT# 3	35T	Local ID	00892882
County	TARRANT	City	FORT WORTH
Address 2	222 W. Exchange Street		

SECTION 1											
Basic Inventory											
Current Name											
Historic Name	Ashby & Dill G	Frocery/Alps Hotel									
Owner Information:											
	Iding Joint Ventu		Stat								
Address 222 W. E	Exchange Avenu	ıe	City	Fort Worth							
State Texas			Zip	76164							
Geographic Locati		32.788949		Longitude:	<u>-97.35143</u>	37					
Legal Description (L	_ot/Block) <u>Lot</u>	38 thru 40/Block 19									
Addition/Subdivision	n Exchange S	ubdivision			Year	35T					
Property Type: ⊠I	Building □Stru	cture □Object □Site	□ Di:	strict							
Current Designation	ons:										
⊠NR District (Is pr	roperty contribut	ing? ⊠Yes □No)									
□NHL □NR [	□RTHL □OT	HM □HTC □SAL		ocal □Other35	Γ						
Architect: 35T			Buile	der: 35T							
Construction Date	: 1910	⊠Actual □Estimat	ted S	Source: Tarrant Co	ounty Historic R	esources Survey: Fort					
Worth, Near North S	Side and West S	ide, Westover Hills (1988)	)								
Function											
Current Use:	Agriculture	⊠Commerce/trade	□De	fense	□Domestic	□ Educational					
□Government □	∃Healthcare	□ Industry/Processing	□Re	creation/Culture	□Religious	□Social					
□Vacant □	☐Other: 35T				_						
Historic Use:	Agriculture	⊠Commerce/trade	□De	fense	□Domestic	□ Educational					
□Government □	∃Healthcare	☐ Industry/Processing	□Re	creation/Culture	Religious	□Social					
	Other: 35T										
Image Information											
Recorded by: KIP	WRIGHT			Date Recorded: A	AUGUST 2015						
Photo Data: ID#	35T	To: 35T		Primary Image ID	D: 35T						



#### **TEXAS HISTORICAL COMMISSION** HISTORIC RESOURCES SURVEY FORM PROJECT# Local ID 00892882 35T TARRANT County City FORT WORTH 222 W. Exchange Street Address **SECTION 2 Architectural Description** General Architectural Description: 2-story 6-bay ochre-brick building features cast-stone cornices and window casings. Inset corner entrance with cast-iron Doric column, cast-iron step, and mosaic-tile floor. Intact three-part commercial storefront. High level of architectural integrity. ☐ Additions, modifications, specify dates: Restored in 1983 ☐ Relocated, specify date, former location 35T and information of interest: Stylistic Influence(s) □Log traditional ☐Gothic Revival ☐ Pueblo Revival □ Shinale □International ☐Greek Revival ☐ Romanesque Revival ☐ Spanish Colonial ☐ Post-war Modern □Tudor Revival □Italianate ☐ Folk Victorian □ Neo-Classical □Prairie □Ranch $\square \mathsf{Craftsman}$ ☐ Second Empire ☐ Colonial Revival ☐Beaux Arts □Eastlake ☐ Renaissance Revival ☐Mission ☐ Art Deco ☐ No Style □Queen Anne ☐ Exotic Revival □Monterey □Moderne □Other **Structural Details** Roof Form □Gable □Hipped □Gambrel □Shed □Mansard □ Pyramidal Other: 35T **Roof Materials** □Wood shingles □Tile □ Composition Shingles □Metal □Other: 35T Wall Materials ⊠Brick □Stucco □Stone ☐Wood shingles Log □Terra Cotta □ Concrete ☐ Siding: Other 35T ☐Metal: □ Glass □Asbestos □Vinyl □Other: 35T **Windows** $\boxtimes$ Fixed ☐ Metal Sash □ Casement □ Decorative Screenwork □ Sliding Other: 35T **Doors (Primary Entrance)** ☐With sidelights ☐Single door □ Double door ⊠With transom □Other: 35T Plan □L-plan □T-plan ☐ Modified L-plan $\square$ 2-room ☐ Center Passage □ Open □Bungalow □Shotgun □Irregular ☐ Four Square ⊠ Rectangular □Other35T # of Stories: Basement: □None □ Partial □Full Chimneys Specify # 0 □Interior □ Exterior □Brick □Stone □Stucco ☐ Corbelled Caps □Other: 35T PORCHES/CANOPIES Form: ☐ Shed Roof ☐ Hipped Roof ☐ Gable Roof ⊠Inset □Other: 35T Support: □Wood posts (plain) □Wood posts (turned) ☐ Fabricated metal ☐ Masonry pier ⊠Box columns □Classical columns ☐ Tapered box supports ☐ Suspension cables Suspension rods □ Spindlework □ Jigsawn trim □Other: 35T Other35T Materials: ⊠Metal $\boxtimes \mathsf{Wood}$ □Fabric Ancillary Buildings (specify # and type) Garage 35T Barn 35T Other: 35T Shed 35T Landscape/Site Features ⊠ Sidewalks □Drives □Well/cistern □Gardens □Other: 35T □ Terracing □Stone $\square$ Wood □ Concrete □Brick □Other materials: 35T

#### TEXAS HISTORICAL COMMISSION HISTORIC RESOURCES SURVEY FORM Local ID PROJECT# 00892882 TARRANT FORT WORTH County City 222 W. Exchange Street Address **SECTION 3 Historical Information Associated Historical Context:** □Agriculture □Arts **⊠**Commerce ☐ Immigration/Settlement □ Communication □ Education □ Exploration □Health □Law/Government □Military □ Natural Resources ☐ Planning/Development ☐ Religion/Spirituality ☐ Social/Cultural □Transportation □Other: 35T ☐ Science/Technology Applicable National Register (NR) Criteria: $\boxtimes \mathsf{A}$ Associated with events that have made a significant contribution to the broad pattern of our history $\Box B$ Associated with the lives of persons significant in our past Embodies the distinctive characteristics of a type, period or method of construction or represents the work of a $\boxtimes C$ master, or possesses high artistic value, or represents a significant and distinguishable entity whose components lack individual distinctions Has yielded, or is likely to yield, information important in prehistory of history $\Box D$ Areas of Significance: Architecture, Commerce Period(s) of Significance: 1910-1962 Level of Significance: □State □Local Integrity: ⊠Location ⊠Design **⊠Workmanship** Setting Very high level of architectural integrity Integrity notes: Individually Eligible? ⊠Yes □No □Undetermined Within Potential NR District? ⊠Yes □No □Undetermined Is Property Contributing? ⊠Yes $\square$ No □Undetermined Excellent, early example of commercial building constructed to provide goods and **Priority:** ⊠High □Medium □Low Explain: services to those residing or working in (see manual for definitions) burgeoning Stockyards area Other Information Is prior documentation available ⊠Yes □No □Unknown Type: □HABS ⊠Survey □ Other for this resource? Tarrant County Tax Records, Tarrant County Historic Resources Survey: Fort Worth, Near North Documentation details

Side and West Side, Westover Hills (1988), Site #98

### **Ouestions?**

Contact Survey Coordinator History Programs Division, Texas Historical Commission 512/463-5853 history@thc.state.tx.us

version 3/2013



Т
F
X
Δ
ς
IIS
Н
(0
I.
Н
C
Δ
u
N
O
W
Л
Ν
Л
8
ĸ
ч
C
N
۱

HISTORIC	RESOURCES	SURVEY	FORM

IIISTORIC RESOURCES SURVEY TORM							
PROJECT #	_ 35T	Local ID	00892718				
County	TARRANT	City	FORT WORTH				
Address	300 W. Exchange Street						
Address	300 W. Exchange Street						

SECTION 1								
Basic Inventory								
Current Name Pearl's Dance Hall & Saloon								
Historic Name Stockyards Branch-Fort Worth Post Of	ffice							
Owner Information:								
Name Keith A Kidwell	Status 35T							
Address PO Box 4491	City Fort Worth							
State Texas	Zip 76164							
Geographic Location: Latitude: 32.788961	Longitude:97.351833							
Legal Description (Lot/Block) Lot 23A & 24/Block 18								
Addition/Subdivision Exchange Subdivision	Year 35T							
Property Type: ⊠Building □Structure □Object □Site	e District							
Current Designations:								
⊠NR District (Is property contributing?  ⊠Yes □No)								
□NHL □NR □RTHL □OTHM □HTC □SAL								
Architect: 35T Builder: 35T								
Construction Date: 1909 □ Actual □ Estimated Source: Tarrant County Historic Resources Survey: Fort								
Worth, Near North Side and West Side, Westover Hills (1988)								
Function								
Current Use: ☐ Agriculture ☐ Commerce/trade	□ Defense □ Domestic □ Educational							
☐Government ☐Healthcare ☐Industry/Processing	□Recreation/Culture □Religious □Social							
□Vacant □Other: 35T								
Historic Use: □Agriculture ⊠Commerce/trade	□ Defense □ Domestic □ Educational							
	ng □Recreation/Culture □Religious □Social							
□Vacant □Other: 35T								
Image Information								
Recorded by: KIP WRIGHT	Date Recorded: AUGUST 2015							
Photo Data: ID# 35T To: 35T Primary Image ID: 35T								



#### TEXAS HISTORICAL COMMISSION HISTORIC RESOURCES SURVEY FORM PROJECT# 35T Local ID 00892718 County TARRANT City FORT WORTH Address 300 W. Exchange Street **SECTION 2 Architectural Description** General Architectural Description: 2-story, 3-bay brick building has elaborate brickwork with pilasters, dentils, segmental arch windows, and corbelled cornices. Intact three-part commercial storefront, Center entrance has mosaic-tile stoop flanked by cast-iron pilasters. High level of architectural integrity. ⊠ Additions, modifications, specify dates: Sensitively renovated in 1981 □ Relocated, specify date, former location 35T and information of interest: Stylistic Influence(s) □Log traditional □ Shingle ☐Gothic Revival ☐ Pueblo Revival □International ☐ Spanish Colonial ☐ Greek Revival □ Romanesque Revival □Tudor Revival ☐ Post-war Modern □Italianate ☐ Folk Victorian ☐ Neo-Classical □Prairie □Ranch ☐ Second Empire □ Colonial Revival ☐Beaux Arts □ Craftsman ☐ Renaissance Revival ☐Mission ☐ Art Deco □Eastlake ☐ No Style □Other □ Queen Anne ☐ Exotic Revival □ Monterey □Moderne **Structural Details Roof Form** □Gable □Hipped □Gambrel □ Pyramidal □Shed □Mansard Other: 35T **Roof Materials** ☐Wood shingles □Tile □ Composition Shingles □Metal □Other: 35T **Wall Materials** ⊠Brick □ Stucco □Stone ☐Wood shingles □Log ☐Terra Cotta □ Concrete ☐Metal: ☐ Siding: Other 35T □Glass □Vinyl □Asbestos □Other: 35T **Windows** ⊠Fixed ☐Wood Sash ⊠Metal Sash □ Casement □Slidina ☐ Decorative Screenwork Other: 35T **Doors (Primary Entrance)** □ Double door Single door ☐With transom □With sidelights □Other: 35T Plan □L-plan □T-plan ☐ Modified L-plan ☐ Center Passage □Bungalow □ Shotgun □2-room □ Open ☐ Four Square □Irregular ⊠Rectangular □Other35T # of Stories: 2 Basement: □None □Partial □Full Chimnevs Specify # 0 □Interior □ Exterior □Brick ☐ Corbelled Caps □Other: 35T □Stone ☐ Stucco **PORCHES/CANOPIES** Form: ☐Shed Roof ☐ Hipped Roof ☐Gable Roof □Inset □Other: 35T ⊠Wood posts (plain) □Wood posts (turned) ☐ Masonry pier ☐ Fabricated metal Support: ☐Box columns ☐Classical columns ☐ Tapered box supports ☐ Suspension cables □ Spindlework □ Jigsawn trim ☐Other: 35T ☐Other35T Materials: ⊠Metal $\boxtimes Wood$ □Fabric Ancillary Buildings (specify # and type) Shed 35T Other: 35T Garage 35T Barn 35T Landscape/Site Features

⊠Sidewalks

Landscape Notes:

□ Stone

□Terracing

 $\square$ Wood

□Drives

□ Concrete

□Well/cistern

Brick

□Gardens

□ Other materials: 35T

□Other: 35T

#### **TEXAS HISTORICAL COMMISSION** HISTORIC RESOURCES SURVEY FORM Local ID PROJECT# 00892718 County TARRANT FORT WORTH City 300 W. Exchange Street Address **SECTION 3 Historical Information Associated Historical Context:** □Agriculture □Arts **⊠**Commerce ☐ Immigration/Settlement □ Communication □ Education □ Exploration □Health □Law/Government □Military □ Natural Resources ☐ Planning/Development ☐ Religion/Spirituality ☐ Social/Cultural □Transportation □Other: 35T ☐ Science/Technology Applicable National Register (NR) Criteria: $\boxtimes \mathsf{A}$ Associated with events that have made a significant contribution to the broad pattern of our history $\Box B$ Associated with the lives of persons significant in our past Embodies the distinctive characteristics of a type, period or method of construction or represents the work of a $\boxtimes C$ master, or possesses high artistic value, or represents a significant and distinguishable entity whose components lack individual distinctions Has yielded, or is likely to yield, information important in prehistory of history $\Box D$ Areas of Significance: Architecture, Commerce Period(s) of Significance: 1909-1962 Level of Significance: □State □Local Integrity: ⊠Location **⊠Workmanship** □ Setting **⊠** Association Very high level of integrity Integrity notes: Individually Eligible? ⊠Yes □No □Undetermined Within Potential NR District? ⊠Yes □No □Undetermined Is Property Contributing? ⊠Yes $\square$ No □Undetermined Excellent, early example of commercial building constructed to provide goods and **Priority:** ⊠High □Medium □Low Explain: services to those residing or working in (see manual for definitions) burgeoning Stockyards area Other Information Is prior documentation available ⊠Yes $\square$ No □Unknown Type: □HABS □ Other ⊠Survey for this resource? Tarrant County Historic Resources Survey: Fort Worth, Near North Side and West Side,

### **Questions?**

Documentation details

Contact Survey Coordinator History Programs Division, Texas Historical Commission 512/463-5853

Westover Hills (1988), Site #100



history@thc.state.tx.us version 3/2013

			TEXAS HISTOR	RICAL CON	/MIS	SSION		
			HISTORIC RESOU					
PROJECT#	35T			ROLD DO		Loca	IID 0089265	3
County	TARRAN		City			City FORT WOR		
Address 301 W. Exchange Street								
SECTION 1								
Basic Inven	tory							
Current Nam	•	Giddy Up Gla	mour Boutique					
Historic Nam	ne	35T						
Owner Inforr	nation:							
Name k	Ceith A K	idwell		Status	S			
	O Box 4	491		City		Fort Worth		
	exas			Zip		76164		
Geographic			32.788794			_ Longitude:	-97.3518	28
Legal Descri			t 11 & 12/Block 18					
Addition/Sub		Exchange S					Year	35T
Property Ty			ucture □Object □Site	□Distr	rict			
Current Des	_							
		perty contribu	•					
		RTHL 0	THM □HTC □SAL	□Loc		□Other351		
Architect: 3				Builde				
Construction	n Date:	1945	⊠Actual □Estima	ted So	urc	e: Tarrant Co	unty Tax Reco	ords
Function								
Current Use		Agriculture	⊠Commerce/trade	□Defe			□Domestic	□Educational
□Governme	ent 🗆	Healthcare	□Industry/Processing	□Recr	eat	tion/Culture	□Religious	□Social
□Vacant		Other: 35T						
<b>Historic Use</b>	9: □	Agriculture	□ Commerce/trade	□Defe	nse	Э	□Domestic	□Educational
□Governme	ent 🗆	Healthcare	☐ Industry/Processing	□Recr	eat	tion/Culture	□Religious	□Social
□Vacant		Other: 35T						
Image Infor	mation							
Recorded by	: KIP\	WRIGHT			Date	e Recorded: A	AUGUST 2015	
Photo Data:	ID# 3	35T	To: 35T	F	Prim	nary Image ID	: 35T	
		GROY UP	TORNIY AR					

-

#### TEXAS HISTORICAL COMMISSION HISTORIC RESOURCES SURVEY FORM PROJECT# 35T Local ID 00892653 County TARRANT City FORT WORTH Address 301 W. Exchange Street **SECTION 2 Architectural Description** General Architectural Description: 2-story 3-bay polygonal-plan concrete-block building with 1-story side wing and 1-story 3-bay attached garage. Main block has 1-story flat-roof entry porch and a full-height porte-cochere. Roof eaves have exposed rafter ends. Sheet metal siding and wood siding □ Relocated, specify date, former location 35T and information of interest: Stylistic Influence(s) ☐Gothic Revival □Log traditional □Shingle ☐ Pueblo Revival □International ☐Greek Revival ☐Romanesque Revival □Tudor Revival ☐ Spanish Colonial ☐ Post-war Modern □Italianate ☐ Folk Victorian □ Neo-Classical □Prairie □Ranch ☐ Second Empire □ Colonial Revival ☐Beaux Arts □ Craftsman □Commercial Style □Eastlake ☐ Renaissance Revival ☐Mission ☐ Art Deco ⊠No Style □Other ☐Queen Anne ☐ Exotic Revival □Monterey □Moderne **Structural Details Roof Form** □Gable □Hipped □Gambrel □Shed ☐Flat w/ parapet □Pyramidal □Mansard Other: Flat **Roof Materials** ☐Wood shingles ☐ Composition Shingles □Tile □Metal ☐ Other: 35T **Wall Materials** □Brick □Stucco □Stone ☐Wood shingles □Log □Terra Cotta **⊠** Concrete ⊠Metal: ☐ Siding: Other 35T □Glass □Asbestos □Vinyl □Other: 35T Windows □Fixed ⊠Wood Sash ☐ Metal Sash □ Casement □ Sliding ☐ Decorative Screenwork Other: 35T **Doors (Primary Entrance)** ⊠Single door ☐ Double door □With sidelights □Other: 35T ☐With transom Plan □L-plan □T-plan ☐ Modified L-plan □2-room □ Open ☐ Center Passage □Bungalow ☐ Shotgun ⊠Irregular ☐ Four Square Rectangular □Other35T # of Stories: Basement: □None □ Partial □Full Chimneys Specify # 0 □ Exterior □ Interior □Brick ☐ Corbelled Caps □Other: 35T □Stone □Stucco **PORCHES/CANOPIES** Form: ☐Shed Roof ☐ Hipped Roof ☐Gable Roof □Inset □Other: 35T Support: □Wood posts (plain) □Wood posts (turned) ⊠Masonrv pier ⊠Box columns ☐Classical columns ☐ Tapered box supports ☐ Suspension cables ☐ Suspension rods □ Spindlework □ Jigsawn trim □Other: 35T Materials: □Metal $\boxtimes \mathsf{Wood}$ □Fabric □Other35T Ancillary Buildings (specify # and type) Garage Attached, 3-bay Barn 35T Other: 35T Shed 35T

Landscape/Site Features

Landscape Notes: 35T

□Terracing

 $\square$ Wood

□Drives

☐ Concrete

□Well/cistern

□Brick

□Gardens

☐Other materials: 35T

□Other: 35T

⊠ Sidewalks

□Stone

#### **TEXAS HISTORICAL COMMISSION** HISTORIC RESOURCES SURVEY FORM Local ID PROJECT# 00892653 County TARRANT FORT WORTH City 301 W. Exchange Street Address **SECTION 3 Historical Information Associated Historical Context:** □Agriculture □Arts **⊠** Commerce ☐ Immigration/Settlement □ Communication □ Education □ Exploration □Health □ Natural Resources □Law/Government □Military ☐ Planning/Development ☐ Religion/Spirituality ☐ Social/Cultural □Transportation □Other: 35T ☐ Science/Technology Applicable National Register (NR) Criteria: $\Box A$ Associated with events that have made a significant contribution to the broad pattern of our history $\Box B$ Associated with the lives of persons significant in our past Embodies the distinctive characteristics of a type, period or method of construction or represents the work of a $\boxtimes C$ master, or possesses high artistic value, or represents a significant and distinguishable entity whose components lack individual distinctions Has yielded, or is likely to yield, information important in prehistory of history $\Box D$ Areas of Significance: Architecture, Commerce Period(s) of Significance: N/A Level of Significance: □ National □State □Local Integrity: ⊠Location ⊠Design □ Materials **⊠Workmanship** Setting **⊠** Association Integrity notes: Building has low level of integrity Individually Eligible? □Yes $\boxtimes No$ □Undetermined Within Potential NR District? □Yes $\boxtimes No$ □Undetermined Is Property Contributing? □Yes $\boxtimes No$ □Undetermined **Priority:** □High □Medium ⊠Low Explain: Building has been heavily altered (see manual for definitions) Other Information Is prior documentation available □Yes $\boxtimes No$ □Unknown Type: □HABS □Survey □Other for this resource? Documentation details 35T

### **Questions?**

Contact Survey Coordinator History Programs Division, Texas Historical Commission 512/463-5853

history@thc.state.tx.us

version 3/2013



TEXAS HISTORICAL COMMISSION							
HISTORIC RESOURCES SURVEY FORM							
PROJECT#	35T	Local ID	00892785				
County	TARRANT	City	FORT WORTH				
Address	307 W. Exchange Street						

SECTION 1								
Basic Inventory								
Current Name The International Church of the Beloved								
Historic Name								
Owner Information:								
Name Baptist Cl	hurch of the Op	en Door	Stati	us				
Address 307 W. E.	xchange Avenu	ıe	City		Fort Worth			
State Texas			Zip		76164			
Geographic Location	n: Latitude:	32.788794			Longitude:	-97.35251	13	
Legal Description (Lo	ot/Block) Lot	s 53 thru 64, Block 18						
Addition/Subdivision	Exchange S	ubdivision				Year	35T	
Property Type: ⊠B	Building   Stru	cture □Object □Site	□Dis	strict				
<b>Current Designation</b>	ns:							
☐NR District (Is pro	perty contribut	ing? □Yes □No)						
, .								
Architect: 35T	Architect: 35T Builder: 35T							
Construction Date: 35T								
Worth, Near North Side and West Side, Westover Hills (1988)								
Function								
Current Use: ☐ Agriculture ☐ Commerce/trade		□ Defense □ Domestic □ Education			□Educational			
□Government □	nment □Healthcare □Industry/Processing		□Red	creation	on/Culture	⊠Religious	□Social	
□Vacant □Other: 35T								
Historic Use: □ Agriculture □ Commerce/trade			□Def	fense		□Domestic	□Educational	
□Government □	Healthcare	☐ Industry/Processing	☐Recreation/Culture		⊠Religious	□Social		
□Vacant □Other: 35T								
Image Information								
Recorded by: KIP	WRIGHT			Date Recorded: AUGUST 2015				
Photo Data: ID# 35T To: 35T				Primary Image ID: 35T				



#### TEXAS HISTORICAL COMMISSION HISTORIC RESOURCES SURVEY FORM PROJECT# 35T Local ID 00892785 County TARRANT City FORT WORTH Address 307 W. Exchange Street **SECTION 2 Architectural Description** General Architectural Description: Original building consists of twin front-gabled 1-story wings connected with center hypen. East wing is constructed of terra-cotta block. West wing has asbestos-shingle and metal siding; brick-enclosed, gabled entry. In rear is a sprawling complex of attached buildings. Hyphen and east wing have stained-glass windows. ☐ Additions, modifications, specify dates: □ Relocated, specify date, former location 35T and information of interest: Stylistic Influence(s) □Log traditional □ Shinale ☐Gothic Revival ☐ Pueblo Revival □International ☐Greek Revival ☐Romanesque Revival ☐Tudor Revival ☐ Spanish Colonial ☐ Post-war Modern □Italianate ☐ Folk Victorian □ Neo-Classical □Prairie □Ranch ☐ Second Empire □ Colonial Revival ☐Beaux Arts □ Craftsman □ Commercial Style □Eastlake ☐ Renaissance Revival ☐Mission ☐ Art Deco □ Queen Anne ☐ Exotic Revival □Monterey □Moderne □ Other **Structural Details Roof Form** ⊠Gable □Hipped □Gambrel □Shed ☐ Flat w/ parapet □Pyramidal □Mansard Other: 35T **Roof Materials** ☐Wood shingles □Tile □Metal □Other: 35T **Wall Materials** ⊠Brick □ Concrete □Stucco □Stone ☐Wood shingles Log ⊠Metal: □Wood Siding ☐ Siding: Other 35T □Glass □Vinyl □Other: 35T Windows ⊠Fixed ☐ Double Hung ☐ Metal Sash □ Casement □Slidina □ Decorative Screenwork Other: 35T **Doors (Primary Entrance)** ⊠ Double door ⊠Single door □With transom □With sidelights □Other: 35T Plan □L-plan □T-plan ☐ Modified L-plan □2-room □ Open ☐ Center Passage □Bungalow □ Shotgun ☐ Four Square ⊠Irregular □Rectangular □Other35T # of Stories: Basement: □None □Partial □Full Chimneys Specify # 0 □ Interior □ Exterior □Brick ☐ Corbelled Caps □Other: 35T □Stone □ Stucco PORCHES/CANOPIES Form: ☐Shed Roof ☐Flat Roof ☐ Hipped Roof ☐Gable Roof **⊠Other:** NONE □Inset Support: □Wood posts (turned) ☐ Fabricated metal □Wood posts (plain) ☐ Masonry pier ☐Box columns ☐ Classical columns ☐ Tapered box supports ☐ Suspension cables ☐Suspension rods ☐ Spindlework □Jigsawn trim □Other: 35T Materials: □Metal $\square$ Wood □Fabric □Other35T

Shed 35T

□Gardens

□ Other materials: 35T

□Well/cistern

Brick

Other: 35T

□Other: 35T

Ancillary Buildings (specify # and type)

□Terracing

 $\square$ Wood

Barn 35T

□Drives

□ Concrete

Garage 35T

Sidewalks

□Stone

Landscape/Site Features

TEXAS HISTORICAL COMMISSION									
HISTORIC RESOURCES SURVEY FORM									
PROJECT # 35T	_				al ID 008927	85			
County TARRANT					City FORT WO				
Address 307 W. Exchange St	reet								
SECTION 3									
Historical Information									
Associated Historical Conte	•		rchitecture	□Arts		□ Commerce			
	□Education		xploration	□Health		☐ Immigration/Settlement			
	□Military			atural Resources □Planning/De		⊠Religion/Spirituality			
Ö	□Social/Cultural	⊔Tı	ransportation	□Other: 35	<u>T</u>				
Applicable National Registe	` '								
☐A Associated with events				to the broad	pattern of our	history			
□B Associated with the live		•	•						
Embodies the distinctive									
		e, or repre	esents a significa	ınt and distin	guishable enti	ty whose components			
lack individual distinction									
□D Has yielded, or is likely	•	•	•	ry of history					
_	Architecture, Re	ligion/Spir	rituality						
35T									
Period(s) of Significance:									
Level of Significance:	□National		State	⊠Local					
Integrity:	⊠Location	$\boxtimes$			als	⊠Workmanship			
⊠Setting	⊠Feeling	$\boxtimes$	⊠Association						
Integrity notes:	Building has	moderate	e level of integrity	/					
Individually Eligible?	□Yes	⊠No	□Undetermine	ed					
Within Potential NR District	? ⊠Yes	□No	□Undetermine	ed					
Is Property Contributing?	⊠Yes	□No	□Undetermine	ed					
Priority:									
(see manual for definitions)	□High	□Medium	n ⊠Low E	xplain: Bui	iding has been	n moderately altered.			
Other Information									
Is prior documentation available  ☐Yes ☑No ☐Unknown  Type: ☐HABS ☐Survey ☐Other									
for this resource?				ı ype.	LINADO L	_Survey □Other			

## **Questions?**

Documentation details

Contact Survey Coordinator History Programs Division, Texas Historical Commission 512/463-5853 history@thc.state.tx.us version 3/2013

35T

